IEPA/BOL/99-015

Nonhazardous Solid Waste Management and Landfill Capacity In Illinois

1998 Annual Report

Topics Covered

Waste disposed in landfills, 1996-98


Remaining disposal capacity as of Jan. 1, 1998 & Jan. 1, 1999

Specification pages for 68 landfills, 79 transfer stations & 53 compost sites

Waste handled by transfer stations, 1996-98

Waste composted, 1997-98

Waste generated & recycled, 1998



Nonhazardous Solid Waste Management And Landfill Capacity In Illinois: 1998

Reporting period for waste disposal: Jan. 1 to Dec. 31, 1998 Reporting date for landfill capacity: Jan. 1, 1999

This report has been prepared for the Governor of the State of Illinois and the General Assembly in accordance with Section 4 of the Illinois Solid Waste Management Act.

Illinois Environmental Protection Agency Bureau of Land Division of Land Pollution Control Solid Waste Management Section

> 1021 North Grand Ave. East P.O. Box 19276 Springfield, III. 62794-9276

Printed on recycled paper.

Additional Information

How to Obtain Additional Information

To learn more about municipal solid waste landfills, transfer stations or compost facilities in Illinois, please call 217-785-8604, or write to:

Illinois Environmental Protection Agency Bureau of Land Solid Waste Management Section P.O. Box 19276 Springfield, Ill. 62794-9276

Our Internet address is http://www.epa.state.il.us

When using courier services (UPS, Airborne, etc.), please use the following street address and zip code:

1021 North Grand Ave. East Springfield, Ill. 62702

Acknowledgements

This document is produced by the Illinois Environmental Protection Agency, Thomas V. Skinner, Director, and is published by the Agency's Office of Public Information, Dennis McMurray, manager.

Illinois EPA Bureau of Land personnel contributed their time and expertise to the development of this publication. Especially diligent in checking and rechecking thousands of details and endless minutia was Ellen Gambach, of the Solid Waste Management Section. Robert McGrew, along with Governor's Environmental Corps Intern Rachel Vigar, helped compile recycling data. Assistance with compost permitting and reporting was provided by Gary Cima and Joanie McMillan. Excellent organizational skills and typing was provided by Judy Brubaker, the Section's clerical support.

The Agency also wishes to thank the 18 delegated counties, plus Ambraw Valley Solid Waste Agency, and the City of Chicago who inspect and have first hand knowledge of approximately 50 percent of the landfills, transfer stations and compost sites written about in this report.

Cover photo: Garbage truck dumps one load of the more than 3.1 million cubic yards of waste accepted in 1998 at Mallard Lake Landfill, third largest in the State. Photo by Warren Johnson, Environmental Specialist at DuPage County Solid Waste Division, Wheaton, Illinois.

INCE ITS ESTABLISHMENT IN 1970, THE ILLINOIS EPA has overseen the development and operation of a productive system of modern sanitary landfills. The Agency sees to it that these facilities meet the strictest disposal standards in history, and that they are engineered to be fully protective of human health and the environment, especially where it concerns any possibility of groundwater contamination.

This is the Agency 12th annual report on landfill disposal and available landfill capacity in Illinois. The number of active landfills in Illinois accepting waste in 1998 increased from 56 to 58, and their total capacity soared to an all-time high during that year. Sufficient capacity exists to handle the state's requirements for landfill disposal of nonhazardous solid waste for the next 17 years, ensuring there should be no landfill capacity crisis in Illinois for the foreseeable future.

The State of Illinois, seeking to avoid potential crises, has asked all Illinois counties to adopt well-conceived plans to accommodate their future disposal needs. Additionally, 18 counties, the Ambraw Valley Solid Waste Agency and the city of Chicago have been delegated the authority to inspect landfills, transfer stations and compost sites in their jurisdictions, providing a needed service to the citizens of Illinois. All of these activities are reflected in this publication.

The Agency hopes you will find this information useful and instructive, and welcomes your comments and suggestions as to how it may be improved.



Thomas V. Skinner Director Illinois EPA

The V. Slen

Contents

Acknowledgements	iii
Preface	V
Tables	viii
Executive Summary	xi
Introduction	1
Region One: Northwestern Illinois	R1.1
Region Two: Chicago Metropolitan	R2.1
Region Three: Peoria/Quad Cities	R3.1
Region Four: East Central Illinois	R4.1
Region Five: West Central Illinois	R5.1
Region Six: Metropolitan East St. Louis	R6.1
Region Seven: Southern Illinois	R7.1
Appendix A: Solid Waste Landfills Owners and Operators: Alphabetic by Facility	A1
Appendix B: Solid Waste Landfills Owners and Operators: Alphabetic by County	B1
Appendix C: Solid Waste Landfills Ranked by Wastes Received: 1998	C1
Appendix D: Solid Waste Landfills Ranked by Remaining Capacities; as of Jan. 1, 1999	D1
Appendix E: Solid Waste Transfer Station Owners and Operators: Alphabetic by Facility	E1
Appendix F: Solid Waste Transfer Station Owners and Operators: Alphabetic by County	F1
Appendix G: Solid Waste Transfer Stations Ranked by Wastes Received: 1998	G1
Appendix H: Landscape Waste Compost Facility Owners and Operators: Alphabetic by Facility	H1
Appendix I: Landscape Waste Compost Facility Owners and Operators: Alphabetic by County	11
Appendix J: Landscape Waste Compost Facilities Ranked by Wastes Received: 1998	J1
Appendix K: Contact List for Solid Waste Planning and Recycling: Alphabetic by County	K1
Appendix L: Adoption Dates and Updates for Solid Waste Management Plans:	
Alphabetic by County	L1
Appendix M: Municipal Waste Generation and Recycling: Alphabetic by County	M1

Tables

Illinois Landfills: Wastes Accepted in 1998 Versus 1997	5
Illinois Landfills: Remaining Capacities Jan. 1, 1999 Versus Jan. 1, 1998	6
Wastes Disposed and Landfill Capacity Per Capita; Landfill Life Expectancy	7
Landfill Capacity Is Abundant Despite Dwindling Number of Facilities	8
Potential Capacity Increases Since Jan. 1, 1999: Expansions at Existing Facilities	9
Potential Capacity Increases Since Jan. 1, 1999: New Facilities	10
Transfer Stations: Wastes Handled 1998	
Compost Facilities: Wastes Handled 1998	12
Incinerator: Wastes Handled 1998	13
Municipal Wastes Recycled 1998	13
Municipal Waste Management in Illinois	14
Illinois Environmental Protection Agency Administrative Regions (map)	15
Region One: Landfills and Transfer Stations (map depicting capacity gains or losses)	R1.2
Region One: Landfills: Wastes Accepted 1998; Remaining Capacities Jan. 1, 1999	
Region One: Transfer Stations: Wastes Handled 1998	R1.4
Region One: Compost Facilities: Wastes Accepted 1998	R1.5
Region One: Municipal Wastes Recycled	R1.5
Region Two: Landfills and Transfer Stations (map depicting capacity gains or losses)	R2.2
Region Two: Landfills: Wastes Accepted 1998; Remaining Capacities Jan. 1, 1999	R2.3
Region Two: Compost Facilities: Wastes Accepted 1998	R2.4
Region Two: Cook County Transfer Stations and Incinerator (map)	R2.5
Region Two: Chicago Transfer Stations (map)	
Region Two: Transfer Stations: Wastes Handled 1998	R2.7
Region Two: Municipal Wastes Recycled	R2.8
Region Three: Landfills and Transfer Stations (map depicting capacity gains or losses)	R3.2
Region Three: Landfills: Wastes Accepted 1998; Remaining Capacities Jan. 1, 1999	R3.3
Region Three: Transfer Stations: Wastes Handled 1998	R3.4
Region Three: Compost Facilities: Wastes Accepted 1998	R3.5
Region Three: Municipal Wastes Recycled	R3.5
Region Four: Landfills and Transfer Stations (map depicting capacity gains or losses)	R4.2
Region Four: Landfills: Wastes Accepted 1998; Remaining Capacities Jan. 1, 1999	R4.3
Region Four: Transfer Stations: Wastes Handled 1998	R4.4
Region Four: Compost Facilities: Wastes Accepted 1998	R4.4
Region Four: Municipal Wastes Recycled	R4.5
Region Five: Landfills and Transfer Stations (map depicting capacity gains or losses)	R5.2
Region Five: Landfills: Wastes Accepted 1998; Remaining Capacities Jan. 1, 1999	R5.3
Region Five: Transfer Stations: Wastes Handled 1998	R5.4
Region Five: Compost Facilities: Wastes Accepted 1998	R5.4
Region Five: Municipal Wastes Recycled	R5.5

Tables

Region Six: Landfills and Transfer Stations (map depicting capacity gains or losses)	R6.2
Region Six: Landfills: Wastes Accepted 1998; Remaining Capacities Jan. 1, 1999	R6.3
Region Six: Transfer Stations: Wastes Handled 1998	R6.4
Region Six: Compost Facilities: Wastes Accepted 1998	R6.5
Region Six: Municipal Wastes Recycled	R6.5
Region Seven: Landfills and Transfer Stations (map depicting capacity gains or losses)	R7.2
Region Seven: Landfills: Wastes Accepted 1998; Remaining Capacities Jan. 1, 1999	R7.3
Region Seven: Transfer Stations: Wastes Handled 1998	R7.4
Region Seven: Compost Facilities: Wastes Accepted 1998	R7.4
Region Seven: Municipal Wastes Recycled	R7.5

Executive Summary

HIS IS THE ILLINOIS EPA'S 12TH ANNUAL REPORT describing the management of nonhazardous municipal solid waste by the state's solid waste landfills and transfer stations. The report is divided into sections representing Illinois EPA administrative regions.

Each regional section includes newly designed specification pages describing the chief physical characteristics of each landfill; its location and hours of operation; tipping fee; quantities of wastes received (in gate cubic yards, tons, and tons per day) for the last three years; the landfill's certified remaining capacity (in gate cubic yards and tons) for the last two reporting dates; solid waste management fees paid in 1998; which Agency regional field office or delegated local authority inspects the facility; and the name, address and phone number of the landfill's owner and operator.

Similar but scaled down specification pages are included for each transfer station. In all, this report includes details of 68 landfills, 79 transfer stations and 53 compost facilities.

Illinois municipal solid waste landfills are required to report to the Illinois EPA the quantities of solid waste they receive each year, and to calculate and report the amount of remaining capacity existing on the first day of the following year.

During 1998, 58 landfills reported receiving 44.8 million gate cubic yards of waste. This volume was 4.4 million gate cubic yards more than the total received during 1997, or a 10 percent increase.

As of Jan. 1, 1999, 56 landfills reported having a combined remaining capacity of 749.3 million gate cubic yards, or 126.3 million gate cubic yards more than on Jan. 1, 1998, an increase of 20 percent.

Dividing wastes disposed during 1998 by capacity remaining on Jan. 1, 1999, indicates a landfill life expectancy in Illinois of 17 years, at 1998 disposal rates, barring capacity adjustments.

Nonhazardous Solid Waste Management And Landfill Capacity

1998



Illinoisans generated waste at a rate of 6.6 pounds per person per day in 1998

UNICIPAL SOLID WASTE IS THE TERM USED TO DESCRIBE THE garbage that's discarded by America's households, stores, offices, factories, restaurants, schools and other institutions. "Discarded" most often means disposed of in Agency-permitted landfills. Increasing amounts are handled through other means of solid waste management: recycling, composting and incineration.

In 1998, Illinois landfills accepted nearly 13.5 million *net* tons of solid waste. The U.S. EPA's *Characterization of Municipal Solid Waste Management: 1997 Update* says that nationwide 55 percent of solid waste was landfilled, 27 percent was recycled or composted and 17 percent was incinerated. National figures for 1998 are not yet published.

Most Illinois waste was discarded in landfills within our borders. Wastes entering and leaving the state are not believed to affect this equation. Of all solid wastes landfilled in Illinois in 1998, 12 percent, or about 5.0 million tons, came from out of state. We know this because Illinois landfills must report these quantities to the Illinois EPA. However, waste haulers need not report how much Illinois waste they transport to landfills in other states.

Some is recycled and composted

County recycling coordinators in Illinois claim more than a quarter of all wastes were recycled in 1998, meaning this portion was not landfilled. Recycling coordinators place total generated wastes at about 13.6 million tons. But this total does not take recycling into account. It appears that perhaps the municipal waste generation rate is higher than reported; the amount imported is greater than exported; or the reported recycling rate is too high.

Very little is incinerated

However, in Illinois, 1998 figures show only one percent of solid waste was incinerated, compared to the amount landfilled. Robbins Resource Recovery Facility received 461,960 tons of waste in suburban Chicago in 1998, a 14 percent increase from 1997. This site was permitted to operate on June 2, 1997.

PPONENTS OF LANDFILLING WORRY THAT FACILITIES WILL eventually leak, contaminating drinking supplies. Those who design, own or operate landfills claim they are safe because they must meet the most stringent construction and operating standards in history.

Early this decade, the U.S. EPA developed regulations that sought to make landfills as leakproof as current technology can provide. The regulations also pressed owners to demonstrate their financial ability to safely operate a landfill over its typical 20-year lifetime, and to assure the landfill will be properly maintained for at least 30 years following its closure.

In addition to stricter standards, modern landfills come under the scrutiny of federal, state and local authorities, the media and many environmental groups. If problems occur, they are likely to attract much public attention.

A modern sanitary landfill can be likened to an enormous bathtub into which garbage is placed, and from which contaminants cannot escape to pollute air or water.

Safe containment of garbage and its byproducts begins with the landfill liner, which can consist of impermeable plastic or compacted clay, or both.

The liner system must ensure that groundwater in the uppermost aquifer within a specified distance of the landfill will meet U.S. drinking water standards for 24 organic and inorganic constituents.

Monitoring groundwater contamination...

Placed in a bed of gravel atop the liner is a network of pipes that collect garbage liquids known as leachate, which is pumped out of the landfill for treatment and disposal. Leachate occurs from rainwater and snow melt seeping through the garbage, and from compaction and decomposition of solid wastes. Leak detectors may be placed beneath the liner warn of any failure of the leachate collection system, enabling prompt repairs to seal leaks.

Groundwater monitoring wells installed around the landfill's perimeter assure the leachate collection system is doing its job. The location and number of wells must be sufficient to determine the background quality of the groundwater.

"Subtitle D Rules" Caused Drop in Number of Landfills

Federal authority to regulate disposal of municipal solid waste is based on provisions in Subtitle D of the Resource Conservation and Recovery Act (RCRA). The federal Clean Air and Clean Water Acts also affect disposal of these wastes.

Illinois enacted strict solid waste landfill regulations: Parts 810 through 815 of Title 35 of the Illinois Administrative Code.

In October 1991, the U.S. EPA developed new landfill rules that became mandatory for all state landfill regulatory and permitting programs. These are sometimes known as Subtitle D rules.

Landfills that were operating when the Subtitle D rules were implemented were forced to choose between complying with stricter regulations or closing in the prescribed manner.

Whether it was the effect of tougher Subtitle D rules, the result of other business considerations, or a combination, one thing is clear: between 1992 and 1994, the number of active landfills in Illinois fell from 106 to 59 — a drop of 44 percent, as illustrated on page 8.

This trend has continued today as only 58 landfills were actively accepting waste in 1998. Only 56 reported capacity; six of these are inaccessible to haulers, and are known as "inactive" facilities.

In Number of Landfills, Illinois Is Just Average

The United States contains 2,893 landfills, according to a 1995 study conducted by the Environmental Industry Association, and two percent of these landfills are in Illinois. Dividing 2,893 by 50 finds the average number of landfills in each state to be between 57 and 58. That certainly makes Illinois average, as the state had 58 active landfills in 1995, 57 in 1996, 56 in 1997, and 58 in 1998.

Twice a year samples are collected and analyzed for 62 indicator pollutants; these samples are compared with previously determined background concentrations. Testing must continue throughout the active life of the landfill and its post-closure care period; this testing cycle can total 50 years or more.

... and garbage gas

Provisions of the Resource Conservation and Recovery Act (RCRA) and the Clean Air Act require landfill operators to monitor for methane gas atop the landfill and around its perimeter. Large quantities of methane are produced when organic materials in garbage decompose. Venting systems are required to keep this explosive garbage gas from diffusing underground or from escaping through openings in the landfill's surface.

Sometimes the methane is burned or flared at the landfill, but increasingly it is being collected to fuel generators creating electricity for on-site use or to be sold to local utilities. (Some landfills have been known to produce enough electricity to light 5,000 homes for a year.) Of the 68 operating and/or closed landfills detailed in this report, 31 are planning, building or currently operating gas-to-energy systems.

Landfills are developed cell by cell

Landfills are divided into sections called cells, which are developed as needed, filled systematically (so much so that specific loads can be located weeks or months later), and covered with earth or other materials to prevent the spread of odors and vermin.

Trucks arriving at a landfill are inspected for prohibited nonhazardous wastes (Illinois bans landfilling of liquids, motor oil, whole tires and landscape wastes), and for hazardous wastes. Loads are weighed and details about them are recorded. They are then taken to the currently exposed portion of the active cell, which is known as the working face.

Trucks empty their loads at the working face, where specially modified bulldozers spread and compact the waste, crushing it to eliminate air pockets and squeezing it into the smallest space possible.

ANDFILL OPERATORS EARN REVENUES BY CHARGING HAULERS for each ton or cubic yard of waste brought to the landfill. Landfills may have a single tipping fee, or several, depending upon the type of waste and how much it can be compacted.

The more waste that can fit in a cell, the more money the landfill can earn. Airy wastes can often be compacted to less than half their transport size; wastes of greater density may be compacted by only a third; and some wastes, broken concrete for example, cannot be compacted at all.

In 1998, 58 Illinois landfills accepted more than 44.8 million cubic yards of solid wastes valued at approximately \$500 million. A ranking of these facilities (Appendix C) finds the top 5 landfills received 41 percent of wastes. This unequal distribution of wastes creates a large difference between an average landfill, which would have accepted more than 772,000 cubic yards (about 234,000 tons) of wastes, and a median (middle) landfill, which would have received some 381,000 cubic yards (about 115,000 tons).

About \$1 million per acre

Developing a landfill requires enormous investments in land and equipment totaling millions of dollars, plus engineering expenses, fees to state and local governments, taxes, normal operating costs and further millions set aside for post-closure care. One industry rule of thumb says it takes about \$1 million an acre to design, build, permit, operate, and conduct post-closure care at a landfill today.

Some of these expenditures become important sources of revenue supporting various solid waste and recycling programs. State law allows local governments to charge landfills a solid waste management fee of \$1.27 per ton on wastes landfilled within their borders. Because these fees can be spent only on environmentally related activities, some counties have built large surpluses, which can buffer the effect of future landfill closings.

Landfill Tipping Fees

Landfill tipping fees multiplied by quantities of waste received provide a rough measure of income of Illinois landfills in 1998.

Total receipts for the active landfills reporting tipping fees exceeded \$500 million, or an average of \$8.6 million per facility. This total is an approximation and is for landfilling only; it does not include income from other waste handling operations or services nor does it include expenses.

The average tipping fee of 32 landfills charging by weight was \$27.63 per ton. (Peoria Disposal Co., which charges \$100 a ton for disposal of hazardous waste, was excluded determining in this average.)

The average tipping fee of 19 landfills charging by volume was \$11.17 per cubic yard.

Illinois Landfills: Wastes Accepted in 1998 Versus 1997						
Region	Landfills Accepting Wastes 1998 ¹	<u>Wastes Acc</u>	epted, Cu. Yds. 1997 ³	<u>Yearly</u> Cu. Yds.	Change Percent	1998 Wastes Share of State Total
One: Northwestern Illinois	9	4,660,080	3,096,371	+1,563,709	+50.5	10.4
Two: Chicago Metropolitan	16	16,008,471	13,349,763	+2,658,708	+19.9	35.7
Three: Peoria/Quad Cities	11	4,766,559	5,388,428	-621,869	-11.5	10.6
Four: East Central Illinois	9	9,310,857	8,673,130	+637,727	+7.4	20.8
Five: West Central Illinois	4	1,929,973	2,028,147	-98,174	-4.8	4.3
Six: Metropolitan East St. Louis	5	6,354,829	6,027,589	+327,240	+5.4	14.2
Seven: Southern Illinois	4	1,762,897	1,830,364	-67,467	-3.7	4.0
Totals	58	44,793,666	40,393,792	+4,399,874	+10.9	100

¹ Includes facilities that accepted municipal waste for less than full year.

² Includes 4,974,835 cubic yards of out-of-state wastes (12% of state total) accepted by 31 Illinois landfills during 1998.

³ Includes 4,324,010 cubic yards of out-of-state wastes (11% of state total) accepted by 30 Illinois landfills during 1997.

Gate Cubic Yards and Tons

Illinois landfills are required to report to the Illinois EPA the quantities of wastes received during each calendar year. They must also calculate how much capacity remains available for future waste disposal.

These figures are submitted to the Agency on forms that call for answers in gate cubic yards, or the volume of waste entering the landfill's gate. Remaining capacities are expressed as *certified* gate cubic yards, meaning that the calculations have been certified as true and accurate by a licensed professional engineer. These numbers will be found in the landfill specification pages in each regional section.

The term in-place cubic yard is used to indicate wastes that have been compressed to a half or a third or a quarter of their original volume, depending on the degree of compaction achieved by the landfill.

Gate cubic yards can be difficult to visualize. To aid reader comprehension, we have divided gate cubic yards by an industry standard of 3.3 to achieve approximate tons.

Demands for capital and increasing technology requirements are among the reasons for the increasing privatization of the waste industry. Of the 68 landfills profiled in this report, 83 percent are privately owned and 97 percent are privately operated.

Section 4 of the Illinois Solid Waste Management Act requires the Agency to "publish a report regarding the projected disposal capacity available for solid waste in sanitary landfills. . . . Such reports shall present the data on an appropriate regional basis. . . [and] shall include an assessment of the life expectancy of each site."

This legislative mandate explains why the main body of this report is organized by seven Illinois EPA administrative regions, and why landfill capacity and life expectancy are emphasized in nearby tables and charts, and in text, tables, map symbology and landfill specification pages in the regional sections.

HE TABLE ON THE PREVIOUS PAGE SHOWS LANDFILLING statewide rose 10.9 percent between 1997 to 1998. Landfills in Region 2 (Chicago Metropolitan) absorbed more than a third of the state's municipal solid wastes, since disposal there grew by more than 2.6 million cubic yards, or nearly 20 percent. Landfilling in Region 1 (Northwestern Illinois) soared 50.5 percent, or by 1.5 million cubic yards. The amount disposed fell in three Regions ranging from four to 12 percent drops.

The table below compares landfills' remaining capacities in "snapshots" taken Jan. 1, 1998, and Jan. 1, 1999. Total capacity jumped nearly 126.3 million cubic yards year to year; 107.9 million cubic yards of that gain is from Northwestern Illinois (Region 1), up 150.5 percent.

This table also shows, at least at a cursory level, how regional ups and downs bear on the total capacity picture. One can see the

Illinois Landfills: Remaining Capacities Jan. 1, 1999 Versus Jan. 1, 1998

	Landfills Reporting Capacity	Reported Ca	pacity, Cu. Yds	<u>Yearly C</u>	hange	Capacity Share of
Region	1-1-99	1-1-99	1-1-98	Cu. Yds.	Percent	State Total
One: Northwestern Illinois	8	179,635,000	71,707,000	+107,928,000	+150.5	24.0
Two: Chicago Metropolitan ¹	16	109,341,000	108,364,000	+977,000	+1	14.6
Three: Peoria/Quad Cities ²	9	183,373,000	174,979,000	+8,394,000	+4.8	24.5
Four: East Central Illinois	9	126,131,000	108,884,000	+17,247,000	+15.8	16.8
Five: West Central Illinois ³	5	72,339,000	70,756,000	+1,583,000	+2.2	9.7
Six: Metropolitan East St. Louis	5	50,376,000	54,978,000	-4,602,000	-8.4	6.7
Seven: Southern Illinois	4	28,162,000	33,426,000	-5,264,000	-15.7	3.8
Totals	56	749,357,000	623,094,000	+126,263,000	+20	100

¹ Includes capacity at three inactive facilities: Beecher Development Co., Mallard Lake, and CDT.

Includes capacity at time inactive facilities: Spoon Ridge and Watts Landfill.

³ Includes capacity at one inactive facility: Sangamon Valley Landfill.

capacity gains in Regions 4 is offset by that capacity lost in Region 7 (Southern Illinois).

Per capita views alter perspectives

Perhaps even more revealing is the table below, which views waste and landfill capacities on a per capita basis. Regions Two and Six have the lowest remaining capacity per capita. The Chicago Metro area (Region Two) is the only area whose remaining capacity per capita is below the State average. This is probably due to the fact that the City of Chicago has 16 transfer stations, Cook County has 22 more and there are 12 more in surrounding counties. Some of these transfer stations undoubtedly shipped waste out of the region or out-of-state into Wisconsin or Indiana.

We must take into account waste transportation across borders of the counties and the adjacent states, such as Missouri in the East St. Louis Metro Region. If Region Six continues as a net importer shown by its 55 percent import rate, it could run short on landfill space in 10 years. Cottonwood Hills RDF, in St. Clair County now under development, will help alleviate this situation. In Region Two, because of the moratorium against landfills in the City of Chicago, other areas of Cook County will have to build new landfills, expand existing landfills or else transfer of waste will occur.

The chart illustrates that there is no capacity crisis in the State of Illinois, nor is one expected in the near future. The chart shows that while the number of active landfills fell sharply when the new more stringent regulations took place in 1994, the average landfill capacity has been growing up to 13.3 million cubic yards, while the waste landfilled has remained in a narrow range for the past 10 years.

Still, it's wise to remember, as with investments, past performance is not an indicator of future results.

Wastes Disposed and Landfill Capacity Per Capita; Landfill Life Expectancy **Estimated** Wastes Disposed, Cu. Yds. Remaining Capacity, Cu. Yds Landfill Life **Population** Years¹ Region 7-1-98 1998 Per Capita Jan. 1, 1999 Per Capita 6.0 One: Northwestern Illinois 776,996 4,660,080 179,635,000 231.2 38.5 Two: Chicago Metropolitan 16.008.471 2.1 109.341.000 14.0 6.8 7.820.991 Three: Peoria/Quad Cities 6.3 241.6 759,110 4,766,559 183,373,000 38.5 Four: East Central Illinois 847,185 9,310,857 11.0 126,131,000 148.9 13.5 Five: West Central Illinois 3.4 129.0 560,890 1,929,973 72,339,000 37.5 Six: Metropolitan East St. Louis 712,317 6,354,829 8.9 50,376,000 70.7 7.9 4.0 Seven: Southern Illinois 439.965 1.762.897 28,162,000 64.0 16.0 11,917,454 3.8 749,357,000 63.0 **Totals** 44,793,666 16.7

¹Remaining capacity divided by wastes disposed. Tells how long a region may be served by local landfills at current disposal rates, barring capacity adjustments, until capacity is depleted.

Capacity increases since Jan. 1, 1999

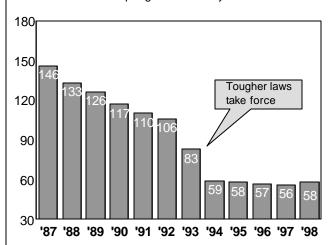
In a year that brought a 20 percent increase in landfill capacity, it is not surprising that 20 of 56 Illinois landfills had more space available on Jan. 1, 1999, than on Jan. 1, 1998. But as we've seen, landfill capacity in Illinois for the most part has grown over the past 10 years, and that growth has come from two sources: expansions of existing facilities and development of new landfills.

Landfill Capacity Is Abundant Despite Dwindling Number of Facilities

At the end of each year, Illinois landfills calculate how much waste they can accept in the future. This volume is known as remaining or available capacity, and is expressed in gate cubic yards, meaning waste received at the landfill's gate, before the waste is compacted. One industry rule of thumb says 10 gate cubic yards of waste can be compressed into 5 compacted cubic yards. Obviously, the greater the compaction, the more waste can be buried.

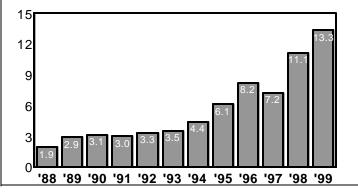
Tight Regulations Force Cutbacks ...

Active landfills accepting waste each year



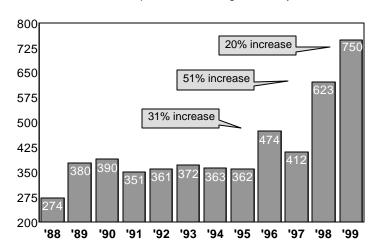
Average Landfill Capacity Grows ...

Millions of gate cubic yards



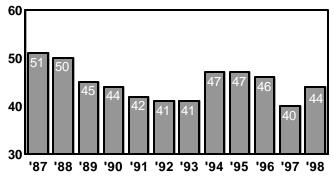
Pushing Survivors To Build Capacity

Available landfill space, millions of gate cubic yards



While Disposal Rates Stagnate

Wastes landfilled, millions of gate cubic yards



New landfills and expansions of existing landfills brought potential capacity of 147.1 million cubic yards; of this total, 28.5 million cubic yards is attributable to expansions at four existing landfills and 118.6 million cubic yards to seven new landfills.

The word potential is emphasized because as you read this only a fraction of total capacity could be considered immediately available for waste disposal. Landfill cells are developed over time, as needed, and as construction seasons allow. Once this potential capacity becomes available, the landfills will report it as certified capacity.

The table below lists potential capacity increases at *existing* landfills that since Jan. 1, 1999, have received or will soon receive expansion permits from the Agency.

The table at the bottom of the page 10 provides potential capacity increases offered by *new* landfills; four of these facilities opened in spring of 1998 and three to opened in late 1998 or early 1999.

Capacities listed in this table are for design airspace since some facilities did not report certified capacity in gate cubic yards on Jan. 1, 1999. Zion Landfill and Lawrence County Regional Landfill also reported capacity in gate cubic yards (see pgs. R2.28 and R7.6).

Airspace includes all wastes and all daily cover (soil or alternative materials spread atop the wastes at the end of each working day) and the landfill's final clay and topsoil cap.

Consolidation of the Waste Industry in the USA: Bigger is Better

Big players in the Illinois waste industry are Waste Management Inc. (WMI) and Allied Waste Industries; new names for companies that merged in 1998-99.

The top two companies in the world are:

#1 Waste Management Inc. includes WMI (formerly #1)/USA Waste (formerly #3)/Eastern Services

#2 Allied Waste Industries includes BFI (formerly #2)/Allied Waste (formerly #5)/American Disposal

The number one company Waste Management has moved its world headquarters from Oak Brook, Ill. to Houston, Tex. Another Illinois company, American Disposal Company of Burr Ridge was bought by Scottsdale, Ariz. based Allied Waste.

Allied Waste also purchased Metro Chicago area transfer stations formerly owned by Liberty Waste Services and Illinois Recycling Services.

Rapid changes are taking place in ownership of landfills and transfer stations in Illinois.—

Potential Capacity Increases Since Jan. 1, 1999: Expansions at Existing Facilities					
Region	Landfill	Municipality	County	In-Place Cu. Yds.	
Two: Chicago Metropolitan	Community Landfill ¹	Morris	Grundy	1 million	
Two: Chicago Metropolitan	River Bend Prairie Landfill	Dolton	Cook	11 million	
Four: East Central Illinois	Illinois Landfill	Hoopeston	Vermilion	15 million	
Four: East Central Illinois	Macon County Landfill	Decatur	Macon	1.5 million	
Total				28.5 million	
1 Under Agency review; expansion perm	its granted to all other landfills.				

Closings cut capacity...

A total of nine landfills shut their gates from early 1996 through mid-1998. Seven of these facilities closed with little or no available capacity; two, however, did not.

Beecher Development Co. Landfill, in Will County, closed in July 1996; but on Jan. 1, 1999 the facility reported having 1.6 million cubic yards of capacity remaining.

The operating permit of Watts Landfill, in Rock Island County, was revoked by the Illinois Pollution Control Board on Feb. 5, 1998, and the facility ceased accepting wastes on March 20, 1998. Watts may have had as much as 858,000 cubic yards of capacity remaining on Jan. 1, 1999, but it appears unlikely the facility will reopen.

So while most landfills attempt to close only after depleting all their available capacity, these recent experiences indicate this is not always so. As we have just seen, two landfills ceased operations, but it appears they contain 2.5 million cubic yards of available capacity.

From mid-1998 through the end of 2000, based on projections reported by the landfills themselves, nine facilities expect to close. These closings, by EPA Region, are:

- ◆ Region One one
- ◆ Region Two four
- ◆ Region Three four
- ◆ Region Four one

Potential Capacity Increases Since Jan. 1, 1999: New Facilities					3
Region	Landfill	Municipality	County	Opening Date	Design Airspace ¹ Cu. Yds.
One: Northwestern Illinois	LandComp Landfill	Ottawa	LaSalle	11-6-98	11,400,000
One: Northwestern Illinois	Lee County Landfill	Dixon	Lee	11-11-98	13,000,000
One: Northwestern Illinois	Orchard Hills Landfill	Davis Junction	Ogle	1-12-98	28,000,000
Two: Chicago Metropolitan	Zion Landfill	Zion	Lake	5-26-98	11,000,000
Three: Peoria/Quad Cities	Peoria City/County Landfill #2	Edwards	Peoria	3-9-98	7,500,000
Six: Metropolitan East St. Louis	Cottonwood Hills RDF	Marissa	St. Clair	1999 ²	42,000,000
Seven: Southern Illinois	Lawrence County Regional LF	Bridgeport	Lawrence	4-1-98	5,700,000
Total					118,600,000

¹ Includes space for waste, intermediate or daily cover and cap.

² Planned

No landfills in Regions Five, Six and Seven expect to close until 2001 or later.

... but capacity continues to grow

While it's never safe to predict future events, it is possible to say that projections of capacity losses resulting from on-going waste disposal and premature landfill closures — offset by capacity gains coming from landfill expansions and the opening of new facilities — suggest that by early 1999, available capacity in Illinois could be as high as 750 million to 800 million cubic yards.

Sharp increases in waste disposal, or premature landfill closings, or slowdowns in landfill expansions and openings could lower this projection by many millions of cubic yards.

There currently exists a glut of landfill space that is causing contractions among the waste industry's major players. One of the more surprising examples recently occurred in Fulton County in west central Illinois.

Spoon Ridge Landfill, near Fairview, is owned and operated by a unit of Browning-Ferris Industries Inc. In December 1997, the Illinois EPA granted Spoon Ridge a development permit that could allow it to become the state's largest landfill. Six months later, Browning-Ferris announced plans to temporarily close Spoon Ridge for a period of one to three years as part of a nationwide effort to control costs.

Company officials said they would use this time to develop necessary infrastructure and waste hauling contracts in northeastern Illinois and southeastern Wisconsin. Success in these efforts could lead to the reopening of Spoon Ridge, and its eventual profitability.

More recent strategies are unknown due to the merger of BFI with Allied Waste Industries in mid-1999 (see pg. 9).

Metro Chicago has sixty-five percent of state's transfer stations

Key to Spoon Ridge's return to business is the continued development of waste transfer stations in Region Two (Chicago Metropolitan) and elsewhere. Of the state's 77 transfer stations active in 1998, 50 are in Region Two, and 38 of these are in Cook County.

In 1998, Region Two's transfer stations handled 6.0 million tons of waste; 4.8 million tons of waste was landfilled in the region that year.

Unlike landfills, transfer stations need not report wastes handled to the Illinois EPA; however, as a public service, the Agency surveyed these facilities to determine the level of their waste handling activities.

Who to Call for Help With Specific Waste Problems

The Illinois EPA supports a number of waste disposal and recycling efforts aimed at helping households and selected institutions safely dispose of household hazardous waste, scrap tires, leftover paint, used motor oil, educational hazardous waste, and more.

To obtain the latest information about these programs, or to learn the dates, times and locations of drop-off collections, please call one of the following:

- Dan Rion, at 217-782-9294, concerning household hazardous waste collections, what to do with waste paint, used motor oil and educational hazardous waste;
- ◆ Tap Hefley, at 217-524-4655, concerning scrap tires;
- ♦ Kathleen Davis, at 217-782-9187, concerning used fluorescent and high intensity discharge lamps.

More Transfer Stations Expected To Come On Line In 1999

The Illinois EPA expects to permit more transfer stations and landfills in 1999. Transfer stations take less time to be built in general, but are required to meet local siting and zoning restrictions.

Expect to see information about the following sites in the 13th annual report (1999 data).

Skyline Disposal Co. Inc.

ID #0310453006 (Cook/Chicago Heights, III.) (Permitted 6-25-99)

Sullivan Transfer Station

ID #1390300009 (Moultrie Co./Sullivan, III.) (under development)

Waste Management North/McHenry

ID #1110605043 (McHenry Co./McHenry, III.) (permitted 8-19-98)

Wilmette Village Yard

ID #0313305030 (Cook/Wilmette, III.) (permitted 8-19-98)

Wood River Central Processing Facility

ID #1191155069 (Madison Co./Wood River, III.) (under development)

These sites will be inspected regularly by the Agency's regional offices or a delegated unit of local government. —

The role of transfer stations becomes more important every year, especially in Region Two, where the number of active landfills is expected to fall from 16 in 1998, to as few as 11 after 2001. By then the ratio of transfer stations to landfills in the region is likely to grow to 4:1 or more.

Transfer Stations: Wastes Handled 1998					
Region	Active Facilities	Tons			
One: Northwestern Illinois	6	97,390			
Two: Chicago Metropolitan	50	6,040,671			
Three: Peoria/Quad Cities	3	11,178			
Four: East Central Illinois	6	152,098			
Five: West Central Illinois	3	6,684			
Six: Metropolitan East St. Louis	6	93,846			
Seven: Southern Illinois	3	78,633			
Total	77	6,480,500			

In 1998, 77 transfer stations handled 6.5 million tons of trash, or nearly 14 percent of wastes landfilled statewide. As the number of active landfills falls from 58 in 1998 to the mid-40s, or even the upper-30s, over the next decade, the number of transfer stations can be expected to grow, as will the portion of wastes they will handle.

Composting is growing by 4 percent a year

Landscape wastes were banned from Illinois landfills beginning July 1, 1990. Since then the number of active compost facilities has begun to approach the number of active landfills, and may exceed them in a few years.

As might be expected, composting is most popular in Region Two, where 52 percent of the state's landscape wastes were processed.

Compost Facilities: Wastes Handled 1998					
Region	Active Facilities	Tons			
One: Northwestern Illinois	4	44,197			
Two: Chicago Metropolitan	20	175,502			
Three: Peoria/Quad Cities	5	20,170			
Four: East Central Illinois	5	22,131			
Five: West Central Illinois	3	7,741			
Six: Metropolitan East St. Louis	7	63,794			
Seven: Southern Illinois	2	1,819			
Total	46	335,354			

Compost facilities report to the Agency each year the quantities of wastes accepted. In 1998, the state's compost facilities processed 335,354 tons of landscape wastes, a four percent gain over 1997's total of 323,077 tons.

Landscape wastes processed in 1998 represent only about one percent of total wastes landfilled in Illinois that year. While this percentage is small, it is important to note that composting kept more than 335,000 tons of wastes out of landfills; and a ton of waste not landfilled is a ton of landfill capacity preserved.

Amount incinerated is small

An additional 461,960 tons of waste was received at the Robbins Resource Recovery Facility in suburban Chicago in 1998, a 14 percent increase from 1997. This site was permitted to operate on June 2, 1997.

Incinerator: Wastes Handled 1998				
Region/Site Name	Tons			
Two: Chicago Metropolitan				
Robbins Resource Recovery Facility	461,960			
Total	461,960			

Recycled amount is increasing

The amount of municipal waste recycled in the state increased six percent from 1997's figure of 3.6 million tons. The percentage recycled jumped from 26 percent to 28 percent state-wide. Local governments have shown much diligence in meeting and even exceeding local recycling goals mandated by the Solid Waste Planning and Recycling Act of 1992.

Municipal Wastes Recycled 1998						
Region	Waste Ge Tons	enerated PCD	Waste Tons	Recycled Percent		
One: Northwestern Illinois	752,099	5.3	186,934	25%		
Two: Chicago Metropolitan	9,558,278	6.7	2,753,572	29%		
Three: Peoria/Quad Cities	951,831	6.9	309,207	32%		
Four: East Central Illinois	925,910	6.0	211,412	23%		
Five: West Central Illinois	379,828	3.7	100,589	26%		
Six: Metropolitan East St. Louis	567,258	4.4	181,995	32%		
Seven: Southern Illinois	379,904	4.7	41,686	11%		
Total	13,515,108	6.6	3,785,395	28%		

Delegated inspection program

The Illinois EPA has delegated inspection authority to 18 counties, Ambraw Valley Solid Waste Agency and the City of Chicago. This program takes advantage of additional manpower at the local level.

Delegation agreements authorize these agencies to conduct many of the duties that would otherwise have to be performed by the Illinois EPA field office: investigating suspected violations of land pollution laws and reports of open dumping, and inspecting landfills, transfer stations and compost facilities permitted through the Agency's Bureau of Land. Inspections can also include industrial landfills and monofills (private facilities that do not accept municipal solid waste).

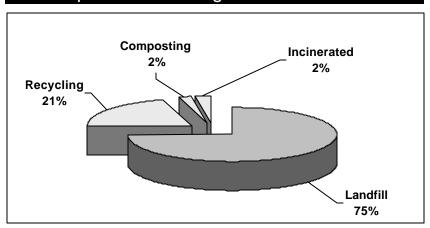
Thousands of inspections of pollution control facilities and other sites were completed by delegated agencies during 1998. These efforts at the local level stimulate the regulated community to take all necessary steps to comply with environmental regulations. Also, prompt response by local authorities does much to curtail open dumping. ◆

Municipal Waste Management in Illinois

Municipal wastes accepted at Illinois landfills (see table on page 5) show that 44.8 million cubic yards (or 13.5 million tons) was disposed in 58 landfills. This amount shows 75 percent of municipal waste stream as managed by the State's landfills.

Many compost sites are located at landfills to manage landscape waste which is banned from disposal. Agency permitted compost facilities accepted 335,354 tons in 1998. The percentage composted is two percent of the municipal waste stream. (see table on page 12).

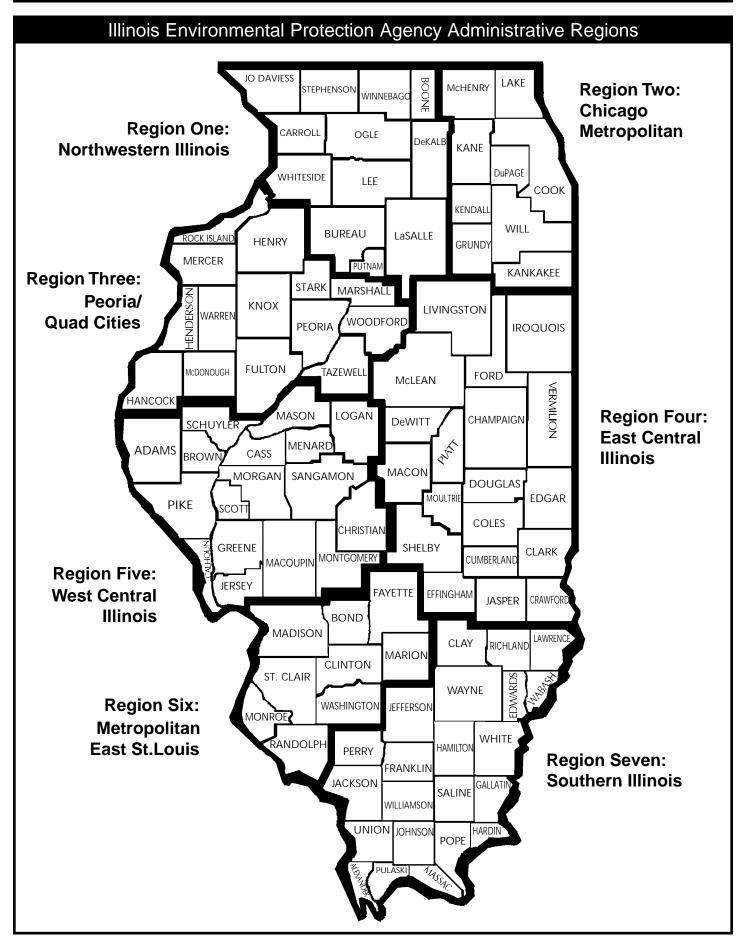
Municipal Waste Management in Illinois: 1998




Local governments have surveyed haulers and recycling centers to determine amount recycled in their areas. Recycling surveys voluntarily submitted by recycling coordinators report 21 percent of the waste stream is recycled (see table on page 13).

A small amount of suburban Chicago's waste was incinerated at Robbins Resource Recovery Facility in 1998, or 2.5 percent of the municipal waste stream. The amount incinerated appears in the table on page 13 as 461,960 tons.

Landfilling continues to play the largest role in the handling of the municipal waste stream in Illinois. —



Landfills Transfer Stations Compost Facilities

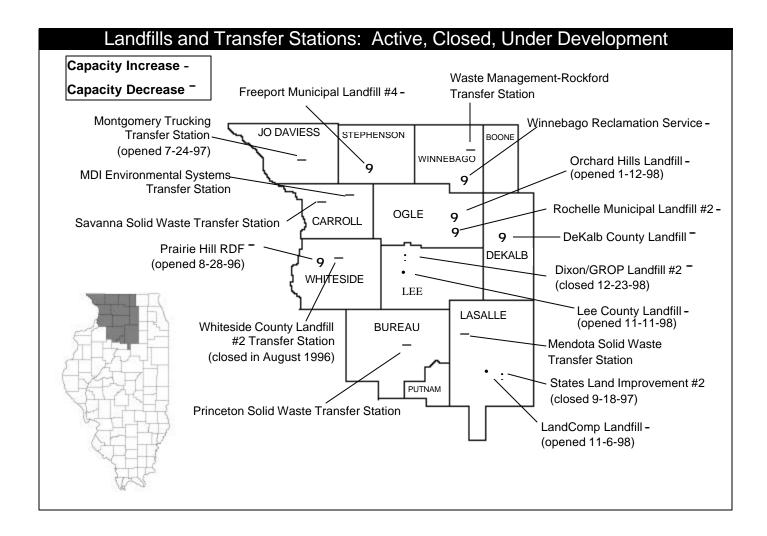


OUR NEW LANDFILLS DEVELOPED SINCE 1996, IN REGION 1 SHOW UP in the top 10 landfills in terms of capacity. Prairie Hill RDF ranks third in the state with 55.7 million cubic yards; Orchard Hills Landfill, fourth with 55.2 million cubic yards; brand new Lee County Landfill ranks sixth overall; and LandComp Landfill ranks ninth.

Region One's nine active facilities received 4.7 million gate cubic yards of wastes in 1998 — or almost 1.6 million gate cubic yards more than in 1997.

The new Orchard Hills Landfill, Davis Junction, (ranked 6th in terms of waste receipts), and Winnebago Reclamation Service, Rockford, (ranked 9th in terms of waste receipts) absorbed 57.8 percent of Region One's wastes. Third-ranked Dixon/GROP Landfill #2 closed and was replaced by the new Lee County Landfill.

Only Prairie Hill Recycling & Disposal Facility has accepted out-ofstate wastes; about ten percent of the waste accepted was from Iowa.



Capacity increased 150 percent in 1998

This region leads the state in remaining capacity share. The largest landfill in terms of capacity in the region was Prairie Hill which reported 55.7 million cubic yards of space available as of Jan. 1, 1999, making it third in the state in capacity rankings on that date. A close second is fourth-ranked Orchard Hills Landfill with 55.2 million cubic yards.

Total capacity for the region's seven landfills reporting on Jan. 1, 1999, was 179.6 million gate cubic yards, which is 107.9 million gate cubic yards more than the amount reported on Jan. 1, 1999, a 150.5 percent gain.

Three new landfills will boost the State's capacity

Orchard Hills Landfill, Davis Junction, began taking wastes on Jan. 13, 1998. Orchard Hills replaces BFI-Davis Junction Landfill.

LandComp Landfill, Ottawa, opened in November 1998. It replaces States Land Improvement #2, also of Ottawa, a facility one-fourth its size.

Lee County Landfill, Dixon, also opened in November 1998. Nearby Dixon/GROP Landfill #2 ceased accepting waste in December 1998.

All these landfills show up in the top ten list in terms of capacity remaining at the State's landfills.

Counties Area (square miles) Population (est.)	12 7,371 776,996
Landfill life expectancy Years remaining	38.5-
<i>Landfills</i> Active in 1998	8
Closed in 1997	1
Closed in 1998	1
Opened in 1998	3
Open past 2001	8
Transfer Stations	
Active in 1998	6
Closed in 1996	1
Compost facilities Active in 1998	7

Total remaining capacity (from table below) divided by total wastes accepted. Tells how long the region may be served by local landfills at current disposal rates, barring capacity adjustments, until capacity is depleted.

Landfills: Wastes Accepted 1998; Remaining Capacities Jan. 1, 1999								
			<u>Was</u>		<u>Capa</u>		Disp. Area	Close
	Municipality	County	Cu. Yds.	Rank	¹ Cu. Yds.	Rank ²	Acres	Year
DeKalb County Landfill	DeKalb	DeKalb	241,440	39	3,873,000	32	64	2015
CLOSED Dixon/GROP Landfill #2 ³	Dixon	Lee	819,224	20	0	58	48.6	1998
Freeport Municipal Landfill #4	Freeport	Stephenson	82,834	51	190,000	55	17	2001
New LandComp Landfill ⁴	Ottawa	LaSalle	48,611	55	23,031,000	9	102	2029
New Lee County Landfill ⁵	Dixon	Lee	123,342	48	30,489,000	6	142	2031
New Orchard Hills Landfill ⁶	Davis Junction	Ogle	1,412,146	6	55,170,000	4	175	2018
Prairie Hill RDF—	Morrison	Whiteside	467,307	26	55,735,000	3	229	2038
Rochelle Municipal Landfill #2	Dement Twp.	Ogle	181,500	44	1,862,000	37	N/A	2009
CLOSEDStates Land Improv. #2	Ottawa	LaSalle	0	N/A	0	N/A	25	1997
Winnebago Reclamation Service	Rockford	Winnebago	1,283,676	9	9,285,000	24	43	2017
Totals			4,660,080		179,635,000			

One landfill accepted out-of-state wastes during 1998 totalling 48,950 cu. yds. or 1% of the region's total.

¹Standing among 58 landfills that accepted wastes during 1998.

²Standing among 56 landfills that reported capacity as of Jan. 1, 1999.

³Ceased accepting waste on 12-23-98.

⁴Operating permit was issued and site opened on 11-6-98.

⁵Operating permit was issued and site opened on 11-11-98.

 $^{^6}$ Operating permit was issued and site opened on 1-13-98.

⁷Ceased accepting waste on 9-18-97.

Questions and Complaints

Illinois EPA Region One field office personnel investigate reports of suspected illegal waste disposal, and inspect the region's landfills, transfer stations and compost facilities, except in **LaSalle and Ogle** counties, where joint responsibility has been delegated to local authorities.

Questions or complaints concerning pollution control facilities, open dumping or other incidents should be directed to the office having jurisdiction over the site:

Illinois EPA 4302 N. Main St. Rockford, III. 61103 Phone: 815-987-7760 Fax: 815-987-7005

LaSalle County Department of Environmental Services and Land Use LaSalle County Courthouse 119 W. Madison, Room 400 Ottawa, III. 61350 Phone: 815-434-8666

Fax: 815-433-9303

Ogle County Solid Waste Management Department 105 S. 6th St. Oregon, III. 61061

Phone: 815-732-4020 Fax: 815-732-3709 Lee County Landfill, in Dixon, is another new facility under development; it received an Agency permit allowing it to begin construction in the summer of 1998 and started accepting wastes by November 1998. This facility will replace Dixon/GROP Landfill #2, which the operator expects to be filled to capacity in December 1998. Freeport Municipal Landfill #4 anticipates reaching capacity and closing by the end of 2001. All other will remain open past 2001.

Delegated inspections in LaSalle and Ogle counties

The Illinois EPA has delegated inspection authority to the LaSalle County Department of Environmental Services and Land Use, and to the Ogle County Solid Waste Management Department.

Delegation agreements authorize these agencies to conduct many of the duties that would otherwise have to be performed by the Illinois EPA field office: investigating and enforcing suspected violations of land pollution laws and reports of open dumping, also inspecting landfills, transfer stations and compost facilities permitted through the Agency's Bureau of Land. (Inspections also include industrial landfills, or monofills, and landfills that closed prior to 1996; these facilities are not included in this report.)

Rockford dominated regional transfer station activity...

An Agency survey determined six transfer stations handled more than 97,000 tons of municipal wastes in 1998, an amount equivalent to some two percent of the wastes landfilled in the region. Of those voluntarily reporting, Waste Management's facility in Rockford processed 61 percent of the regional total. A new facility, Montgomery Trucking Transfer Station opened in JoDaviess County in 1997.

Transfer Station	ons: Waste	es Handle	d 1998
	Municipality	County	Tons
MDI Env. Systems	Lanark	Carroll	24,000
Mendota Solid Waste	Mendota	LaSalle	N/A
Montgomery Trucking TS	^l Elizabeth	JoDaviess	N/A
Princeton Solid Waste	Princeton	Bureau	12,600
Savanna Solid Waste	Savannah	Carroll	1,125
Waste MgtRockford	Roscoe	Winnebago	59,565
Whiteside Co. Landfill #2	² Morrison	Whiteside	N/A
Total			97,390
¹ newly permitted in 1997			

... and composting, too

Region One's compost facilities reported processing more than 44,000 tons of landscape wastes in 1998. Disposal of landscape waste mixed with municipal waste in Illinois landfills has been prohibited since July 1, 1990; however, compost facilities are commonly located at landfills.

Compost Facilities: Wastes Accepted 1998					
	Municipality	County	Tons		
DeKalb County Landfill	DeKalb	DeKalb	14,587		
Dixon/GROP Landfill #2	Dixon	Lee	866		
Freeport Municipal LF #4	Freeport	Stephenson	2,387		
Peru Municipal Landfill #2	Peru	LaSalle	945		
Rockford Composting	Rockford	Winnebago	15,834		
South Meridian Composting	Rockford	Winnebago	8,800		
States Land Improvement	Ottawa	LaSalle	778		
Total			44,197		

Average regional recycling rate remains healthy

The Agency does not regulate recycling nor is it required to obtain statistics. Nevertheless, as a public service, the Agency sought this information from county recycling coordinators, who reported recycling rates ranging from four to 49 percent.

Region One's overall recycling rate of 25 percent is a multi-year average rather than an average for 1998, because several counties did not report in 1998. —

Municipal Wastes Recycled						
County	Estimated Population as of 7-1-98	Waste Ge Tons	enerated PCD	Waste Tons	Recycled Percent	
Boone	37,922	23,248	4.2	5,207	22	
Bureau Carroll ¹	35,606 16.941	22,228 10.231	3.4	4,587 2.194	21 21	
DeKalb	84,169	88,882	5.8	43,894	49	
JoDaviess ¹	21,678	12,697	3.2	1,425	11	
LaSalle	110,000	121,654	6.1	30,207	25	
Lee	35,777	32,491	5	8,029	25	
Ogle	50,511	38,717	4.2	7,651	20	
Putnam ¹	5,854	4,070	3.9	400	11	
Stephenson	48,052	29,104	3.3	1,083	4	
Whiteside	60,186	54,077	4.9	13,357	25	
Winnebago	270,300	314,700	6.4	68,900	22	
Totals	776.996	752.099	5.3	186.934	25% ³	

¹ Has residential recycling ordinance.

Municipal Waste Management Plans

The Solid Waste Planning and Recycling Act required all Illinois counties and the city of Chicago to develop, adopt and implement 20-year municipal waste management plans.

Plans include programs and recommendations to achieve solid waste management goals, which typically include waste reduction, recycling, incineration and landfilling as program options.

The law requires each plan to include a program designed to recycle 15 percent of municipal wastes by the end of the third year of the program and 25 percent of municipal wastes by the end of the fifth year, depending upon the availability of markets.

Every five years each plan must identify changes in planning areas, evaluate progress in plan implementation and, if necessary, revise plan recommendations and goals. The county also has the option of updating its solid waste generation rate. The plan is then submitted to the Illinois EPA for review and comment.

Five year plan updates have been adopted by LaSalle, Lee, Ogle, Whiteside, and Winnebago counties.

Questions concerning these plans and their availability should be directed to the appropriate local administrators listed in Appendix K.

Details concerning Region One landfills, transfer stations and compost facilities follow on pages R1.6 through R1.29.

² Has commercial recycling ordinance.

³ Regional average

DeKalb County Landfill	
County	DeKalb
Municipality	DeKalb
Location	18370 Somonauk Road
Location 🖀	815-758-6906
Hours of operation	MonFri.: 7 a.m 3:30 p.m.; 2nd Sat.: 7 a.m11:30 a.m.
Wastes accepted	Municipal, nonhazardous special*
Tipping fee	\$31 per ton

Waste Management of Illinois Inc.*

Waste Management of Illinois Inc.*

Owner

Operator

^{*}Generated within county; does not accept out-of-county wastes.

Facility Facts	
Identification number	0378020001
Design capacity, airspace cu.yds.	2,402,806
Total permitted landfill area, acres	245
Permitted disposal area, acres	64
Highest permitted elevation, feet (msl)	945
Leachate monitoring stations	2
Groundwater monitoring wells	17
Methane collection system	Flares
Years remaining, estimated by landfill	16
Date/year to open C date/year to close	1974 - 2015

Wastes Received: 1996, 1997, 1998

	TOTAL WASTES ACCEPTED			OUT OF STATE WASTES ACCEPTED		
	gate cu. yds	tons	tons/day	gate cu/yds.	tons	% of total
1996	241,659	73,230	282	0	0	0
1997	313,182	94,904	365	0	0	0
1998	241,440	73,164	281	0	0	0
1997 Sta	nte of Origin:	1998 State of Origin:	Illinois only			

Remaining Capacities: Jan. 1, 1998, and Jan. 1, 1999

1998 certified gate cu. yds. (tons)	4,397,000	(1,332,000)
1999 certified gate cu. yds. (tons)	3,873,000	(1,174,000)

Audits and Inspections				
Solid Waste Mgt. Fees paid in 1998	\$73,340			
Last audited by Illinois EPA	6-9-98			
Facility inspected by	Illinois EPA, Rockford Regional Office			

Contacts

Owner Operator

Waste Management of Illinois Inc.*

18370 Somonauk Road

DeKalb, Ill. 60115

815-758-6906

Waste Management of Illinois Inc.*

18370 Somonauk Road

DeKalb, Ill. 60115

815-758-6906

^{*}A subsidiary of USA Waste Services Inc./Waste Management Inc. Midwest, 1001 Fannin, Suite 4000, Houston, Tex. 77002 * 713-512-6200

Dixon/GROP Landfill #2 (closed) County Lee Municipality Dixon Location 1279 N. Bataan Road Location 🖀 815-288-4607 Hours of operation Mon.-Fri.: 6 a.m. - 4 p.m.; Sat.: 6 a.m. - noon Wastes accepted Municipal, nonhazardous special Tipping fee \$21.50 per ton Owner City of Dixon Operator Allied Waste Industries of Illinois Inc.*

^{*}A subsidiary of Allied Waste Industries Inc.

Facility Facts	
Identification number	1038010002
Design capacity, airspace cu.yds.	1,901,300
Total permitted landfill area, acres	90
Permitted disposal area, acres	48.6
Highest permitted elevation, feet (msl)	859
Leachate monitoring stations	3
Groundwater monitoring wells	35
Methane collection system	Flares
Years remaining, estimated by landfill	0
Date/year to open C date/year to close	1980 - 12-23-98

Wastes Received:	1996.	1997.	1998
------------------	-------	-------	------

	TOT	AL WASTES ACCEI	PTED	OUT OF ST.	ATE WASTES	ACCEPTED
	gate cu. yds	tons	tons/day	gate cu/yds.	tons	% of total
1996	897,793	272,059	1,046	0	0	0
1997	993,033	301,000	1,158	0	0	0
1998	819,224	248,250	955	0	0	0
1997 Sta	ate of Origin:	1998 State of Origin:	Illinois only			

Remaining Capacities: Jan. 1, 1998, and Jan. 1, 1999

1998 certified gate cu. yds. (tons)	819,000	(248,000)
1999 certified gate cu. yds. (tons)	0	(0)

Audits and Inspections	
Solid Waste Mgt. Fees paid in 1998	\$229,388
Last audited by Illinois EPA	6-2-98
Facility inspected by	Illinois EPA, Rockford Regional Office

Contacts

Owner Operator

City of Dixon Allied Waste Industries of Illinois Inc.*

121 W. Second St. 1279 N. Bataan Road

Dixon, Ill. 61021 Dixon, Ill. 61021

2815-288-1485 2815-288-4607

^{*}A subsidiary of Allied Waste Industries Inc., 15880 N. Greenway Hayden Loop, Suite 100, Scottsdale, Ariz. 85260 * 602-423-2946; Regional office: 3837 W. 127th St., Alsip, Ill. 60803 * 708-824-3060

Freeport Municipal Landfill #4	
County	Stephenson
Municipality	Freeport
Location	2133 S. Walnut Road
Location 2	815-232-3821
Hours of operation	MonFri.: 7 a.m 3 p.m.; Sat.: 7 a.m noon
Wastes accepted	Municipal, nonhazardous special*
Tipping fee	\$35 per ton

City of Freeport

City of Freeport

Owner

Operator

^{*}Generated within county; does not accept out-of-county wastes.

Facility Facts	
Identification number	1770200015
Design capacity, airspace cu.yds.	N/A
Total permitted landfill area, acres	33
Permitted disposal area, acres	17
Highest permitted elevation, feet (msl)	855
Leachate monitoring stations	2
Groundwater monitoring wells	10
Methane collection system	None
Years remaining, estimated by landfill	3
Date/year to open C date/year to close	1987 - 2001

	Wastes Received:	1996.	1997.	1998
--	-------------------------	-------	-------	------

	TOT	AL WASTES ACCE	PTED	OUT OF ST.	ATE WASTES	ACCEPTED_
	gate cu. yds	tons	tons/day	gate cu/yds.	tons	% of total
1996	126,245	38,256	147	0	0	0
1997	146,000	44,242	170	0	0	0
1998	82,834	25,101	97	0	0	0
1997 Sta	te of Origin:	1998 State of Origin:	Illinois only			

Remaining Capacities: Jan. 1, 1998, and Jan. 1, 1999

1998 certified gate cu. yds. (tons)	167,000	(51,000)
1999 certified gate cu. yds. (tons)	190,000	(58,000)

Audits and Inspections	
Solid Waste Mgt. Fees paid in 1998	\$25,000
Last audited by Illinois EPA	12-2-97
Facility inspected by	Illinois EPA, Rockford Regional Office

Contacts

Owner Operator

City of Freeport 230 W. Stephenson St. Freeport, Ill. 61032 \$\mathbb{T}\$ 815-235-8207 City of Freeport 230 W. Stephenson St. Freeport, Ill. 61032 \$\mathbb{\alpha}\$ 815-235-8207

Land	Comp Landf	ill (new)				
	F	(,	County	LaSalle		
			Municipality	Ottawa		
			Location	2840 E. 13th Road		
			Location 🖀	815-434-1808		
		Hours	s of operation	N/A		
			astes accepted	Municipal, nonhazardo	ous special	
			Tipping fee	N/A	F	
			Owner	LandComp Corp.		
			Operator	LandComp Corp.		
			-	•		
acility	Facts					
			ation number	0990808103		
	Des	sign capacity, air	rspace cu.yds.	11,400,000		
		permitted landf		185		
		Permitted dispos		102		
		ermitted elevati		670		
		Leachate monito		13		
	G	roundwater mo	nitoring wells	34		
		Methane coll		Gas-to-energy (planned	1)	
	Years ren	naining, estimat	ed by landfill	30		
	Doto/wood			11 6 00 2020		
Wastes	•	r to open C date	e/year to close	11-6-98 - 2029		
Wastes	Received: 1990	6, 1997, 1998 WASTES ACCE	CPTED	OUT OF ST		ES ACCEPTED_
	Received: 1990 TOTAL v gate cu. yds	6, 1997, 1998 WASTES ACCE tons	EPTED tons/day	OUT OF ST.	tons	% of total
1996	Received: 1990 TOTAL gate cu. yds 0	6, 1997, 1998 WASTES ACCE tons	CPTED tons/day	OUT OF STA	tons 0	% of total
.996 .997	FReceived: 1990 TOTAL V gate cu. yds 0 0	6, 1997, 1998 WASTES ACCE tons 0	CPTED tons/day 0 0	OUT OF STA gate cu/yds. 0	0 0	% of total 0 0
996 997 998	TOTAL v gate cu. yds 0 0 48,611	6, 1997, 1998 WASTES ACCE tons 0 0 14,185	tons/day 0 0 55	OUT OF STA	tons 0	% of total
996 997 998 997 Stat	TOTAL v gate cu. yds 0 0 48,611 te of Origin: 199	6, 1997, 1998 WASTES ACCE tons 0 0 14,185 98 State of Origin	tons/day 0 0 55 : Illinois only	OUT OF STA gate cu/yds. 0 0	0 0	% of total 0 0
.996 .997 .998 .997 Stat	TOTAL v gate cu. yds 0 0 48,611 te of Origin: 199 ning Capacities:	6, 1997, 1998 WASTES ACCE tons 0 0 14,185 98 State of Origin Jan. 1, 1998,	tons/day 0 0 55 : Illinois only , and Jan. 1, 1	OUT OF ST. gate cu/yds. 0 0 0	0 0	% of total 0 0 0
.996 .997 .998 .997 Stat	TOTAL value of Origin: 199 199 Received: 199 TOTAL value of Origin: 199	6, 1997, 1998 WASTES ACCE tons 0 0 14,185 98 State of Origin: Jan. 1, 1998,	tons/day 0 0 55 : Illinois only , and Jan. 1, 1 cu. yds. (tons)	OUT OF ST. gate cu/yds. 0 0 0 0	0 0	% of total 0 0 0 0 (0)
.996 .997 .998 .997 Stat	TOTAL value of Origin: 199 199 Received: 199 TOTAL value of Origin: 199	6, 1997, 1998 WASTES ACCE tons 0 0 14,185 98 State of Origin Jan. 1, 1998,	tons/day 0 0 55 : Illinois only , and Jan. 1, 1 cu. yds. (tons)	OUT OF ST. gate cu/yds. 0 0 0	0 0	% of total 0 0 0
996 997 998 997 Star Remain	TOTAL value of Origin: 199 199 Received: 199 TOTAL value of Origin: 199	6, 1997, 1998 WASTES ACCE tons 0 0 14,185 98 State of Origin: Jan. 1, 1998,	tons/day 0 0 55 : Illinois only , and Jan. 1, 1 cu. yds. (tons)	OUT OF ST. gate cu/yds. 0 0 0 0	0 0	% of total 0 0 0 (0)
.996 .997 .998 .997 Star Remain	TOTAL variations of the second	6, 1997, 1998 WASTES ACCE tons 0 14,185 98 State of Origin: Jan. 1, 1998, 98 certified gate of 9 cer	tons/day 0 0 55 : Illinois only , and Jan. 1, 1 cu. yds. (tons) cu. yds. (tons)	OUT OF ST. gate cu/yds. 0 0 0 23,031,000	0 0	% of total 0 0 0 0 (0)
.996 .997 .998 .997 Star Remain	TOTAL variations of the second	6, 1997, 1998 WASTES ACCE tons 0 0 14,185 98 State of Origin. Jan. 1, 1998, 98 certified gate of	tons/day 0 0 55 : Illinois only , and Jan. 1, 1 cu. yds. (tons) cu. yds. (tons)	OUT OF ST. gate cu/yds. 0 0 0 23,031,000	0 0	% of total 0 0 0 0 (0)
.996 .997 .998 .997 Star Remain	TOTAL variations of the second	6, 1997, 1998 WASTES ACCE tons 0 0 14,185 98 State of Origin Jan. 1, 1998, 98 certified gate of the second secon	tons/day 0 0 55 : Illinois only , and Jan. 1, 1 cu. yds. (tons) cu. yds. (tons)	OUT OF ST. gate cu/yds. 0 0 0 0 23,031,000 \$3,450 N/A LaSalle Co. Dept. of Education	tons 0 0 0 o	% of total 0 0 0 0 (0)
.996 .997 .998 .997 Star Remain	TOTAL variables and Inspections	6, 1997, 1998 WASTES ACCE tons 0 0 14,185 98 State of Origin Jan. 1, 1998, 98 certified gate of the second secon	tons/day 0 0 55 : Illinois only and Jan. 1, 1 cu. yds. (tons) cu. yds. (tons)	OUT OF ST. gate cu/yds. 0 0 0 9999 0 23,031,000 \$3,450 N/A	tons 0 0 0 o	% of total 0 0 0 (0) (6,979,000)
996 997 998 997 Star Remain	TOTAL value of Origin: 199 48,611 te of Origin: 199 199 199 and Inspections Solid	6, 1997, 1998 WASTES ACCE tons 0 0 14,185 98 State of Origin Jan. 1, 1998, 98 certified gate of the second secon	tons/day 0 0 55 : Illinois only and Jan. 1, 1 cu. yds. (tons) cu. yds. (tons)	OUT OF ST. gate cu/yds. 0 0 0 0 23,031,000 \$3,450 N/A LaSalle Co. Dept. of Education	tons 0 0 0 o	% of total 0 0 0 (0) (6,979,000)
1996 1997 1998 1997 Star Remain	TOTAL value of Origin: 199 48,611 te of Origin: 199 199 199 and Inspections Solid	6, 1997, 1998 WASTES ACCE tons 0 0 14,185 98 State of Origin Jan. 1, 1998, 98 certified gate of the second secon	tons/day 0 0 55 : Illinois only and Jan. 1, 1 cu. yds. (tons) cu. yds. (tons)	OUT OF ST. gate cu/yds. 0 0 0 0 23,031,000 \$3,450 N/A LaSalle Co. Dept. of Education	tons 0 0 0 o	% of total 0 0 0 (0) (6,979,000)
1996 1997 1998 1997 Star Remain Audits a	TOTAL value of Origin: 199 48,611 te of Origin: 199 199 199 and Inspections Solid	6, 1997, 1998 WASTES ACCE tons 0 0 14,185 98 State of Origin Jan. 1, 1998, 98 certified gate of the second secon	tons/day 0 0 55 : Illinois only and Jan. 1, 1 cu. yds. (tons) cu. yds. (tons)	gate cu/yds. 0 0 0 0 23,031,000 \$3,450 N/A LaSalle Co. Dept. of Exercise EPA, Rockford Region Operator	tons 0 0 0 o	% of total 0 0 0 (0) (6,979,000)
1996 1997 1998 1997 Star Remain Audits a	TOTAL variations and Inspections Solid TOTAL variation in the control of the con	6, 1997, 1998 WASTES ACCE tons 0 0 14,185 98 State of Origin Jan. 1, 1998, 98 certified gate of the second secon	tons/day 0 0 55 : Illinois only and Jan. 1, 1 cu. yds. (tons) cu. yds. (tons)	OUT OF STA gate cu/yds. 0 0 0 0 23,031,000 \$3,450 N/A LaSalle Co. Dept. of Exercise EPA, Rockford Region Operator LandComp Corp.	tons 0 0 0 o	% of total 0 0 0 (0) (6,979,000)
1996 1997 1998 1997 Star Remain Audits a	TOTAL variations and Inspections Solid TOTAL variation in the control of the con	6, 1997, 1998 WASTES ACCE tons 0 0 14,185 98 State of Origin Jan. 1, 1998, 98 certified gate of the second secon	tons/day 0 0 55 : Illinois only and Jan. 1, 1 cu. yds. (tons) cu. yds. (tons)	gate cu/yds. 0 0 0 0 23,031,000 \$3,450 N/A LaSalle Co. Dept. of Exercise EPA, Rockford Region Operator	tons 0 0 0 o	% of total 0 0 0 (0) (6,979,000)

Lee County Landfill (new)

County	Lee
Municipality	Dixon
Location	1214 S. Bataan Road
Location 🖀	815-288-4607
Hours of operation	MonFri.: 6 a.m 6 p.m.
Wastes accepted	Municipal, nonhazardous special
Tipping fee	N/A
Owner	Lee County Landfill Inc.*
Operator	Lee County Landfill Inc.*

^{*}A subsidiary of Allied Waste Industries of Illinois Inc.

Facility Facts	
Identification number	1030205110
Design capacity, airspace cu.yds.	13,000,000
Total permitted landfill area, acres	223
Permitted disposal area, acres	142
Highest permitted elevation, feet (msl)	869
Leachate monitoring stations	N/A
Groundwater monitoring wells	N/A
Methane collection system	None, will monitor for methane gas
Years remaining, estimated by landfill	32
Date/year to open C date/year to close	11-11-98 - 2031

^{*}Development permitted on 6/22/98; operating permit issued on Nov. 11, 1998.

Wastes Received: 1996, 1997, 1998

	TOTAL WASTES ACCEPTED			OUT OF STATE WASTES ACCEPTED		
	gate cu. yds	tons	tons/day	gate cu/yds.	tons	% of total
1996	0	0	0	0	0	0
1997	0	0	0	0	0	0
1998	123,342	37,376	144	0	0	0
1997 State of Origin: 1998 State of Origin: Illinois only		Illinois only				

Remaining Capacities: Jan. 1, 1998, and Jan. 1, 1999

1998 certified gate cu. yds. (tons)	0	(0)	
1999 certified gate cu. vds. (tons)	30,489,000	(9,240,000)	

Audits and Inspections	
Solid Waste Mgt. Fees paid in 1998	\$44,227
Last audited by Illinois EPA	N/A
Facility inspected by	Illinois EPA, Rockford Regional Office

Contacts

Owner Operator

 Lee County Landfill Inc.*
 Lee County Landfill Inc.*

 1214 S. Bataan Road
 1214 S. Bataan Road

 Dixon, Ill. 61021
 Dixon, Ill. 61021

 ☎ 815-288-4607
 ☎ 815-288-4607

^{*}A subsidiary of Allied Waste Industries of Illinois Inc. which is a subsidiary of Allied Waste Industries Inc., 15880 N. Greenway Hayden Loop, Suite 100, Scottsdale, Ariz. 85260 * 602-423-2946; Regional office: 3837 W. 127th St., Alsip, Ill. 60803 * 708-824-3060

Orch	ard Hills La	ndfill (new)	*			
			County	Ogle		
			Municipality	Davis Junction		
Location				8290 Highway 251		
Location 🕿				815-874-9000		
		Hours	s of operation	MonFri.: 6 a.m 6 p.	m.; Sat.: 6 a	.m 12 noon
		Wa	stes accepted	Municipal, nonhazardo	ous special	
			Tipping fee	\$45.00/ton		
			Owner	BFI Waste Systems of		
			Operator	BFI Waste Systems of	North Amer	ica Inc.
*A subsi	diary of Browning-	Ferris Industries In	nc.			
Facility	Facts					
		Identific	ation number	1410175005		
	De	sign capacity, air	space cu.yds.	28,000,000		
		permitted landfi		333		
		Permitted dispos		175		
		permitted elevati		881.5		
		Leachate monito	oring stations	9		
	(Groundwater moi		42		
		Methane colle	ection system	None		
	Years re	maining, estimat		20		
Date/year to open C date/year to close			1-13-98 - 2018			
Wastes	Received: 199	6, 1997, 1998				
	TOTAL	WASTES ACCE	PTED	OUT OF ST.	ATE WAST	ES ACCEPTED_
	gate cu. yds	tons	tons/day	gate cu/yds.	tons	% of total
1996	0	0	0	0	0	0
1997	0	0	0	0	0	0
1998	1,412,146	427,923	1,646	0	0	0
1997 Sta	te of Origin: 19	98 State of Origin:	Illinois only			
Remai	ning Capacities	: Jan. 1, 1998,	and Jan. 1, 1	999		
	19	98 certified gate o	en vds (tons)	0		(0)
		99 certified gate of		55,170,000		(16,718,000)
	19.	oo certifica gate c	u. yus. (tons)	33,170,000		(10,710,000)
Audits	and Inspections					
Solid Waste Mgt. Fees paid in 1998				\$338,500		
	Solic	Last audited by		N/A		
			•		ste Managan	nent Department & Ill. E
Facility inspected by				Rockford Regional Off	-	nent Department & III. E

Contacts

Owner Operator

BFI Waste Systems of North America Inc.*

8290 Highway 251

BFI Waste Systems of North America Inc.

8290 Highway 251

Davis Junction, Ill. 61020 Davis Junction, Ill. 61020

☎ 815-874-9000 **☎** 815-874-9000

^{*}A subsidiary of Browning-Ferris Industries Inc., 757 N. Eldridge, Houston, Texas 77079 * 281-870-8100

Prairie	Hill	Recv	cling a	nd Dis	posal F	acility
		,			P 0 2 2 2 2 2 .	.,

County	Whiteside
Municipality	Morrison
Location	18762 Lincoln Road
Location 🖀	815-772-7308
Hours of operation	MonFri.: 7 a.m 4 p.m.; Sat.: 7 a.m noon
Wastes accepted	Municipal
Tipping fee	\$19 per ton
Owner	Whiteside County
Operator	Waste Management of Illinois Inc.*

^{*}A subsidiary of USA Waste Services Inc./Waste Management Inc. Midwest

Facility Facts	
Identification number	1950350014
Design capacity, airspace cu.yds.	28,300,000
Total permitted landfill area, acres	423
Permitted disposal area, acres	229
Highest permitted elevation, feet (msl)	877
Leachate monitoring stations	31
Groundwater monitoring wells	41
Methane collection system	None
Years remaining, estimated by landfill	40
Date/year to open C date/year to close	8-26-96 - 2038

Wastes Received: 1996, 1997, 1998

	TOTAL WASTES ACCEPTED			OUT OF STATE WASTES ACCEPTED		
	gate cu. yds	tons	tons/day	gate cu/yds.	tons	% of total
1996	431,263	130,686	1,452	0	0	0
1997	289,351	88,000	337	54,492	16,513	19
1998	467,307	141,608	544	48,950	14,833	10
1997 State of Origin: Iowa 1998 State of Origin: Iowa						

Remaining Capacities: Jan. 1, 1998, and Jan. 1, 1999

1998 certified gate cu. yds. (tons)	56,126,000	(17,008,000)
1999 certified gate cu. yds. (tons)	55,735,000	(16,889,000)

Audits and Inspections	
Solid Waste Mgt. Fees paid in 1998	\$129,842
Last audited by Illinois EPA	12-16-97
Facility inspected by	Illinois EPA, Rockford Regional Office

Contacts

Owner Operator

Whiteside County

200 E. Knox St.

Morrison, Ill. 61270

■ 815-772-7654

Waste Management of Illinois Inc.*

18762 Lincoln Road

Morrison, Ill. 61270

■ 630-232-7664

^{*}A subsidiary of USA Waste Services Inc./Waste Management Inc. Midwest, 1001 Fannin, Suite 4000, Houston, Tex. 77002 * 713-512-6200

County	Ogle
Municipality	Dement Township
Location	6513 Mulford Road
Location 🕿	815-384-4251
Hours of operation	MonFri.: 7 a.m 3:30 p.m.; Sat.: 7 a.m 11 am
Wastes accepted	Municipal, nonhazardous special
Tipping fee	\$45 per ton
Owner	City of Rochelle
Operator	Rochelle Waste Disposal LLC

Facility Facts	
Identification number	1418030020
Design capacity, airspace cu.yds.	N/A
Total permitted landfill area, acres	81
Permitted disposal area, acres	N/A
Highest permitted elevation, feet (msl)	873
Leachate monitoring stations	6
Groundwater monitoring wells	14
Methane collection system	None
Years remaining, estimated by landfill	10
Date/year to open C date/year to close	6-30-72 - 2009

Wastes Received: 1996, 1997, 1998						
	TOTAL WASTES ACCEPTED			OUT OF ST	ATE WASTES	ACCEPTED
	gate cu. yds	tons	tons/day	gate cu/yds.	tons	% of total
1996	225,700	68,394	263	0	0	0
1997	142,036	43,041	166	0	0	0
1998	181,500	55,000	212	0	0	0

Remaining Capacities: Jan. 1, 1998, and Jan. 1, 1999				
1998 certified gate cu. yds. (tons)	1,330,000	(403,000)		
1999 certified gate cu. yds. (tons)	1,862,000	(564,000)		

Audits and Inspections	
Solid Waste Mgt. Fees paid in 1998	\$25,000
Last audited by Illinois EPA	8-17-98
Facility inspected by	Ogle County Solid Waste Management Department & Ill. EPA,
	Rockford Regional Office

Contacts

1997 State of Origin:

OwnerOperatorCity of RochelleRochelle Waste Disposal LLCSixth Street & Fifth Avenue1101 S. Seventh St.Rochelle, Ill. 61068Rochelle, Ill. 61068☎ 815-562-6772☎ 815-562-6718

1998 State of Origin: Illinois only

	s Land Impro					
County				LaSalle		
Municipality				Ottawa		
Location				Koenig Road		
Location 🖀				815-434-1808		
Hours of operation				N/A		
		W	astes accepted	Municipal, nonhazardous special N/A		
			Tipping fee			
			Owner	States Land Improvem		
			Operator	States Land Improvem	ent Corp.	
Facilit	y Facts					
raging	y Pacts	Identific	ation number	0990800017		
	Doc	sign capacity, air		N/A		
		permitted landf		38		
		Permitted dispos		25		
		ermitted elevat		584		
		Leachate monit		2		
		roundwater mo		9		
	<u> </u>		ection system		tion planned for	r early 2000)
	Vagre ran	naining, estimat		Gas-to-energy (installation planned for early 2000) 0		
		r to open C date	-	10-31-84 - 9-18-97		
Waste	s Received: 1996	6 1997 1998				
Waste	-	WASTES ACCE			ATE WASTES	
	TOTAL y	WASTES ACCE tons	tons/day	gate cu/yds.	tons	% of total
1996	TOTAL v gate cu. yds 156,292	WASTES ACCE tons 47,361	tons/day	gate cu/yds.	tons 0	% of total
1996 1997	TOTAL V gate cu. yds 156,292 177,528	WASTES ACCE tons 47,361 54,000	tons/day 182 208	gate cu/yds. 0	tons 0 0	% of total 0 0
1996 1997 1998	TOTAL V gate cu. yds 156,292 177,528 0	WASTES ACCE tons 47,361 54,000 0	tons/day 182 208 0	gate cu/yds.	tons 0	% of total
1996 1997 1998 1997 Sta	TOTAL V gate cu. yds 156,292 177,528 0 ate of Origin: 199	WASTES ACCE tons 47,361 54,000 0 08 State of Origin	tons/day 182 208 0	gate cu/yds. 0 0	tons 0 0	% of total 0 0
1996 1997 1998 1997 Sta	TOTAL V gate cu. yds 156,292 177,528 0	WASTES ACCE tons 47,361 54,000 0 08 State of Origin	tons/day 182 208 0	gate cu/yds. 0 0	tons 0 0	% of total 0 0
1996 1997 1998 1997 Sta	gate cu. yds 156,292 177,528 0 ate of Origin: 199 ning Capacities:	WASTES ACCE tons 47,361 54,000 0 08 State of Origin	tons/day 182 208 0 : N/A , and Jan. 1, 1	gate cu/yds. 0 0	tons 0 0	% of total 0 0
1996 1997 1998 1997 Sta	TOTAL V gate cu. yds 156,292 177,528 0 ute of Origin: 199 ning Capacities: 199	WASTES ACCE tons 47,361 54,000 0 8 State of Origin Jan. 1, 1998	tons/day 182 208 0 : N/A , and Jan. 1, 1 cu. yds. (tons)	gate cu/yds. 0 0 0 0	tons 0 0	% of total 0 0 0
1996 1997 1998 1997 Sta Remai	TOTAL V gate cu. yds 156,292 177,528 0 ate of Origin: 199 ning Capacities: 199 199	wastes acce tons 47,361 54,000 0 08 State of Origin Jan. 1, 1998 8 certified gate	tons/day 182 208 0 : N/A , and Jan. 1, 1 cu. yds. (tons)	gate cu/yds. 0 0 0 0 0	tons 0 0	% of total 0 0 0 0 (0)
1996 1997 1998 1997 Sta Remai	gate cu. yds 156,292 177,528 0 ate of Origin: 199 ning Capacities: 199 199	wastes acce tons 47,361 54,000 0 08 State of Origin Jan. 1, 1998 8 certified gate	tons/day 182 208 0 : N/A , and Jan. 1, 1 cu. yds. (tons) cu. yds. (tons)	gate cu/yds. 0 0 0 0 0	tons 0 0	% of total 0 0 0 0 (0)
1996 1997 1998 1997 Sta Remai	gate cu. yds 156,292 177,528 0 ate of Origin: 199 ning Capacities: 199 199	wastes acce tons 47,361 54,000 0 88 State of Origin Jan. 1, 1998 8 certified gate 9 certified gate	tons/day 182 208 0 : N/A , and Jan. 1, 1 cu. yds. (tons) cu. yds. (tons)	gate cu/yds. 0 0 0 0 0 0 0 0 0 0 0 0 0	tons 0 0	% of total 0 0 0 0 (0)
1996 1997 1998 1997 Sta Remai	gate cu. yds 156,292 177,528 0 ate of Origin: 199 ning Capacities: 199 199	WASTES ACCE tons 47,361 54,000 0 88 State of Origin Jan. 1, 1998 8 certified gate 9 certified gate Waste Mgt. Fee Last audited b	tons/day 182 208 0 : N/A , and Jan. 1, 1 cu. yds. (tons) cu. yds. (tons)	gate cu/yds. 0 0 0 0 0 0 9999	tons 0 0 0	% of total 0 0 0 (0) (0)
1996 1997 1998 1997 Sta Remai	gate cu. yds 156,292 177,528 0 ate of Origin: 199 ning Capacities: 199 199	WASTES ACCE tons 47,361 54,000 0 88 State of Origin Jan. 1, 1998 8 certified gate 9 certified gate Waste Mgt. Fee Last audited b	tons/day 182 208 0 : N/A , and Jan. 1, 1 cu. yds. (tons) cu. yds. (tons) es paid in 1998 by Illinois EPA	gate cu/yds. 0 0 0 0 0 999 0 3-12-96	tons 0 0 0 o	% of total 0 0 0 (0) (0)
1996 1997 1998 1997 Sta Remai	gate cu. yds 156,292 177,528 0 ate of Origin: 199 ning Capacities: 199 199 and Inspections Solid	WASTES ACCE tons 47,361 54,000 0 88 State of Origin Jan. 1, 1998 8 certified gate 9 certified gate Waste Mgt. Fee Last audited b	tons/day 182 208 0 : N/A , and Jan. 1, 1 cu. yds. (tons) cu. yds. (tons) es paid in 1998 by Illinois EPA	gate cu/yds. 0 0 0 0 0 999 0 0 3-12-96 LaSalle Co. Dept. of En	tons 0 0 0 o	% of total 0 0 0 (0) (0)
1996 1997 1998 1997 Sta Remai	gate cu. yds 156,292 177,528 0 ate of Origin: 199 ning Capacities: 199 199 and Inspections Solid	WASTES ACCE tons 47,361 54,000 0 88 State of Origin Jan. 1, 1998 8 certified gate 9 certified gate Waste Mgt. Fee Last audited b	tons/day 182 208 0 : N/A , and Jan. 1, 1 cu. yds. (tons) cu. yds. (tons) es paid in 1998 by Illinois EPA	gate cu/yds. 0 0 0 0 0 999 0 0 3-12-96 LaSalle Co. Dept. of En	tons 0 0 0 o	% of total 0 0 0 (0) (0)
1996 1997 1998 1997 Sta Remai Audits	gate cu. yds 156,292 177,528 0 ate of Origin: 199 ning Capacities: 199 and Inspections Solid	wastes accertions 47,361 54,000 0 88 State of Origin Jan. 1, 1998 8 certified gate 9 certified gate Waste Mgt. Fee Last audited b Facility	tons/day 182 208 0 : N/A , and Jan. 1, 1 cu. yds. (tons) cu. yds. (tons) es paid in 1998 by Illinois EPA	gate cu/yds. 0 0 0 0 0 9999 0 0 \$0 3-12-96 LaSalle Co. Dept. of En EPA, Rockford Region Operator	tons 0 0 0 o	% of total 0 0 0 (0) (0)
1996 1997 1998 1997 Sta Remai	gate cu. yds 156,292 177,528 0 ate of Origin: 199 ning Capacities: 199 199 and Inspections Solid ts	wastes accertions 47,361 54,000 0 88 State of Origin Jan. 1, 1998 8 certified gate 9 certified gate Waste Mgt. Fee Last audited b Facility	tons/day 182 208 0 : N/A , and Jan. 1, 1 cu. yds. (tons) cu. yds. (tons) es paid in 1998 by Illinois EPA	gate cu/yds. 0 0 0 0 9999 0 3-12-96 LaSalle Co. Dept. of En EPA, Rockford Region Operator States Land Improveme	tons 0 0 0 o	% of total 0 0 0 (0) (0)
1996 1997 1998 1997 Sta Remai Audits Contac Owner States L Box 520	gate cu. yds 156,292 177,528 0 ate of Origin: 199 ning Capacities: 199 199 and Inspections Solid ts	wastes accertions 47,361 54,000 0 88 State of Origin Jan. 1, 1998 8 certified gate 9 certified gate Waste Mgt. Fee Last audited b Facility	tons/day 182 208 0 : N/A , and Jan. 1, 1 cu. yds. (tons) cu. yds. (tons) es paid in 1998 by Illinois EPA	gate cu/yds. 0 0 0 0 0 9999 0 0 \$0 3-12-96 LaSalle Co. Dept. of En EPA, Rockford Region Operator	tons 0 0 0 o o over the second of the second	% of total 0 0 0 (0) (0)

Winnebago Reclamation Service				
County	Winnebago			
Municipality	Rockford			
Location	8403 Lindenwood Road			
Location 🖀	815-874-4806			
Hours of operation	MonFri.: 6:30 a.m 3:30 p.m.; Sat.: 8 a.m 11 am			
Wastes accepted	Municipal, nonhazardous special			
Tipping fee	\$58 per ton			
Owner	Winnebago Reclamation Service Inc.			
Operator	Winnebago Reclamation Service Inc.			

Facility Facts	
Identification number	2018080001
Design capacity, airspace cu.yds.	21,012,300*
Total permitted landfill area, acres	235
Permitted disposal area, acres	43 (seeking local siting expansion to 70)
Highest permitted elevation, feet (msl)	865
Leachate monitoring stations	6
Groundwater monitoring wells	45
Methane collection system	Gas-to-energy
Years remaining, estimated by landfill	19
Date/year to open C date/year to close	4-30-72 - 2017

^{*}After approval for Phase 2 cell of 12.1 million cu yds in 2000.

Wastes Received: 1996, 1997, 1998

	TOTAL WASTES ACCEPTED			OUT OF STATE WASTES ACCEPTED		
	gate cu. yds	tons	tons/day	gate cu/yds.	tons	% of total
1996	998,640	302,618	1,164	0	0	0
1997	1,035,241	313,709	1,207	0	0	0
1998	1,283,676	388,993	1,496	0	0	0

1997 State of Origin: 1998 State of Origin: Illinois only

Remaining Capacities: Jan. 1, 1998, and Jan. 1, 1999

1998 certified gate cu. yds. (tons)	8,868,000	(2,687,000)
1999 certified gate cu. yds. (tons)	9,285,000	(2,814,000)

Audits and Inspections	
Solid Waste Mgt. Fees paid in 1998	\$203,683
Last audited by Illinois EPA	7-21-98
Facility inspected by	Illinois EPA, Rockford Regional Office

Contacts

Owner Operator

Winnebago Reclamation Service Inc.

8403 Lindenwood Road

Rockford, Ill. 61109

Winnebago Reclamation Service Inc.

8403 Lindenwood Road

Rockford, Ill. 61109

2 815-874-4806 **2** 815-874-4806 **2** 815-874-4806

County	Carroll
Municipality	Lanark
Location	Route 64 & Shannon Road
Location 🖀	815-938-3602
Hours of operation	Mon Fri.: 7 a.m 3:30 p.m.
Wastes accepted	Municipal, recyclables
Tipping fee	\$40/ton
Owner	Moring Disposal Inc.
Operator	MDI Environmental Systems

Facility Facts

Identification number	0150100001
Opened, year	1994
Facility acreage	5

Wastes Received: 1996, 1997, 1998

	Tons per year	Tons per day (average)
1996	21,000	81
1997	21,000	81
1998	24,000	90

Inspections

Facility inspected by Illinois EPA, Rockford Regional Office

Contacts

Owner

Moring Disposal Inc. 306 E. Main

Forreston, Ill. 61030

2 815-938-3602

Operator

MDI Environmental Systems

P. O. Box 158

Forreston, Ill. 61030 **2** 815-493-6331

Mendota Solid Waste Transfer Station

County	LaSalle
Municipality	Mendota
Location	First Avenue, behind fairgrounds
Location 2	815-539-7459
Hours of operation	Mon Sat.: 6 a.m 4:30 p.m.
Wastes accepted	Municipal**
Tipping fee	N/A
Owner	City of Mendota
Operator	Waste Management of Illinois Inc.*

^{*}A subsidiary of USA Waste Services Inc./Waste Management Inc. Midwest; **City-generated wastes only.

Facility Facts

T1 1	0000550012
Identification number	0990550013
Opened, year	1991
Facility acreage	5

Wastes Received: 1996, 1997, 1998

	Tons per year	Tons per day (average)
1996	N/A	N/A
1997	N/A	N/A
1998	N/A	N/A

Inspections

Facility inspected by

LaSalle Co. Dept. of Environmental Services & Land Use and

Illinois EPA, Rockford Regional Office

Contacts

Owner Operator

City of Mendota Waste Management of Illinois Inc.*
607 Eighth Avenue 3033 Butterfield Road
Mendota, Ill. 61342 Oak Brook, Ill. 60521

815-539-7459 630-572-8800

^{*}A subsidiary of USA Waste Services Inc./Waste Management Inc. Midwest, 1001 Fannin, Suite 4000, Houston, Tex. 77002 * 713-512-6200

Montgomery Trucking (new)		
County	JoDaviess	
Municipality	Elizabeth	
Location	Route 20 West	
Location 🖀	815-777-0672	
Hours of operation	MonFri.: 8 a.m 3 p.m.; Sat.: 8 a.m11 a.m.	
Wastes accepted	Municipal, recyclables	
Tipping fee	N/A	
Owner	Montgomery Trucking	
Operator	Montgomery Trucking	

Facility Facts Identification number 0850155009 Opened, year 1997* Facility acreage 1.32

Wastes Received: 1996, 1997, 1998

	Tons per year	Tons per day (average)
1996	N/A	N/A
1997	N/A	N/A
1998	N/A	N/A

Inspections

Facility inspected by Illinois EPA, Rockford Regional Office

Operator

Contacts Owner

 Montgomery Trucking
 Montgomery Trucking

 929 Fulton St.
 929 Fulton St.

 Galena, Ill. 61036
 Galena, Ill. 61036

 ☎ 815-777-0672
 ☎ 815-777-0672

^{*}Permitted to open 7-24-97

Princeton Solid Waste Transfer Station		
County	Bureau	
Municipality	Princeton	
Location	101 Peggy Lane	
Location 🖀	815-875-1682	
Hours of operation	Mon Fri.: 7 a.m 3:30 p.m.; Sat.: 8 a.m noon	
Wastes accepted	Municipal, recyclables	
Tipping fee	\$40/ton	

City of Princeton

City of Princeton

Facility Facts		
	Identification number	0110850012
	Opened, year	1993
	Facility acrosso	5

Owner

Operator

Wastes Received: 1996, 1997, 1998		
	Tons per year	Tons per day (average)
1996	13,000	50
1997	13,000	50
1998	12,600	45

Inspections

Facility inspected by Illinois EPA, Rockford Regional Office

Contacts Owner

 Owner
 Operator

 City of Princeton
 City of Princeton

 2 S. Main St.
 2 S. Main St.

 Princeton, Ill. 61356
 Princeton, Ill. 61356

 ☎ 815-875-2631
 ☎ 815-875-2631

Savanna Solid Waste Transfer Station	
County	Carroll
Municipality	Savanna
Location	Chamber of Commerce Industrial Park, Portland Avenue
Location 🖀	815-273-2251
Hours of operation	Tue Wed.: 8 a.m 11:30 a.m.; Sat.: 8 a.m noon
Wastes accepted	Municipal, landscape waste, recyclables
Tipping fee	\$42.35/ton
Owner	City of Savanna
Operator	City of Savanna

Facility Facts		
	Identification number	0150250005
	Opened, year	1990
	Facility acreage	1

Wastes Received: 1996, 1997, 1998		
	Tons per year	Tons per day (average)
1996	1,232	8
1997	1,084	7
1998	1,125	9

Inspections

Facility inspected by Illinois EPA, Rockford Regional Office

Operator

Contacts Owner

 City of Savanna
 City of Savanna

 101 Main St.
 101 Main St.

 Savanna, Ill. 61074
 Savanna, Ill. 61074

 ☎ 815-273-2251
 ☎ 815-273-2251

Waste Management/Rockford Transfer Station

County	Winnebago
Municipality	Roscoe
Location	13125 N. Second St.
Location 2	414-251-4000
Hours of operation	Mon Sat.: 4:30 a.m 6 p.m.
Wastes accepted	Municipal, landscape waste
Tipping fee	N/A
Owner	Waste Management of Wisconsin Inc.*
Operator	Waste Management of Wisconsin Inc.*

^{*}A subsidiary of USA Waste Services Inc./Waste Management Inc. Midwest

Facility Facts

Identification number	2010400008
Opened, year	1984
Facility acreage	N/A

Wastes Received: 1996, 1997, 1998

	Tons per year	Tons per day (average)
1996	56,594	218
1997	55,572	218
1998	59,565	229

Inspections

Facility inspected by Illinois EPA, Rockford Regional Office

Contacts

OwnerOperatorWaste Management of Wisconsin Inc.*Waste Management of Wisconsin Inc.*West 124 North, 8925 Boundary Road13125 N. 2nd St.Menomonee Falls, Wis. 53051Roscoe, Ill. 61073☎ 414-251-4000☎ 815-389-6180

^{*}A subsidiary of USA Waste Services Inc./Waste Management Inc. Midwest, 1001 Fannin, Suite 4000, Houston, Tex. 77002 * 713-512-6200

Whiteside County Landfill #2 Transfer Station (closed)

County	Whiteside
Municipality	Morrison
Location	18525 Lincoln Road
Location 🖀	815-772-7308
Hours of operation	N/A**
Wastes accepted	Municipal
Tipping fee	N/A
Owner	Whiteside County
Operator	Waste Management of Illinois Inc.*

^{*}A subsidiary of USA Waste Services Inc./Waste Management Inc. Midwest; **Facility closed in August 1996.

Facility Facts

Identification number	1958140003
Opened, year	1983
Facility acreage	N/A

Wastes Received: 1996, 1997, 1998

	Tons per year	Tons per day (average)
1996	19,000	73
1997	N/A	N/A
1998	N/A	N/A

Inspections

Facility inspected by Illinois EPA, Rockford Regional Office

Contacts

Owner

Operator

Whiteside County 18819 Lincoln Road Morrison, Ill. 61270 8 815-772-7308 Waste Management of Illinois Inc.*

18525 Lincoln Road Morrison, Ill. 61270 **2**815-772-7308

*A subsidiary of USA Waste Services Inc./Waste Management Inc. Midwest, 1001 Fannin, Suite 4000, Houston, Tex. 77002 * 713-512-6200

DeKalb County Landfill Compost Facility

County	DeKalb	
Municipality	DeKalb	
Location	18370 Somonauk Road	
Location 🖀	815-758-6906	
Hours of operation	Mon Fri.: 7 a.m 3:30 pm.	
Wastes Accepted	Landscape Wastes	
Owner	Waste Management of Illinois Inc.*	
Operator	Waste Management of Illinois Inc.*	

^{*}A subsidiary of USA Waste Services Inc./Waste Management Inc. Midwest

Facility Facts		
	Identification number	0378020001
	Date/Year Open - Date/Year Closed	2-8-90 -
	Permit Expires	2-15-01
	Facility Inspected By	Illinois EPA, Rockford Regional Office

Landscape	Landscape Waste Received (cu. yds): 1997 & 1998		
	Grass	Leaves	Brush
	cu. yds.	cu. yds.	cu. yds.
1997	N/A	N/A	N/A
1998	N/A	N/A	N/A

Records did not itemize landscape waste components.

Total Landscape Waste Received (tons): 1997 & 1998

1997 tons per year	14,127
1998 tons per year	14,587

1998 Amounts Used/Sold (cubic yards)				
	Composted	Chipped/Shredded		
Land Reclamation	0	0		
Daily Landfill Cover	2,200	0		
Final Landfill Cover	0	0		
Landscaping	0	0		
Land Application at Agronomic Rates	0	0		
Other	13,171	0		
TOTAL	15,371	0		

General compost sold for gardening.

Contacts

Owner Operator

Waste Management of Illinois Inc.*Waste Management of Illinois Inc.*3033 Butterfield Road3033 Butterfield RoadOak Brook, Ill. 60521Oak Brook, Ill. 60521☎ 630-572-8800☎ 630-572-8800

*A subsidiary of USA Waste Services Inc./Waste Management Inc. Midwest, 1001 Fannin, Suite 4000, Houston, Tex. 77002 713-512-6200

Dixon/GROP Landfill #2 Compost Facility

County	Lee
Municipality	Dixon
Location	1279 N. Bataan Road
Location 🖀	815-288-4607
Hours of operation	N/A
Wastes Accepted	Grass, Leaves
Owner	City of Dixon
Operator	Allied Waste Industries of Illinois*

^{*}A subsidiary of Allied Waste Industries Inc.

Facility Facts		
	Identification number	1038010002
	Date/Year Open - Date/Year Closed	12-20-89 -
	Permit Expires	2-8-03
	Facility Inspected By	Illinois EPA, Rockford Regional Office

Landscape Waste Received (cu. yds): 1997 & 1998			
	Grass	Leaves	Brush
	cu. yds.	cu. yds.	cu. yds.
1997	442	468	0
1998	N/A	N/A	N/A

Total Landscape Waste Received (tons): 1997 & 1998 1997 tons per year 910 1998 tons per year 866

1998 Amounts Used/Sold (cubic yards)				
	Composted	Chipped/Shredded		
Land Reclamation	0	0		
Daily Landfill Cover	0	0		
Final Landfill Cover	0	0		
Landscaping	0	0		
Land Application at Agronomic Rates	0	0		
Other	0	0		
TOTAL	0	0		

Operator

Closed.

Contacts	
Owner	

City of Dixon Allied Waste Industries of Illinois*
121 W. Second St. 13701 S. Kostner Ave.
Dixon, Ill. 61021 Crestwood, Ill. 60445

☎ 815-288-1485 **☎** 708-824-3060

^{*}A subsidiary of Allied Waste Industries Inc., 15880 N. Greenway Hayden Loop, Suite 100, Scottsdale, Ariz. 05260 602-423-2946; Regional Office: 3837 W. 127th St., Alsip, Ill. 60803 708-824-3060

Freeport Municipal Landfill #4 Compost Facility		
County	Stephenson	
Municipality	Freeport	
Location 2133 S. Walnut Road		
Location 2	815-232-3821	
Hours of operation Mon Fri.: 7 a.m 3 p.m.		
Wastes Accepted Grass, Leaves, Brush		
Owner	City of Freeport	

City of Freeport

Facility Facts		
	Identification number	1770200015
	Date/Year Open - Date/Year Closed	3-23-90 -
	Permit Expires	11-28-03
	Facility Inspected By	Illinois EPA, Rockford Regional Office

Operator

Landsc	Landscape Waste Received (cu. yds): 1997 & 1998			
	Grass	Leaves	Brush	
	cu. yds.	cu. yds.	cu. yds.	
1997	671	749	1,275	
1998	2,122	276	9,885	

Total Landscape Waste Received (tons): 1997 & 1998 1997 tons per year 2,695 1998 tons per year 2,387

1998 Amounts Used/Sold (cubic yards)				
	Composted	Chipped/Shredded		
Land Reclamation	0	0		
Daily Landfill Cover	0	0		
Final Landfill Cover	0	0		
Landscaping	0	14,500		
Land Application at Agronomic Rates	0	0		
Other	0	0		
TOTAL	0	14,500		

Landscaping compost was given away.

С	0	nt	9	$^{\circ}$	ŀc
v	U	ш	æ	v	ക

Owner Operator

 City of Freeport
 City of Freeport

 230 W. Stephenson St.
 230 W. Stephenson St.

 Freeport, Ill. 61032
 Freeport, Ill. 61032

 ☎ 815-235-8204
 ☎ 815-235-8204

Peru Municipal Landfill #2 Compost Facility		
County	LaSalle	
Municipality	Peru	
Location	Route 251& Ben Samek Road	
Location 🖀	N/A	
Hours of operation	Mon Fri.: 7 a.m 4 p.m.	
Wastes Accepted Grass, Leaves, Brush		
Owner	City of Peru	
Operator	City of Peru	

Facility Facts		
	Identification number	0990850002
	Date/Year Open - Date/Year Closed	6-1-90 -
	Permit Expires	4-1-03
	Facility Inspected By	LaSalle Co. Dept. of Environmental Services & Land Use &
		Illinois EPA, Rockford Regional Office

Landscap	Landscape Waste Received (cu. yds): 1997 & 1998				
	Grass	Leaves	Brush		
	cu. yds.	cu. yds.	cu. yds.		
1997	1,586	793	931		
1998	1,610	805	562		

Total Landscape Waste Received (tons): 1997 & 1998			
1997 tons per year	933		
1998 tons per year	945		

1998 Amounts Used/Sold (cubic yards)		
	Composted	Chipped/Shredded
Land Reclamation	0	0
Daily Landfill Cover	0	0
Final Landfill Cover	200	0
Landscaping	750	450
Land Application at Agronomic Rates	0	0
Other	0	0
TOTAL	950	0

Contacts Owner Operator City of Peru City of Peru 706 Putnam St. 706 Putnam St. Peru, Ill. 61354 Peru, Ill. 61354 ☎ 815-223-2962 ☎ 815-223-2962

Rockford Composting Facility

County	Winnebago
Municipality	Cherry Valley
Location	6200 Baxter Road
Location 🕿	815-967-6737
Hours of operation	Mon Sat.: 8 a.m 3 p.m.
Wastes Accepted	Grass, Leaves, Brush
Owner	City of Rockford, Public Works*
Operator	Alliance Waste Systems

*New owner after 12-31-99 will be Rock River Disposal, 1218 Shappert Dr. Machesney Park, Ill. 61115

Facility Inspected By

Facility Facts		
	Identification number	2010301128
	Date/Year Open - Date/Year Closed	10-26-89 -
	Permit Expires	12-31-99

 Landscape Waste Received (cu. yds): 1997 & 1998

 Grass
 Leaves
 Brush

 cu. yds.
 cu. yds.
 cu. yds.

 1997
 40%
 50%
 10%

 1998
 N/A
 N/A
 N/A

Illinois EPA, Rockford Regional Office

Records did not itemize landscape waste components.

Total Landscape Waste Received (tons): 1997 & 1998

1997 tons per year	23,645
1998 tons per year	15,834*

*An additional 2,164 tons of landscape waste was not from Rockford.

1998 Amounts Used/Sold (cubic yards)

1770 Amounts Osca/Sola (cubic yaras)		
	Composted	Chipped/Shredded
Land Reclamation	0	0
Daily Landfill Cover	0	0
Final Landfill Cover	0	0
Landscaping	8,496	0
Land Application at Agronomic Rates	0	0
Other	21	0
TOTAL	8,517	0

Contacts

Owner Operator

City of Rockford, Public Works*

425 E. State St.

Rockford, Ill. 61104

815-987-5570

Alliance Waste Systems
4002 S. Main St.

Rockford, Ill. 61102

*New owner after 12-31-99, will be Rock River Dispoal, 1218 Shappert Dr., Machesney Park, Ill. 61115

South Meridian Composting		
County	Winnebago	
Municipality	Rockford	
Location	1800 S. Meridian Road	
Location 2	815-962-5919	
Hours of operation	Mon Fri.: 6 a.m 5 p.m.; Sat. 6 a.m 2 p.m.	
Wastes Accepted	Grass, Leaves, Brush	
Owner	North Rockford Investment	
Operator	Meridian Compost Corporation	

Facility Facts		
	Identification number	2010300109
	Date/Year Open - Date/Year Closed	10-28-92 -
	Permit Expires	10-31-02
	Facility Inspected By	Illinois EPA, Rockford Regional Office

Landscape Waste Received (cu. yds): 1997 & 1998				
	Grass	Leaves	Brush	
	cu. yds.	cu. yds.	cu. yds.	
1997	10,200	3,050	1,408	
1998	17,333	15,000	4,000	

Total Landscape Waste Received (tons): 1997 & 1998 1997 tons per year 4,901 1998 tons per year 8,800

1998 Amounts Used/Sold (cubic yards)		
	Composted	Chipped/Shredded
Land Reclamation	0	0
Daily Landfill Cover	0	0
Final Landfill Cover	0	0
Landscaping	705	0
Land Application at Agronomic Rates	0	0
Other	0	0
TOTAL	705	0

Rockford, Ill. 61102

2 815-962-5919

Contacts Owner Operator North Rockford Investment Box 1171 Meridian Compost Corporation 1800 S. Meridian Road

Rockford, Ill. 61105

2 815-378-0967

States Land Improvement LSW Processing				
County	LaSalle			
Municipality	Ottawa			
Location	North Koening Road			
Location 2	815-434-1808			

Hours of operation	Mon - Fri.: 6:30 a.m 3:30 p.m.
Wastes Accepted	Grass, Leaves, Brush
Owner	States Land Improvement Corp.
Operator	States Land Improvement Corp.

Facility Facts		
	Identification number	0990800040
	Date/Year Open - Date/Year Closed	6-8-90 -
	Permit Expires	2-22-03
	Facility Inspected By	LaSalle Co. Dept. of Environmental Services & Land Use &
		Illinois EPA, Rockford Regional Office

Landsca	pe Waste Received (cu. yds): 1997	& 1998	
	Grass	Leaves	Brush
	cu. yds.	cu. yds.	cu. yds.
1997	1,200	1,200	783
1998	1,100	900	452

Total Landscape Waste Received (tons): 1997 & 1998				
1997 tons per year	785			
1998 tons per year	778			

1998 Amounts Used/Sold (cubic yards)		
	Composted	Chipped/Shredded
Land Reclamation	0	0
Daily Landfill Cover	0	0
Final Landfill Cover	3,000	0
Landscaping	0	0
Land Application at Agronomic Rates	0	0
Other	0	0
TOTAL	3,000	0

Contacts Owner Operator

States Land Improvement Corp.

Box 520


Box 520

Box 520

Box 520

Ottawa, Ill. 61350-0520 Ottawa, Ill. 61350-0520 **2** 815-434-1808

Landfills **Transfer Stations Compost Facilities Incinerator**

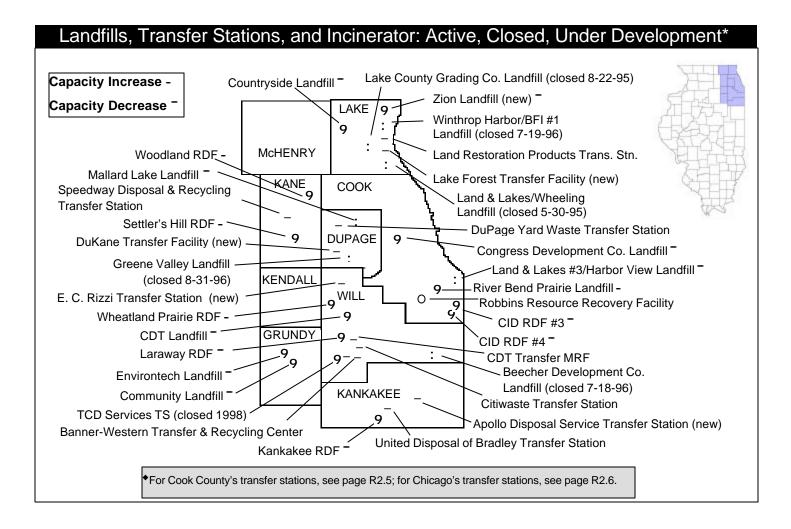


VEN THOUGH THE VOLUME OF SOLID WASTES BURIED IN REGION Two dipped nearly 20 percent from the previous year, landfilling remained significant in metropolitan Chicago in 1998: The region's 17 landfills received 16.0 million gate cubic yards of wastes (about 4.8 million tons) — which amounted to more than a third of all wastes landfilled in Illinois that year.

An additional 461,960 tons of waste was received at the Robbins Resource Recovery Facility in suburban Chicago in 1998, a 14 percent increase from 1997. This site was permitted to operate on June 2, 1997.

Significantly, 75 percent of these wastes were deposited in six landfills in Region Two. But look at what happened to two of the top three high volume facilities: Land & Lakes #3/Harbor View (Chicago) and Mallard Lake Landfill (Hanover Park) closed October 16, 1998 and March 9, 1999, respectively.

DuPage County waste handled at Mallard Lake Landfill might be managed by a new transfer station, DuKane, on the DuPage and Kane county border, which received an operating permit on March 10, 1999.



Accurate reflections of available capacity occur only once a year, when landfills take their Illinois EPA required "capacity snapshot" each New Year's Day.

On Jan. 1, 1998, Region Two had 108.4 million gate cubic yards of available landfill space. By Jan. 1, 1999, that capacity had jumped one percent to 109.4 million gate cubic yards.

Half the landfills after 2000

Returning to the subject of near term landfill closings, four facilities plan to shut their gates by the end of 2000. When they do, their combined capacity (1.7 million gate cubic yards as of Jan. 1, 1999) will be lost.

The region will operate with fewer landfills in the years ahead. It appears that as few as eleven landfills may remain open after 2000.

Landfills: Was	tes Accept	ed 1998	; Remain	ing C	apacities	Jan. 1	, 1999	
	•		Was	tes	Capa	citv	Disp. Area	Close
	Municipality	County	Cu. Yds.	Rank ¹	Cu. Yds.	Rank ²	Acres	Year
INACTIVE Beecher Devel. Co. 3	Beecher	Will	0	N/A	1,611,000	N/A	143	1996
CDT Landfill	Joliet	Will	507,000	25	86,000	56	50	1999
CID RDF #3	Calumet City	Cook	194,718	43	1,066,000	47	173	2003
CID RDF #4	Calumet City	Cook	49,946	54	970,000	49	13	2018
Community Landfill	Morris	Grundy	248,125	38	1,367,000	43	95	2005
Congress Development Co. LF	Hillside	Cook	842,646	18	1,052,000	48	55	2000
Countryside Landfill	Grayslake	Lake	1,382,555	7	24,062,000	7	153	2017
Environtech Landfill	Morris	Grundy	433,093	28	9,737,000	22	78	2021
CLOSED Greene Valley Landfill	Naperville	DuPage	0	N/A	0	N/A	198	1996
Kankakee RDF	Chebanse	Kankakee	288,212	36	2,702,000	36	55	2007
CLOSED Lake County Grading	Libertyville	Lake	0	N/A	0	N/A	N/A	1996
CLOSED L & L #3/Harbor View-4	Chicago	Cook	2,098,965	5	0	N/A	69	1998
Laraway RDF	Elwood	Will	221,879	41	740,000	51	N/A	2002
CLOSED Mallard Lake Landfill ⁵	Hanover Park	DuPage	3,152,203	3	536,000	53	230	1999
River Bend Prairie Landfil □ 6	Dolton	Cook	297,172	35	12,851,000	17	55	2016
Settler's Hill RDF	Batavia	Kane	3,050,916	4	22,517,000	11	197	2006
Wheatland Prairie RDF	Plainfield	Will	1,008,693	13	2,808,000	35	70	2001
CLOSED Winthrop Harbor	Zion	Lake	0	N/A	0	N/A	10	1997
Woodland RDF	South Elgin	Kane	1,267,663	10	4,504,000	30	103	2002
NEW Zion Landfill ⁷	Zion	Lake	964,685	15	22,732,000	10	N/A	2014
Totals			16,008,471		109,341,000			

Eight landfills accepted out-of-state wastes during 1998 totalling 154,689 cubic yards, or 1% of the region's total.

¹Standing among 58 landfills that accepted wastes during 1998.

²Standing among 56 landfills that reported capacity as of Jan. 1, 1999.

³Facility ceased taking wastes in 1996, but continues to report capacity.

⁴Ceased accepting waste 10-16-98.

⁵Ceased accepting waste 3-9-99.

⁵11 million cu. yd. expansion granted 10-21-98, increasing landfill life to 2018.

⁷New facility opened 5-26-98.

Counties	9
Area (square miles)	5,109
Population (est.)	7,820,991
Landfill life expectancy	
Years remaining	6.8 -
Landfills	
Active in 1998	16
Closed in 1996	3
Closed in 1997	1
Closed in 1998	1
Closed in 1999	1
Opened in 1998	1
Open after 2001	11
Transfer Stations	
Active in 1998	50
Under development	1
in 1998	
Closed in 1998	1
New in 1997	5
New in 1998	3
Compost facilities	
Active in 1998	19
Closed in 1997	1
Closed in 1998	1
New in 1998	2

Total remaining capacity (from table on page R2.3) divided by total wastes accepted. Tells how long the region may be served by local landfills at current disposal rates, barring capacity adjustments, until capacity is depleted.

Zion Landfill opened in May 1998

The only new landfill in Region Two is Zion Landfill (ranking 10th in capacity), which opened in May 1998. This facility replaces, and even shares some acreage with, Winthrop Harbor/BFI #1, which closed in July 1996.

Solid waste transfer stations vital to Region Two

Region Two is home to 50 of the state's 75 transfer stations active in 1998. Of this total, Cook County has 38 (with 16 in the city of Chicago); Will County has five; DuPage, Lake and Kankakee counties each have two; Kane County has one.

Transfer stations consolidate locally collected wastes for efficient shipment to distant landfills. Some transfer stations separate and remove recyclables from the municipal waste stream. Transfer stations handling landscape waste over 24 hours were also added to the report.

In 1998, Region Two's transfer stations handled more than six million tons of wastes, which was 1.2 million tons more than the total wastes entering the region's landfills that year.

Compost Facilities	es: Wastes	Accepted	1998
	Municipality	County	Tons
CDT Landfill	Joliet	Will	30,458
Chicago Botanic Garden	Glencoe	Cook	1,431
CID RDF #4 ¹	Chicago	Cook	3,916
Crystal Lake Composting	Crystal Lake	McHenry	2,759
DK-Lake Bluff	Lake Bluff	Lake	2,143
Elgin Compost Facility	Elgin	Kane	2,738
Environtech	Morris	Grundy	0
Green Organics Inc.3	Bristol	Kendall	20,731
Hazel Crest Composting	Hazel Crest	Cook	2,909
James Park Leaf Compost	Evanston	Cook	1,939
Lake Bluff Municipal #2	Lake Bluff	Lake	744
Lake Forest Recycling	Lake Forest	Lake	5,245
Land & Lakes #2 Landfill	Chicago	Cook	2,743
Land & Lakes/Wheeling	Deerfield	Lake	32,560
Land & Lakes/Willow Ranch	Romeoville	Will	6,218
LDK Compost	Lake Bluff	Lake	11,716
Meadowview Yard Waste 4	Grayslake	Lake	0
Starlight Drive-in ⁵	Kankakee	Kankakee	22
Thelen Sand & Gravel	Antioch	McHenry	34,244
Willow Ranch Composting	Romeoville	Will	9,326
Winnetka Municipal Compost	Winnetka	Cook	3,660
Total			175,502

¹New, opened on 7-21-98

²Closed in 1997

³Formerly Scotts Composting Inc.

⁴Closed on 3-20-98

⁵New, opened on 3-18-98

The region's transfer stations are noted in the maps on pages R2.2, R2.5 and R2.6, and in the table on page R2.7.

Some Region Two transfer stations handled more waste than the state's busiest landfills.

The top six transfer stations within Chicago's city limits each processed over 300,000 tons resulting in a total waste transfer of over two million tons.

Greater than 175,000 tons of landscape wastes composted

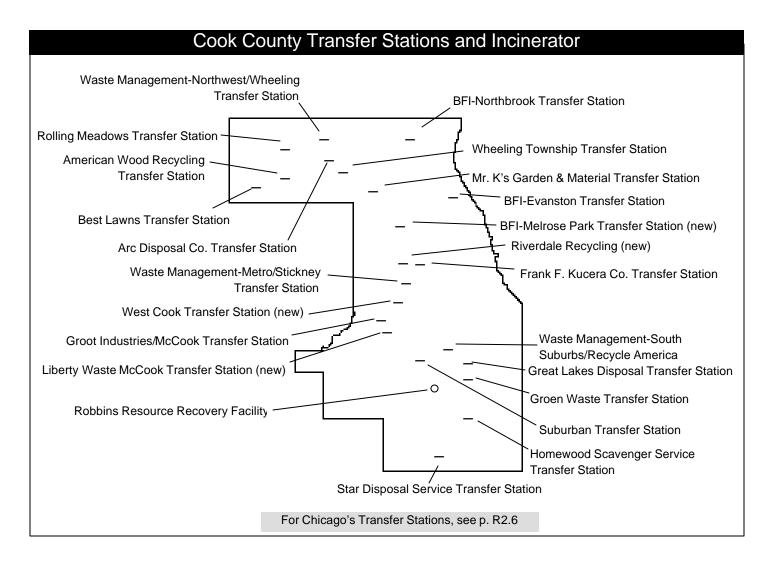
Nineteen composting facilities handled more than 175,000 tons of landscape wastes in 1998. This tonnage is equivalent to one percent of total wastes disposed in the region.

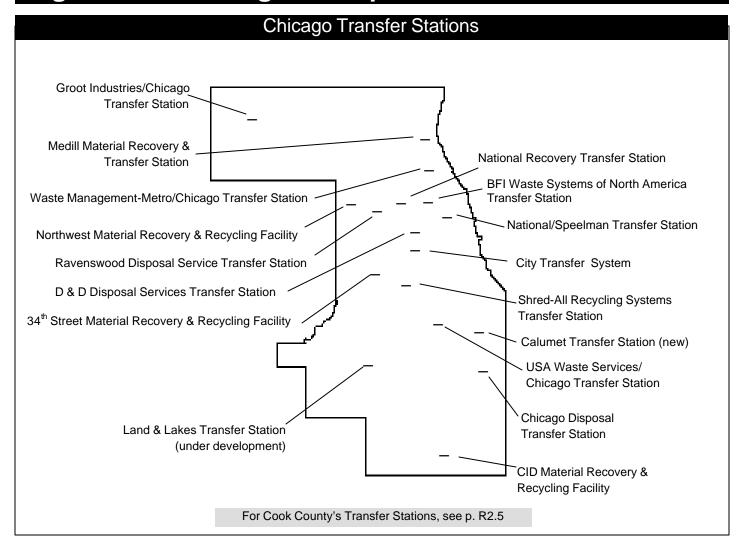
Questions and Complaints

Illinois EPA Region Two field office personnel investigate reports of suspected illegal waste disposal, and inspect the region's landfills, transfer stations and compost facilities, except in **DuPage**, **Kankakee**, **Lake**, **McHenry and Will counties and the city of Chicago**, where joint responsibility has been delegated to local authorities.

Questions or complaints concerning pollution control facilities, open dumping or other incidents should be directed to the office having jurisdiction over the site:

Continued on page R2.7





Six agencies hold delegation agreements

The Illinois EPA has delegated inspection authority to the following agencies in Region Two:

- DuPage County Solid Waste Department
- Kankakee County Health Department
- Lake County Health Department
- McHenry County Health Department
- Will County Land Use Dept., Waste Services Division
- Chicago Department of Environment

Delegation agreements authorize these agencies to conduct many of the duties that would otherwise have to be performed by the Illinois EPA field office: investigating and enforcing suspected violations of land pollution laws and regulations and reports of open dumping, and inspecting landfills, transfer stations and compost facilities permitted through the Agency's Bureau of Land. (Inspections also include industrial landfills, or monofills, and landfills that closed prior to 1996; these facilities are not included in this report.) DuPage County

contains two landfills (two closed) and two transfer stations. Kankakee County has one active landfill, two transfer stations and one new compost facility, the Starlight Drive-In.

Transfer Station	a: Maataa Ha	andlad 10	000
Transfer Stations	s. wastes na	andled is	190
	Municipality	County	Tons
34th Street Material Recov.	Chicago	Cook	334,431
American Wood Recyc.	Hoffman Estates	Cook	21,000
Apollo Disposal Service	Momence	Kankakee	18,400
Arc Disposal Co.	Mt. Prospect	Cook	266,250
Banner-Western	Rockdale	Will	72,800
Best Lawns	Streamwood	Cook	658
BFI - Evanston	Evanston	Cook	195,000
BFI - Melrose Park	Melrose Park	Cook	250,000
BFI - Northbrook	Northbrook	Cook	191,000
BFI Waste Systems	Chicago	Cook	215,500
Calumet Transfer Station	Chicago	Cook	22,106
CDT Transfer MRF	Joliet	Will	N/A
Chicago Disposal	Chicago	Cook	119,600
CID Mat'l. Recovery	Chicago	Cook	240,483
Citiwaste	Joliet	Will	34,580
City Transfer Systems	Chicago	Cook	70,000
D & D Disposal Service	Chicago	Cook	313,200
DuKane Transfer	West Chicago	DuPage	N/A
DuPage Yard Waste	West Chicago	DuPage	25,000
E.C. Rizzi & Assoc.	Bolingbrook	Will	N/A
Frank F. Kucera Co.	Cicero	Cook	75,000
Great Lakes Disposal	Blue Island	Cook	N/A
Groen Waste	Blue Island	Cook	N/A
Groot Industries/Chicago	Chicago	Cook	352,824
Groot Industries/McCook	McCook	Cook	N/A
Homewood Scavenger	East Hazel Crest	Cook	103,480
Lake Forest Transfer Facility Land Restoration Products	Lake Forest Lake Bluff	Lake Lake	N/A
	McCook	Cook	3,500
Liberty Waste/McCook Medill Mat'l. Recovery	Chicago	Cook	197,000 243,000
Mr. K's Garden & Mat'l.	Park Ridge	Cook	243,000 N/A
National Recovery	Chicago	Cook	273,840
National/Speelman	Chicago	Cook	105,363
Northwest Material Recov.	Chicago	Cook	N/A
Ravenswood Disposal	Chicago	Cook	N/A
Riverdale Recycling	Riverdale	Cook	N/A
Rolling Meadows	Rolling Meadows	Cook	N/A
Shred-All Recycling	Chicago	Cook	338,000
Speedway Disposal	Elburn	Kane	91,000
Star Disposal Service	Park Forest	Cook	94,120
Suburban	Crestwood	Cook	N/A
TCD Services	Wilmington	Will	N/A
United Disposal of Bradley	Bradley	Kankakee	N/A
USA Waste Services/Chicago	Chicago	Cook	195,750
Waste MgtMetro/Chicago	Chicago	Cook	338,472
Waste MgtMetro/Stickney	Stickney	Cook	452,582
Waste MgtNW/Wheeling	Wheeling	Cook	275,000
Waste MgtSouth Suburbs	Alsip	Cook	131,893
West Cook	Forest View	Cook	113,760
Wheeling Township	Glenview	Cook	266,079
Total			6,040,671

Questions and Complaints

Continued from page R2.5

Illinois EPA 1701 First Ave. Maywood, III. 60153 Phone: 708-338-7900 Fax: 708-338-7752

Chicago Department of Environment 30 N. LaSalle Blvd., 25th Floor Chicago, III. 60602

Phone: 312-744-7235

Fax: 312-744-5272 or 312-744-6451

DuPage County Solid Waste Div. 421 N. County Farm Road Wheaton, III, 60187

Phone: 630-682-7373 Fax: 630-682-7374

Kankakee County Health Dept. 1115 Riverlane Drive **Bradley**, III. 60915

Phone: 815-937-7860 Fax: 815-937-3568

Lake County Health Department 3010 Grand Ave. Waukegan, III. 60085

Phone: 847-360-6742 Fax: 847-249-4972

McHenry County Health Department 2200 N. Seminary Ave., Route 47 N.

Woodstock, III. 60098 Phone: 815-334-4585 Fax: 815-338-7661

Will County Land Use Dept. Waste Services Division 313 N. Chicago St.

Joliet, III. 60432 Phone: 815-727-8834 Fax: 815-722-3410

Municipal Waste Management Plans

The Solid Waste Planning and Recycling Act required all Illinois counties and the city of Chicago to develop, adopt and implement 20-year municipal waste management plans.

Plans include programs and recommendations to achieve solid waste management goals, which typically include waste reduction, recycling, incineration and landfilling as program options.

The law requires each plan to include a program designed to recycle 15 percent of municipal wastes by the end of the third year of the program and 25 percent of municipal wastes by the end of the fifth year, depending upon the availability of markets.

Every five years each plan must identify changes in planning areas, evaluate progress in plan implementation and, if necessary, revise plan recommendations and goals. The county also has the option of updating its solid waste generation rate. The plan is then submitted to the Illinois EPA for review and comment.

Five year plan updates have been adopted by city of Chicago, DuPage, Grundy, Kane, Lake, McHenry and Will counties.

Questions concerning these plans and their availability should be directed to the appropriate local administrators listed in Appendix K.

Details concerning Region Two landfills, transfer stations, and compost facilities follow on pages R2.9 through R2.100.

Lake County has two active and three closed landfills, one landscape waste transfer station, and seven compost facilities. McHenry County contains four compost facilities — two open and two closed. Will County has two active landfills, two inactive landfills, three active transfer stations, and two compost facilities. Chicago Department of Environment is responsible for inspecting one active and several closed landfills, and 16 transfer stations. The Agency's Maywood office inspects the hazardous waste landfill, CID RDF #4.

Recycling rates ranged from 16 to 42 percent

The Agency does not regulate recycling; however, it does survey recycling coordinators statewide. Coordinators in Region Two reported recycling rates ranging from 16 to 42 percent, giving the region an average recycling rate of 29 percent.

Four counties (Grundy, Kane, Kendall, and McHenry) have passed ordinances in support of recycling in residential and/or commercial sectors. In Cook County, Chicago and West Cook County Solid Waste Agency have passed similar ordinances in support of recycling.

Municipal Wastes Recycled						
Estimated Population <u>Waste Generated</u> <u>Waste Recycled</u> County as of 7-1-98 Tons PCD Tons Perce						
Cook (subtotal)	5,080,339	6,323,991		1,745,370		
Cook	620,000	678,900	6	175,400	26	
Cook (Chicago) ^{1&2} Cook (SSMMA)	2,692,071 537,215	3,720,819 281,809	8.2 1.9	1,060,206 59,313	29 21	
Cook (SWANCC)	714,053	1,038,607	8	289,273	28	
Cook (WCCSWA) 1 DuPage	517,000 870,378	603,856 926,895	6.4 5.8	161,178 238,214	27 26	
Grundy ¹	36,253	42,570	6.5	13,462	32	
Kane ¹⁸²	380,801	582,960	6.9	243,582	42	
Kankakee	102,107	126,715	6.8	34,377	24	
Kendall ¹	49,856	49,284	5.7	10,842	22	
Lake	605,116	824,940	7.5	336,834	41	
McHenry ¹	236,952	245,485	5.8	60,226	25	
Will	459,189	435,438	5.2	70,665	16	
Totals	7,820,991	9,558,278	6.7	2,753,572	29% ³	

¹Has residential recycling ordinance.

²Has commercial recycling ordinance.

³Regional average.

Beecher Development Co. Landfill (inactive)			
County	Will		
Municipality	Beecher		
Location	1055 W. Goodenow Road		
Location 🖀	708-946-2554		
Hours of operation	N/A		
Wastes accepted	Municipal, nonhazardous special, C & D debris		
Tipping fee	N/A		
Owner	Beecher Development Co.		
Operator	John Sexton Contractors Co.		

Facility Facts	
Identification number	1978010001
Design capacity, airspace cu.yds.	N/A
Total permitted landfill area, acres	183
Permitted disposal area, acres	143
Highest permitted elevation, feet (msl)	780
Leachate monitoring stations	2
Groundwater monitoring wells	25
Methane collection system	Gas-to-energy (under construction)
Years remaining, estimated by landfill	0
Date/year to open C date/year to close	12-31-72 - 7-18-96

Wastes Received: 1996, 1997, 1998

	TOTAL WASTES ACCEPTED		OUT OF STATE WASTES ACCEPTED			
	gate cu. yds	tons	tons/day	gate cu/yds.	tons	% of total
1996	539,395	163,453	629	7,819	2,369	1
1997	0	0	0	0	0	0
1998	0	0	0	0	0	0

1997 State of Origin: N/A 1998 State of Origin: N/A

Remaining Capacities: Jan. 1, 1998, and Jan. 1, 1999

1998 certified gate cu. yds. (tons)	1,611,000*	(488,000)
1999 certified gate cu. vds. (tons)	1.611.000*	(488,000)

*Site continues to report capacity, although not accepting any waste since 7-18-96.

Audits and Inspections	
Solid Waste Mgt. Fees paid in 1998	\$0
Last audited by Illinois EPA	N/A
Facility inspected by	Will County Waste Services Division & Ill. EPA, Maywood
	Reg. Office

Contacts

Owner

Operator Beecher Development Co. John Sexton Contractors Co. 1815 S. Wolf Road 1815 S. Wolf Road Hillside, Ill. 60162 Hillside, Ill. 60162 **2** 708-449-1250 **2** 708-449-1250

CDT	Landfill					
			County	Will		
		1	Municipality	Joliet		
			Location	2851 Mound Road		
			Location 🕿	815-741-0736		
		Hours	of operation	MonFri.: 6 a.m 4 p	o.m.; Sat.: 6 a.	m noon
		Wa	stes accepted	Municipal, nonhazardo	ous special	
			Tipping fee	\$11.85 per cubic yard		
			Owner	CDT Landfill Corp.		
			Operator	CDT Landfill Corp.		
D:1:4	E4					
aciii	y Facts	T.1	ntion number	1070170006		
	<u> </u>			1978170006 N/A		
		esign capacity, airs		55		
	1018	Permitted dispose	·	50		
	Higheet	permitted elevation		641		
	mgnest	Leachate monito		9		
		Groundwater mon		32		
		Methane colle		Gas-to-energy		
	Years re			0.5		
Years remaining, estimated by landfill Date/year to open C date/year to close						
	Date/ve	ar to open C date/	vear to close	8-31-84 - 5-99		
	Date/ye	ar to open C date/	year to close	8-31-84 - 5-99		
Waste	Date/ye		year to close	8-31-84 - 5-99		
Waste	s Received: 19				ATE WASTE	CS ACCEPTED_
Waste	s Received: 19	96, 1997, 1998			ATE WASTE	S ACCEPTED % of total
	s Received: 19	96, 1997, 1998 L WASTES ACCE	PTED	OUT OF ST		
1996	s Received: 19 TOTAL gate cu. yds	96, 1997, 1998 L WASTES ACCEI tons	PTED tons/day	OUT OF ST gate cu/yds.	tons	% of total
1996 1997 1998	TOTAL gate cu. yds 764,000 625,000 507,000	96, 1997, 1998 L WASTES ACCE tons 231,515 189,394 153,636	PTED tons/day 890 728 591	OUT OF ST gate cu/yds. 0 0 0	tons 0	% of total
1996 1997 1998 1997 Sta	TOTAL gate cu. yds 764,000 625,000 507,000 ate of Origin: N/A	96, 1997, 1998 L WASTES ACCE tons 231,515 189,394 153,636 1998 State of Ori	tons/day 890 728 591 igin: Illinois only	OUT OF ST gate cu/yds. 0 0 0	tons 0 0	% of total 0 0
1996 1997 1998 1997 Sta	TOTAL gate cu. yds 764,000 625,000 507,000 ate of Origin: N/A	96, 1997, 1998 L WASTES ACCE tons 231,515 189,394 153,636	tons/day 890 728 591 igin: Illinois only	OUT OF ST gate cu/yds. 0 0 0	tons 0 0	% of total 0 0
1996 1997 1998 1997 Sta	TOTAL gate cu. yds 764,000 625,000 507,000 ate of Origin: N/A ning Capacities	96, 1997, 1998 L WASTES ACCE tons 231,515 189,394 153,636 1998 State of Ori	tons/day 890 728 591 igin: Illinois only and Jan. 1, 1	OUT OF ST gate cu/yds. 0 0 0	tons 0 0	% of total 0 0
1996 1997 1998 1997 Sta	TOTAI gate cu. yds 764,000 625,000 507,000 ate of Origin: N/A ning Capacities	96, 1997, 1998 LWASTES ACCE tons 231,515 189,394 153,636 1998 State of Ori S: Jan. 1, 1998,	tons/day 890 728 591 igin: Illinois onl and Jan. 1, 1	OUT OF ST gate cu/yds. 0 0 0	tons 0 0	% of total 0 0 0
1996 1997 1998 1997 Sta Remai	TOTAL gate cu. yds 764,000 625,000 507,000 ate of Origin: N/A ning Capacities	96, 1997, 1998 L WASTES ACCE tons 231,515 189,394 153,636 1998 State of Ori S: Jan. 1, 1998,	tons/day 890 728 591 igin: Illinois onl and Jan. 1, 1	OUT OF ST gate cu/yds. 0 0 0 0 y 999	tons 0 0	% of total 0 0 0 (164,000)
1996 1997 1998 1997 Sta Remai	TOTAL gate cu. yds 764,000 625,000 507,000 ate of Origin: N/A ning Capacities 19 19 and Inspections	96, 1997, 1998 L WASTES ACCE tons 231,515 189,394 153,636 1998 State of Ori S: Jan. 1, 1998, 998 certified gate c	tons/day 890 728 591 igin: Illinois only and Jan. 1, 1 tu. yds. (tons) u. yds. (tons)	OUT OF ST gate cu/yds. 0 0 0 0 y (999) 540,000 86,000	tons 0 0	% of total 0 0 0 (164,000)
1996 1997 1998 1997 Sta Remai	TOTAL gate cu. yds 764,000 625,000 507,000 ate of Origin: N/A ning Capacities 19 19 and Inspections	96, 1997, 1998 L WASTES ACCEI tons 231,515 189,394 153,636 1998 State of Ori S: Jan. 1, 1998, 998 certified gate co 999 certified gate co 1999 certified gate co 1999 description gate co 19	tons/day 890 728 591 igin: Illinois only and Jan. 1, 1 u. yds. (tons) u. yds. (tons)	OUT OF ST gate cu/yds. 0 0 0 y 9999 540,000 86,000	tons 0 0	% of total 0 0 0 (164,000)
1996 1997 1998 1997 Sta Remai	TOTAL gate cu. yds 764,000 625,000 507,000 ate of Origin: N/A ning Capacities 19 19 and Inspections	96, 1997, 1998 L WASTES ACCE tons 231,515 189,394 153,636 1998 State of Ori S: Jan. 1, 1998, 998 certified gate co 999 certified gate co d Waste Mgt. Fees Last audited by	tons/day 890 728 591 igin: Illinois only and Jan. 1, 1 u. yds. (tons) u. yds. (tons)	OUT OF ST gate cu/yds. 0 0 0 y 1999 540,000 86,000	tons 0 0 0 0	% of total 0 0 0 (164,000) (26,000)
1996 1997 1998 1997 Sta Remai	TOTAL gate cu. yds 764,000 625,000 507,000 ate of Origin: N/A ning Capacities 19 19 and Inspections	96, 1997, 1998 L WASTES ACCE tons 231,515 189,394 153,636 1998 State of Ori S: Jan. 1, 1998, 998 certified gate co 999 certified gate co d Waste Mgt. Fees Last audited by	tons/day 890 728 591 igin: Illinois only and Jan. 1, 1 u. yds. (tons) u. yds. (tons)	OUT OF ST gate cu/yds. 0 0 0 y 9999 540,000 86,000 \$147,441 2-10-98 Will County Waste Se	tons 0 0 0 0	% of total 0 0 0 (164,000)
1996 1997 1998 1997 Sta Remai	TOTAL gate cu. yds 764,000 625,000 507,000 ate of Origin: N/A ning Capacities 19 19 and Inspections	96, 1997, 1998 L WASTES ACCE tons 231,515 189,394 153,636 1998 State of Ori S: Jan. 1, 1998, 998 certified gate co 999 certified gate co d Waste Mgt. Fees Last audited by	tons/day 890 728 591 igin: Illinois only and Jan. 1, 1 u. yds. (tons) u. yds. (tons)	OUT OF ST gate cu/yds. 0 0 0 y 1999 540,000 86,000	tons 0 0 0 0	% of total 0 0 0 (164,000) (26,000)
1996 1997 1998 1997 Sta Remai	TOTAL gate cu. yds 764,000 625,000 507,000 ate of Origin: N/A ning Capacities 19 and Inspections Solid	96, 1997, 1998 L WASTES ACCE tons 231,515 189,394 153,636 1998 State of Ori S: Jan. 1, 1998, 998 certified gate co 999 certified gate co d Waste Mgt. Fees Last audited by	tons/day 890 728 591 igin: Illinois only and Jan. 1, 1 u. yds. (tons) u. yds. (tons)	OUT OF ST gate cu/yds. 0 0 0 y 9999 540,000 86,000 \$147,441 2-10-98 Will County Waste Se	tons 0 0 0 0	% of total 0 0 0 (164,000) (26,000)
1996 1997 1998 1997 Sta Remai	TOTAL gate cu. yds 764,000 625,000 507,000 ate of Origin: N/A ning Capacities 19 and Inspections Solid	96, 1997, 1998 L WASTES ACCE tons 231,515 189,394 153,636 1998 State of Ori S: Jan. 1, 1998, 998 certified gate co 999 certified gate co d Waste Mgt. Fees Last audited by	tons/day 890 728 591 igin: Illinois only and Jan. 1, 1 u. yds. (tons) u. yds. (tons)	OUT OF ST gate cu/yds. 0 0 0 y 9999 540,000 86,000 \$147,441 2-10-98 Will County Waste Se	tons 0 0 0 0	% of total 0 0 0 (164,000) (26,000)
1996 1997 1998 1997 Sta Remai Audits	TOTAI gate cu. yds 764,000 625,000 507,000 ate of Origin: N/A ning Capacities 19 and Inspections Solid	96, 1997, 1998 L WASTES ACCE tons 231,515 189,394 153,636 1998 State of Ori S: Jan. 1, 1998, 998 certified gate co 999 certified gate co d Waste Mgt. Fees Last audited by	tons/day 890 728 591 igin: Illinois only and Jan. 1, 1 u. yds. (tons) u. yds. (tons)	OUT OF ST gate cu/yds. 0 0 0 y 9999 540,000 86,000 \$147,441 2-10-98 Will County Waste Se Reg. Office	tons 0 0 0 0	% of total 0 0 0 (164,000) (26,000)
1996 1997 1998 1997 Sta Remai Audits Contac Owner CDT La	TOTAL gate cu. yds 764,000 625,000 507,000 ate of Origin: N/A ning Capacities 19 and Inspections Solid	96, 1997, 1998 L WASTES ACCE tons 231,515 189,394 153,636 1998 State of Ori S: Jan. 1, 1998, 998 certified gate co 999 certified gate co d Waste Mgt. Fees Last audited by	tons/day 890 728 591 igin: Illinois only and Jan. 1, 1 u. yds. (tons) u. yds. (tons)	OUT OF ST gate cu/yds. 0 0 0 9 9 999 540,000 86,000 \$147,441 2-10-98 Will County Waste Se Reg. Office	tons 0 0 0 0	% of total 0 0 0 (164,000) (26,000)
1996 1997 1998 1997 Sta Remai Audits Contac Owner CDT La 2851 Mo	TOTAI gate cu. yds 764,000 625,000 507,000 ate of Origin: N/A ning Capacities 19 and Inspections Solid	96, 1997, 1998 L WASTES ACCE tons 231,515 189,394 153,636 1998 State of Ori S: Jan. 1, 1998, 998 certified gate co 999 certified gate co d Waste Mgt. Fees Last audited by	tons/day 890 728 591 igin: Illinois only and Jan. 1, 1 u. yds. (tons) u. yds. (tons)	OUT OF ST gate cu/yds. 0 0 0 0 y 9999 540,000 86,000 \$147,441 2-10-98 Will County Waste Se Reg. Office Operator CDT Landfill Corp.	tons 0 0 0 0	% of total 0 0 0 (164,000) (26,000)

CID Recycling and Disposal Facility #3

County	Cook
Municipality	Chicago/Calumet City**
Location	138th St. and I-94
Location 🖀	773-646-3099
Hours of operation	MonFri.: 8:30 a.m 3 p.m.
Wastes accepted	Nonhazardous special, municipal, inert
Tipping fee	\$20 per cubic yard
Owner	Waste Management of Illinois Inc.*
Operator	Waste Management of Illinois Inc.*

^{*}A subsidiary of USA Waste Services Inc./Waste Management Inc. Midwest; **Facility lies in both jurisdictions.

Facility Facts	
Identification number	0316000030
Design capacity, airspace cu.yds.	N/A
Total permitted landfill area, acres	175
Permitted disposal area, acres	173
Highest permitted elevation, feet (msl)	746
Leachate monitoring stations	13
Groundwater monitoring wells	38
Methane collection system	Gas-to-energy
Years remaining, estimated by landfill	5.5
Date/year to open C date/year to close	12-31-67 - 2003

Wastes Received: 1996, 1997, 1998

	TOTAL WASTES ACCEPTED		OUT OF STATE WASTES ACCEPTED			
	gate cu. yds	tons	tons/day	gate cu/yds.	tons	% of total
1996	549,000	166,364	640	6,373	1,931	1
1997	449,492	136,210	523	10,542	3,195	2
1998	194,718	59,005	227	7,283	2,207	4

1997 State of Origin: Indiana, Michigan, Wisconsin 1998 State of Origin: Indiana

Remaining Capacities: Jan. 1, 1998, and Jan. 1, 1999

1998 certified gate cu. yds. (tons)	1,261,000	(382,121)
1999 certified gate cu. yds. (tons)	1,066,000	(323,000)

Audits and Inspections	
Solid Waste Mgt. Fees paid in 1998	\$90,270
Last audited by Illinois EPA	7-28-98
Facility inspected by	Chicago Dept. of Env. & Ill. EPA, Maywood Reg. Office

Contacts

Owner Operator

Waste Management of Illinois Inc.* Waste Management of Illinois Inc.*
P.O. Box 1309
P.O. Box 1309

Calumet City, Ill. 60409 Calumet City, Ill. 60409 **☎** 773-646-3099 **☎** 773-646-3099

*A subsidiary of USA Waste Services Inc./Waste Management Inc. Midwest, 1001 Fannin, Suite 4000, Houston, Tex. 77002 * 713-512-6200

CID Recycling and Disposal Facility #4

County	Cook
Municipality	Calumet City/Chicago**
Location	138th St. and I-94
Location 🖀	773-646-3099
Hours of operation	MonFri.: 8:30 a.m 3 p.m.
Wastes accepted	Nonhazardous special, hazardous***
Tipping fee	\$20 per cubic yard
Owner	Waste Management of Illinois Inc.*
Operator	Waste Management of Illinois Inc.*

^{*}A subsidiary of USA Waste Services Inc./Waste Management Inc. Midwest; **Facility lies in both jurisdictions. ***Holds permit to accept hazardous waste.

Facility Facts	
Identification number	0310390001
Design capacity, airspace cu.yds.	N/A
Total permitted landfill area, acres	115
Permitted disposal area, acres	13
Highest permitted elevation, feet (msl)	629
Leachate monitoring stations	11
Groundwater monitoring wells	23
Methane collection system	None
Years remaining, estimated by landfill	19
Date/year to open C date/year to close	1974 - 2018

Wastes Received: 1996, 1997, 1998

	TOTAL WASTES ACCEPTED		OUT OF STATE WASTES ACCEPTED			
	gate cu. yds	tons	tons/day	gate cu/yds.	tons	% of total
1996	0	0	0	0	0	0
1997	405	123	0	0	0	0
1998	49,946	15,135	58	1,320	400	3

1997 State of Origin	N/A	1998 State of Origin	n. Illinois only

Remaining Capacities: Jan. 1, 1998, and Jan. 1, 1999				
1998 certified gate cu. yds. (tons)	1,011,000	(306,000)		
1999 certified gate cu. yds. (tons)	970,000	(294,000)		

Audits and Inspections	
Solid Waste Mgt. Fees paid in 1998	\$25,031
Last audited by Illinois EPA	5-7-96
Facility inspected by	Illinois EPA, Maywood Regional Office

^{*}On-site generated waste only.

Contacts

Owner Operator

Waste Management of Illinois Inc.*

P.O. Box 1309

Calumet City, Ill. 60409

Waste Management of Illinois Inc.*

P.O. Box 1309

Calumet City, Ill. 60409

≅ 773-646-3099 **€** 773-646-3099

*A subsidiary of USA Waste Services Inc./Waste Management Inc. Midwest, 1001 Fannin, Suite 4000, Houston, Tex. 77002 * 713-512-6200

Community Landfill	
County	Grundy
Municipality	Morris
Location	1501 Ashley Road
Location 🕿	815-942-3941
Hours of operation	MonFri.: 7 a.m 4 p.m.
Wastes accepted	Municipal, nonhazardous special
Tipping fee	\$8.50 per cubic yard
Owner	City of Morris
Operator	Community Landfill Co.

Facility Facts	
Identification number	0630600001
Design capacity, airspace cu.yds.	1,000,000
Total permitted landfill area, acres	119
Permitted disposal area, acres	95
Highest permitted elevation, feet (msl)	584
Leachate monitoring stations	N/A
Groundwater monitoring wells	9
Methane collection system	Gas-to-energy (planned)
Years remaining, estimated by landfill	5.5
Date/year to open C date/year to close	1976 - 2005
#FD 1: 11 : 0 1 111 1 1 1 1 1	1 1011110 111

^{*}Permit application for 1-million-cu.-yd. expansion under review at press time; landfill life could increase to 2011.

Wastes Received: 1996, 1997, 1998

	TOTAL WASTES ACCEPTED		OUT OF STATE WASTES ACCEPTED			
	gate cu. yds	tons	tons/day	gate cu/yds.	tons	% of total
1996	297,988	90,299	347	0	0	0
1997	150,753	45,683	176	0	0	0
1998	248,125	75,189	289	0	0	0

1997 State of Origin: N/A 1998 State of Origin: Illinois only

Remaining Capacities: Jan. 1, 1998, and Jan. 1, 1999

1998 certified gate cu. yds. (tons)	1,624,000	(492000)
1999 certified gate cu. yds. (tons)	1,367,000	(414,000)

Audits and Inspections	
Solid Waste Mgt. Fees paid in 1998	\$5,413
Last audited by Illinois EPA	8-5-97
Facility inspected by	Illinois EPA, Maywood Regional Office

Contacts

 Owner
 Operator

 City of Morris
 Community Landfill Co.

 320 Wauponsee St.
 13901 S. Ashland Ave.

 Morris, Ill. 60450
 Riverdale, Ill. 60827

 ☎ 815-942-0103
 ☎ 708-388-9910

Congress Development Co. Landfill			
Cook			
Hillside			
4100 W. Frontage Road			
N/A			
MonFri.: 6 a.m 4 p.m.			
Municipal, construction & demolition debris			
\$40.10 per ton			
Congress Development Co.			
John Sexton Sand & Gravel Corp.			

Facility Facts	
Identification number	0318170002
Design capacity, airspace cu.yds.	N/A
Total permitted landfill area, acres	72
Permitted disposal area, acres	55
Highest permitted elevation, feet (msl)	700
Leachate monitoring stations	25
Groundwater monitoring wells	9
Methane collection system	Gas-to-energy (under construction)
Years remaining, estimated by landfill	1
Date/year to open C date/year to close	12-31-80 - 3-00

Wastes Received:	1996, 1997, 1998
TO	TAL WASTES ACCE

	TOTAL WASTES ACCEPTED		OUT OF STATE WASTES ACCEPTED_			
	gate cu. yds	tons	tons/day	gate cu/yds.	tons	% of total
1996	1,682,700	509,909	1,961	0	0	0
1997	341,138	103,375	398	0	0	0
1998	842,646	225,347	867	0	0	0
1997 Sta	te of Origin: N/A	1998 State of Ori	gin: Illinois only			

Remaining Capacities: Jan. 1, 1998, and Jan. 1, 1999

1998 certified gate cu. yds. (tons)	1,728,000	(524,000)
1999 certified gate cu. yds. (tons)	1,052,000	(319,000)

Audits and Inspections	
Solid Waste Mgt. Fees paid in 1998	\$243,082
Last audited by Illinois EPA	5-12-98
Facility inspected by	Illinois EPA, Maywood Regional Office

Contacts

Owner Operator

Congress Development Co. 1815 S. Wolf Road Hillside, Ill. 60162 708-547-3703 John Sexton Sand & Gravel Corp. 1815 S. Wolf Road Hillside, Ill. 60162 ☎ 708-547-3703

Countryside Landfill County Lake Municipality Grayslake Location 31725 N. Route 83 Location 🖀 847-223-2722 Hours of operation Mon.-Fri.: 6 a.m. - 3:30 p.m.; Sat.: 7 a.m. - 11:30 a.m. Wastes accepted Municipal, nonhazardous special Tipping fee \$12 per cubic yard Countryside Landfill* Owner Countryside Landfill Operator *A subsidiary of USA Waste Services Inc./Waste Management Inc. Midwest

Facility Facts	
Identification number	0970250003
Design capacity, airspace cu.yds.	14,400,000
Total permitted landfill area, acres	201
Permitted disposal area, acres	153
Highest permitted elevation, feet (msl)	930
Leachate monitoring stations	9
Groundwater monitoring wells	42
Methane collection system	Operational; flares and gas-to-energy (planned)
Years remaining, estimated by landfill	17
Date/year to open C date/year to close	12-7-76 - 2017

Wastes Received: 1996, 1997, 1998

	TOTAL WASTES ACCEPTED		OUT OF STATE WASTES ACCEPTED			
	gate cu. yds	tons	tons/day	gate cu/yds.	tons	% of total
1996	1,328,669	402,627	1,549	0	0	0
1997	1,189,121	360,340	1,386	0	0	0
1998	1,382,555	418,956	1,611	0	0	0
1997 Sta	ate of Origin: N/A	1998 State of Orig	gin: Illinois only			

Remaining Capacities: Jan. 1, 1998, and Jan. 1, 1999

1998 certified gate cu. yds. (tons)	35,331,000	(10,706,000)	
1999 certified gate cu. yds. (tons)	24,062,000	(7,292,000)	

Audits and Inspections	
Solid Waste Mgt. Fees paid in 1998	\$444,461
Last audited by Illinois EPA	11-5-98
Facility inspected by	Lake County Health Department & Ill. EPA, Maywood Reg.
	Office

Operator

Contacts Owner

 Countryside Landfill*
 Countryside Landfill

 31725 N. Route 83
 31725 N. Route 83

 Grayslake, Ill. 60030
 Grayslake, Ill. 60030

 ☎ 847-223-2722
 ☎ 847-223-2722

^{*}A subsidiary of USA Waste Services Inc./Waste Management Inc. Midwest, 1001 Fannin, Suite 4000, Houston, Tex. 77002 713-512-6200; Northern Regional Office: 310 Leger Road, N. Huntingdon, Penn. 15642 * 422-861-8730

Environtech Landfill County Grundy Municipality Morris 1800 N. Ashley Road Location **Location** 815-942-1800 Hours of operation Mon.-Fri.: 6 a.m. - 3 p.m. Wastes accepted Municipal, nonhazardous special Tipping fee \$25 per ton Owner Environtech Inc.* Environtech Inc.* Operator *A subsidiary of American Disposal Services of Illinois **Facility Facts Identification number** 0638140002 Design capacity, airspace cu.yds. N/A Total permitted landfill area, acres 169 Permitted disposal area, acres 78 Highest permitted elevation, feet (msl) 592

Wastes Received: 1996, 1997, 1998

	TOTAL WASTES ACCEPTED			OUT OF S	OUT OF STATE WASTES ACCEPTED		
	gate cu. yds	tons	tons/day	gate cu/yds.	tons	% of total	
1996	506,463	153,474	590	0	0	0	
1997	485,470	147,112	566	0	0	0	
1998	433,093	131,240	505	0	0	0	
1997 Sta	ate of Origin: N/A	1998 State of Origin:	Illinois only				

1

11

None

22.5

9-5-87 - 2021

Remaining Capacities: Jan. 1, 1998, and Jan. 1, 1999

1998 certified gate cu. yds. (tons)	11,213,000*	(3,398,000)
1999 certified gate cu. yds. (tons)	9,737,000	(2,951,000)

*Includes permit for 13-million-in-place-cu.-yd. expansion approved 11-26-97.

Leachate monitoring stations

Methane collection system

Groundwater monitoring wells

Years remaining, estimated by landfill

Date/year to open C date/year to close

Audits and Inspections	
Solid Waste Mgt. Fees paid in 1998	\$117,896
Last audited by Illinois EPA	8-5-97
Facility inspected by	Illinois EPA, Maywood Regional Office

Contacts

Owner Operator

Environtech Inc.* Environtech Inc.*

1800 N. Ashley Road

Morris, Ill. 60450

■ 815-942-1800

Environtech Inc.*

1800 N. Ashley Road

Morris, Ill. 60450

■ 815-942-1800

^{*}A subsidiary of American Disposal Services of Illinois, RR 3, Box 646, Pontiac, Ill. 61764 * 815-844-3911

Greene Valley Landfill (closed)

County	DuPage
Municipality	Naperville
Location	9 S. 610 Greene Road
Location 🖀	630-232-7664
Hours of operation	N/A
Wastes accepted	Municipal, nonhazardous special
Tipping fee	N/A
Owner	Forest Preserve District of DuPage County
Operator	Waste Management of Illinois Inc.*

^{*}A subsidiary of USA Waste Services Inc./Waste Management Inc. Midwest

Facility Facts	
Identification number	0438030001
Design capacity, airspace cu.yds.	N/A
Total permitted landfill area, acres	258
Permitted disposal area, acres	198
Highest permitted elevation, feet (msl)	894
Leachate monitoring stations	6
Groundwater monitoring wells	25
Methane collection system	Gas-to-energy
Years remaining, estimated by landfill	0
Date/year to open C date/year to close	1974 - 8-31-96*

^{*}Cerfified closed Feb. 26, 1999.

Wastes Received: 1996, 1997, 1998

	TOTAL WASTES ACCEPTED			OUT OF STATE WASTES ACCEPTED		
	gate cu. yds	tons	tons/day	gate cu/yds.	tons	% of total
1996	6,586,306	1,995,850	7,676	0	0	0
1997	0	0	0	0	0	0
1998	0	0	0	0	0	0

1997 State of Origin: N/A 1998 State of Origin: N/A

Remaining Capacities: Jan. 1, 1998, and Jan. 1, 1999

1998 certified gate cu. yds. (tons)	0	(0)
1999 certified gate cu. yds. (tons)	0	(0)

Audits and Inspections	
Solid Waste Mgt. Fees paid in 1998	0
Last audited by Illinois EPA	6-11-96
Facility inspected by	DuPage County Solid Waste Department & Ill. EPA, Maywood
	Reg. Office

Contacts

Owner Operator

Forest Preserve District of DuPage County

9 S. 610 Greene Road

Naperville, Ill. 60565

**a630-904-1010

Waste Management of Illinois Inc.*

9 S. 610 Greene Road

Naperville, Ill. 60540

**a630-904-1010

^{*}A subsidiary of USA Waste Services Inc./Waste Management Inc. Midwest, 1001 Fannin, Suite 4000, Houston, Tex. 77002 713-512-6200

Kankakee Recycling and Disposal Facility

County	Kankakee
Municipality	Chebanse
Location	6000 South Road 150 East
Location 🖀	815-937-5539
Hours of operation	MonFri.: 6:30 a.m 3:30 p.m.
Wastes accepted	Municipal, nonhazardous special**
Tipping fee	\$10 per cubic yard (loose)
Owner	Waste Management of Illinois Inc.
Operator	Waste Management of Illinois Inc.*

^{*}A subsidiary of USA Waste Services Inc./Waste Management Inc. Midwest; **County wastes only.

Facility Facts	
Identification number	0910550006
Design capacity, airspace cu.yds.	N/A
Total permitted landfill area, acres	83
Permitted disposal area, acres	55
Highest permitted elevation, feet (msl)	709
Leachate monitoring stations	13
Groundwater monitoring wells	20
Methane collection system	Gas-to-energy
Years remaining, estimated by landfill	9
Date/year to open C date/year to close	12-31-74 - 2007

Wastes Received: 1996, 1997, 1998

	TOTAL WASTES ACCEPTED		OUT OF STATE WASTES ACCEPTED		ACCEPTED_	
	gate cu. yds	tons	tons/day	gate cu/yds.	tons	% of total
1996	397,162	120,352	463	0	0	0
1997	390,512	118,337	455	0	0	0
1998	288,212	87,337	336	0	0	0
1997 Sta	te of Origin: N/A	1998 State of Origin	n: Illinois only			

Remaining Capacities: Jan. 1, 1998, and Jan. 1, 1999

1998 certified gate cu. yds. (tons)	3,909,000	(1,185,000)
1999 certified gate cu. yds. (tons)	2,702,000	(819,000)

Audits and Inspections	
Solid Waste Mgt. Fees paid in 1998	\$95,414
Last audited by Illinois EPA	9-22-98
Facility inspected by	Kankakee County Health Department & Ill. EPA, Maywood
	Reg. Office

Contacts

Owner Operator

Waste Management of Illinois Inc.Waste Management of Illinois Inc.*6000 South Road6000 South RoadChebanse, Ill. 60922Chebanse, Ill. 60922☎ 815-937-5539☎ 815-937-5539

^{*}A subsidiary of USA Waste Services Inc./Waste Management Inc. Midwest, 1001 Fannin, Suite 4000, Houston, Tex. 77002 713-512-6200

Lake County Grading Co. Landfill (closed) County Lake Municipality Libertyville Location Southeast corner, intersection of Routes 21 and 120 Location 2 847-362-2590 Hours of operation N/A Construction & demolition debris Wastes accepted Tipping fee N/A Owner Lake County Grading Co.* Lake County Grading Co. Operator *Trust #173, Bank of Waukegan. **Facility Facts Identification number** 0970900001 Design capacity, airspace cu.yds. 57 Total permitted landfill area, acres N/A Permitted disposal area, acres N/A Highest permitted elevation, feet (msl) N/A **Leachate monitoring stations** N/A **Groundwater monitoring wells** 0 5 Methane collection system Years remaining, estimated by landfill 0 Date/year to open C date/year to close 4-24-72 - 8-22-95 Wastes Received: 1996, 1997, 1998 TOTAL WASTES ACCEPTED OUT OF STATE WASTES ACCEPTED gate cu. yds tons tons/day gate cu/yds. tons % of total 1996 0 0 0 0 0 0 1997 0 0 0 0 0 0 1998 0 0 0 0 0 0 1997 State of Origin: N/A 1998 State of Origin: N/A Remaining Capacities: Jan. 1, 1998, and Jan. 1, 1999 1998 certified gate cu. yds. (tons) 0 (0)1999 certified gate cu. yds. (tons) 0 (0)Audits and Inspections Solid Waste Mgt. Fees paid in 1998 Last audited by Illinois EPA N/A Facility inspected by Lake County Health Department & Ill. EPA, Maywood Reg. Office Contacts Owner Operator

Lake County Grading Co.*
Routes 21 and 120, Box 1
Libertyville, Ill. 60048
847-362-2590

Lake County Grading Co. Routes 21 and 120, Box 1 Libertyville, Ill. 60048 ■ 847-362-2590

^{*}Trust #173, Bank of Waukegan, 1601 N. Lewis Ave., Waukegan, Ill. 60085 * 708-362-2590

Land & Lakes #3/Harbor	View 1	Landfill	(closed)
------------------------	--------	----------	----------

County	Cook
Municipality	Chicago
Location	2000 E. 122nd St.
Location 🖀	773-646-1138
Hours of operation	MonFri.: 7 a.m 3:30 p.m.; Sat.: 5:30 a.m 1:30 p.m.
Wastes accepted	Municipal, nonhazardous special
Tipping fee	\$11.50 per cubic yard
Owner	Stony Island Reclamation Co.*
Operator	Land & Lakes Co.

^{*}An affiliate of Land and Lakes Co.

Facility Facts	
Identification number	0316000034
Design capacity, airspace cu.yds.	N/A
Total permitted landfill area, acres	79
Permitted disposal area, acres	69
Highest permitted elevation, feet (msl)	667
Leachate monitoring stations	N/A
Groundwater monitoring wells	18
Methane collection system	Gas-to-energy
Years remaining, estimated by landfill	0
Date/year to open C date/year to close	12-31-78 - 10-16-98

Wastes Received: 1996, 1997, 1998

	TOTAL WASTES ACCEPTED		PTED	OUT OF STATE WASTES ACCEPTED		
	gate cu. yds	tons	tons/day	gate cu/yds.	tons	% of total
1996	724,274	219,477	844	55,906	16,941	8
1997	707,047	214,257	824	50,540	15,315	7
1998	2,098,965	636,050	2,446	60,628	18,372	3
1997 Sta	ate of Origin: Indiana	1998 State of	Origin: Indiana			

Remaining Capacities: Jan. 1, 1998, and Jan. 1, 1999

1998 certified gate cu. yds. (tons)	4,326,000	(1,311,000)
1999 certified gate cu. yds. (tons)	0	(0)

2 847-825-5000

Audits and Inspections	
Solid Waste Mgt. Fees paid in 1998	\$499,112
Last audited by Illinois EPA	7-22-97
Facility inspected by	Chicago Dept. of Env. & Ill. EPA, Maywood Reg. Office

Contacts

Owner Operator

Stony Island Reclamation Co.*
123 N. Northwest Highway, P.O. Box 778

Park Ridge, Ill. 60068

2 847-825-5000

Land & Lakes Co. 123 N. Northwest Highway, P.O. Box 778 Park Ridge, Ill. 60068

*An affiliate of Land and Lakes Co.

Laraway Recycling and Disposal Facility Will County Municipality Elwood Location 21101 W. Laraway Road **Location** 815-727-6148 Hours of operation Mon.-Fri.: 6:30 a.m. - 2:30 p.m. Wastes accepted Nonhazardous special, chemical Tipping fee \$23.50 per cubic yard Waste Management of Illinois Inc.* Owner

Operator

Waste Management of Illinois Inc.*

^{*}A subsidiary of USA Waste Services Inc./Waste Management Inc. Midwest

Facility Facts	
Identification number	1970450002
Design capacity, airspace cu.yds.	N/A
Total permitted landfill area, acres	N/A
Permitted disposal area, acres	N/A
Highest permitted elevation, feet (msl)	N/A
Leachate monitoring stations	N/A
Groundwater monitoring wells	N/A
Methane collection system	None
Years remaining, estimated by landfill	3
Date/year to open C date/year to close	1972 - 2002

Wastes Received: 1996, 1997, 1998

	TOTAL WASTES ACCEPTED			OUT OF STATE WASTES ACCEPTED_		
	gate cu. yds	tons	tons/day	gate cu/yds.	tons	% of total
1996	133,861	40,564	156	67,317	20,399	50
1997	137,700	41,727	583	28,264	8,565	21
1998	221,879	67,236	259	27,125	8,220	12

1997 State of Origin: Indiana, Minnesota 1998 State of Origin: Indiana Remaining Capacities: Jan. 1, 1998, and Jan. 1, 1999

1998 certified gate cu. yds. (tons)	951,000	(288,000)
1999 certified gate cu. yds. (tons)	740,000	(224,000)

Audits and Inspections				
Solid Waste Mgt. Fees paid in 1998	\$12,067			
Last audited by Illinois EPA	6-9-98			
Facility inspected by	Will County Waste Services Division & Ill. EPA, Maywood			
	Reg. Office			

Contacts

Owner Operator

Waste Management of Illinois Inc.*Waste Management of Illinois Inc.*21101 W. Laraway Road21101 W. Laraway RoadElwood, Ill. 60421Elwood, Ill. 60421☎ 815-727-6148☎ 815-727-6148

^{*}A subsidiary of USA Waste Services Inc./Waste Management Inc. Midwest, 1001 Fannin, Suite 4000, Houston, Tex. 77002 713-512-6200

Mallard Lake Landfill (closed)				
County	DuPage			
Municipality	Hanover Park			
Location	26 W. 580 Schick Road			
Location 2	630-894-9000			
Hours of operation	MonFri.: 6 a.m 4 p.m.; Sat.: 6 a.m noon			
Wastes accepted	Municipal, nonhazardous special			
Tipping fee	\$32 per ton (with variations)			

Forest Preserve District of DuPage County

BFI Waste Systems of North America Inc.*

Owner

Operator

^{*}A subsidiary of Browning-Ferris Industries Inc.

Facility Facts	
Identification number	0438010004
Design capacity, airspace cu.yds.	N/A
Total permitted landfill area, acres	268
Permitted disposal area, acres	230
Highest permitted elevation, feet (msl)	985
Leachate monitoring stations	18
Groundwater monitoring wells	40
Methane collection system	Gas-to-energy
Years remaining, estimated by landfill	0
Date/year to open C date/year to close	12-31-75 - 3-9-99

Wastes Received: 1996, 1997, 1998

	TOTAL WASTES ACCEPTED			OUT OF STATE WASTES ACCEPTED		
	gate cu. yds	tons	tons/day	gate cu/yds.	tons	% of total
1996	4,520,040	1,369,709	5,268	0	0	0
1997	3,174,600	962,000	3,700	0	0	0
1998	3,152,203	955,213	3,674	0	0	0
1997 Sta	ate of Origin: N/A	1998 State of Origi	n: Illinois only			

Remaining Capacities: Jan. 1, 1998, and Jan. 1, 1999

1998 certified gate cu. yds. (tons)	2,657,000	(805,000)	
1999 certified gate cu. yds. (tons)	536,000	(162,000)	

Audits and Inspections					
Solid Waste Mgt. Fees paid in 1998	\$780,374				
Last audited by Illinois EPA	3-17-98				
Facility inspected by	DuPage County Solid Waste Department & Ill. EPA, Maywood				
	Reg. Office				

Contacts

Owner Operator

Forest Preserve District of DuPage County

26 W. 580 Schick Road

Hanover Park, Ill. 60103

630-894-9000

BFI Waste Systems of North America Inc.*

26 W. 580 Schick Road

Hanover Park, Ill. 60103

630-894-9000

^{*}A subsidiary of Brown-Ferris Industries Inc., 757 N. Eldridge, Houston, Texas 77079 * 281-870-8100

River Bend Prairie Landfill				
County	Cook			
Municipality	Dolton			
Location	801 E. 138th St.			
Location 2	312-264-8508			
Hours of operation	MonSat.: 5:30 a.m 7 p.m.			
Wastes accepted	Municipal, nonhazardous special			
Tipping fee	\$11.50 per cubic yard			
Owner	Land & Lakes Co.			
Operator	Land & Lakes Co.			

Facility Facts	
Identification number	0310690003
Design capacity, airspace cu.yds.	10,800,000
Total permitted landfill area, acres	68
Permitted disposal area, acres	55
Highest permitted elevation, feet (msl)	690
Leachate monitoring stations	12
Groundwater monitoring wells	29
Methane collection system	Gas-to-energy
Years remaining, estimated by landfill	18
Date/year to open C date/year to close	12-31-77 - 2016

Wastes Received: 1996, 1997, 1998

	TOTAL WASTES ACCEPTED			OUT OF STATE WASTES ACCEPTED		
	gate cu. yds	tons	tons/day	gate cu/yds.	tons	% of total
1996	279,114	84,580	325	258	78	<1
1997	292,224	88,553	340	5,100	1,545	<1
1998	297,172	90,052	346	12,674	3,841	4
1997 Sta	te of Origin: Indiana	1998 State of	Origin: Indiana			

Remaining Capacities: Jan. 1, 1998, and Jan. 1, 1999

1998 certified gate cu. yds. (tons)	210,000	(64,000)
1999 certified gate cu. yds. (tons)	12,851,000*	(3,894,000)

*Includes an 11 million in-place cubic yard expansion permitted on 10-21-98.

Audits and Inspections	
Solid Waste Mgt. Fees paid in 1998	\$68,049
Last audited by Illinois EPA	5-19-98
Facility inspected by	Illinois EPA, Maywood Regional Office

Contacts

Owner Operator

Land & Lakes Co. Land & Lakes Co.

123 N. Northwest Highway, P.O. Box 778 123 N. Northwest Highway, P.O. Box 778

 Park Ridge, III. 60068
 Park Ridge, III. 60068

 ☎ 847-825-5000
 ☎ 847-825-5000

Settler's Hill Recycling and Disposal Facility County Kane Municipality Batavia Location 1031 E. Fabyan Parkway **Location** 630-232-7664 Hours of operation Mon.-Sat.: 6 a.m. - 6 p.m. Wastes accepted Municipal, nonhazardous special Tipping fee \$33 per ton Owner Kane County Waste Management of Illinois Inc.* Operator *A subsidiary of USA Waste Services Inc./Waste Management Inc. Midwest

Facility Facts	
Identification number	0890100009
Design capacity, airspace cu.yds.	10,600,000
Total permitted landfill area, acres	291
Permitted disposal area, acres	197
Highest permitted elevation, feet (msl)	903
Leachate monitoring stations	9
Groundwater monitoring wells	25
Methane collection system	Gas-to-energy
Years remaining, estimated by landfill	7
Date/year to open C date/year to close	1982 - 2006

	Wastes	Received:	1996.	1997.	1998
--	--------	-----------	-------	-------	------

	TOTAL WASTES ACCEPTED		OUT OF ST.	ATE WASTES	ACCEPTED_	
	gate cu. yds	tons	tons/day	gate cu/yds.	tons	% of total
1996	2,473,276	749,478	2,883	16	5	<1
1997	3,387,618	1,026,551	3,948	0	0	0
1998	3,050,916	924,520	3,556	36	11	<1
1997 Sta	ate of Origin: N/A	1998 State of Orig	gin: Wisconsin			

Remaining Capacities: Jan. 1, 1998, and Jan. 1, 1999

1998 certified gate cu. yds. (tons)	12,291,000	(3,725,000)
1999 certified gate cu. yds. (tons)	22,517,000*	(6,823,000)

^{*}Includes an expansion.

Audits and Inspections	
Solid Waste Mgt. Fees paid in 1998	\$675,518
Last audited by Illinois EPA	6-23-98
Facility inspected by	Illinois EPA, Maywood Regional Office

Contacts

OwnerOperatorKane CountyWaste Management of Illinois Inc.*719 S. Batavia Ave.1031 E. Fabyan Parkway

Geneva, Ill. 60134 Batavia, Ill. 60510 **☎** 630-208-5173 **☎** 630-232-7664

^{*}A subsidiary of USA Waste Services Inc./Waste Management Inc. Midwest, 1001 Fannin, Suite 4000, Houston, Tex. 77002 * 713-512-6200

Wheatland Prairie Recycling and Disposal Facility

County	Will
Municipality	Plainfield
Location	25244 W. 111th St.
Location 🖀	630-232-7664
Hours of operation	MonFri.: 6:30 a.m 3:30 p.m.**
Wastes accepted	Municipal, nonhazardous special
Tipping fee	\$35 per ton
Owner	Waste Management of Illinois Inc.*
Operator	Waste Management of Illinois Inc.*

 $[*]A \ subsidiary \ of \ USA \ Waste \ Services \ Inc./W \underline{aste \ Management \ Inc. \ Midwest;} \ **Re-opened \ 8-26-96, previously inactive.$

Facility Facts	
Identification number	1978200004
Design capacity, airspace cu.yds.	1,860,000
Total permitted landfill area, acres	158
Permitted disposal area, acres	70
Highest permitted elevation, feet (msl)	720
Leachate monitoring stations	4
Groundwater monitoring wells	32
Methane collection system	None
Years remaining, estimated by landfill	3
Date/year to open C date/year to close	12-31-87 - 2001

Wastes Received: 1996, 1997, 1998

	TOTAL WASTES ACCEPTED		OUT OF ST.	ATE WASTES	ACCEPTED_	
	gate cu. yds	tons	tons/day	gate cu/yds.	tons	% of total
1996	326,898	99,060	381	0	0	0
1997	755,232	228,858	880	0	0	0
1998	1,008,693	305,665	1,175	0	0	0
1997 Sta	te of Origin: N/A	1998 State of Ori	igin: Illinois only			

Remaining Capacities: Jan. 1, 1998, and Jan. 1, 1999

1998 certified gate cu. yds. (tons)	2,570,000	(779,000)
1999 certified gate cu. yds. (tons)	2,808,000	(851,000)

Audits and Inspections	
Solid Waste Mgt. Fees paid in 1998	\$266,382
Last audited by Illinois EPA	3-12-98
Facility inspected by	Will County Waste Services Division & Ill. EPA, Maywood
	Reg. Office

Contacts

Owner Operator

 Waste Management of Illinois Inc.*
 Waste Management of Illinois Inc.*

 25244 W. 111th St.
 25244 W. 111th St.

 Plainfield, Ill. 60544
 Plainfield, Ill. 60544

 ☎ 630-904-1010
 ☎ 630-904-1010

^{*}A subsidiary of USA Waste Services Inc./Waste Management Inc. Midwest, 1001 Fannin, Suite 4000, Houston, Tex. 77002 * 713-512-6200

Winthrop Harbor/BFI #1 - Phase B (closed) County Lake Municipality Zion Location 701 Green Bay Road Location 2 847-746-5777 Hours of operation N/A Wastes accepted Municipal, nonhazardous special Tipping fee N/A Owner BFI Waste Systems of North America Inc.* BFI Waste Systems of North America Inc. Operator *Facility is replaced by Zion Landfill, now open. **Facility Facts Identification number** 0978020001 Design capacity, airspace cu.yds. N/A Total permitted landfill area, acres 178 Permitted disposal area, acres 10 Highest permitted elevation, feet (msl) 810 **Leachate monitoring stations** 2 **Groundwater monitoring wells** Methane collection system Gas-to-energy (planned) Years remaining, estimated by landfill Date/year to open C date/year to close 12-31-75 - 7-18-97 Wastes Received: 1996, 1997, 1998 TOTAL WASTES ACCEPTED OUT OF STATE WASTES ACCEPTED gate cu. yds tons tons/day gate cu/yds. tons % of total 1996 231,379 70,115 270 28,159 8,533 12 1997 23,163 0 4,785 18 0 1998 0 0 0 0 0 0 1997 State of Origin: N/A 1998 State of Origin: N/A Remaining Capacities: Jan. 1, 1998, and Jan. 1, 1999 0 (0)1998 certified gate cu. yds. (tons) 1999 certified gate cu. yds. (tons) 0 (0)Audits and Inspections Solid Waste Mgt. Fees paid in 1998 Last audited by Illinois EPA 7-23-96 Facility inspected by Lake County Health Department & Ill. EPA, Maywood Reg. Office

Contacts Owner Operator

BFI Waste Systems of North America Inc.*

701 Green Bay Road

Zion, Ill. 60099

847-746-5777

BFI Waste Systems of North America Inc.

701 Green Bay Road

Zion, Ill. 60099

847-746-5777

^{**}A subsidiary of Browning-Ferris Industries Inc., 757 N. Eldridge, Houston, Texas 77079 * 281-870-8100

Woodland Recycling and Disposal Facility County Kane Municipality South Elgin Location 7 N. 500 Route 25 Location 🖀 630-232-7664 Hours of operation Mon.-Fri.: 6 a.m. - 4 p.m.; Sat.: 6 a.m. - noon Wastes accepted Municipal, nonhazardous special Tipping fee \$34 per ton Owner Waste Management of Illinois Inc.* Operator Waste Management of Illinois Inc.

^{*}Trust #8-1735, Oak Brook Bank.

Facility Facts	
Identification number	0894830005
Design capacity, airspace cu.yds.	N/A
Total permitted landfill area, acres	213
Permitted disposal area, acres	103
Highest permitted elevation, feet (msl)	852
Leachate monitoring stations	4
Groundwater monitoring wells	38
Methane collection system	Gas-to-energy
Years remaining, estimated by landfill	3.5
Date/year to open C date/year to close	12-31-76 - 2002

	Wastes Received:	1996.	1997.	1998
--	-------------------------	-------	-------	------

	TOTAL	WASTES ACCE	PTED	OUT OF ST.	ATE WASTES	ACCEPTED_
	gate cu. yds	tons	tons/day	gate cu/yds.	tons	% of total
1996	1,447,866	438,747	1,687	6,405	1,941	<1
1997	1,240,288	375,845	1,446	46,795	14,180	4
1998	1,267,663	384,140	1,477	5,481	1,661	<1

1997 State of Origin: Indiana, Minnesota, Wisconsin 1998 State of Origin: Indiana, Minnnesota, Wisconsin

Remaining Capacities: Jan. 1, 1998, and Jan. 1, 1999

1998 certified gate cu. yds. (tons)	2,997,000	(908,000)
1999 certified gate cu. yds. (tons)	4,504,000*	(1,365,000)

^{*}Includes an expansion.

Audits and Inspections	
Solid Waste Mgt. Fees paid in 1998	\$309,843
Last audited by Illinois EPA	11-18-97
Facility inspected by	Illinois EPA, Maywood Regional Office

Contacts

Owner Operator

Waste Management of Illinois Inc.*

7 N. 500 Route 25

South Elgin, Ill. 60177

■ 630-232-7664

Waste Management of Illinois Inc.

7 N. 500 Route 25

South Elgin, Ill. 60177

■ 630-232-7664

^{*}Trust #8-1735, Oak Brook Bank, 1400 W. 16th St., Oak Brook, Ill. 60521 * 630-571-1050

Zion Landfill (new) County Lake Municipality Zion Location 701 Green Bay Road Location 2 847-746-5777 Hours of operation Mon.-Fri.: 6:00 a.m. - 4:00 p.m.; Sat.: 6 a.m. - 1 p.m.* Wastes accepted Municipal, nonhazardous special Tipping fee N/A Owner BFI Waste Systems of North America Inc.* Operator BFI Waste Systems of North America Inc. *Site opened on 5-26-98, facility replaced Winthrop Harbor/BFI #1-Phase B. **Facility Facts Identification number** 0978020002 Design capacity, airspace cu.yds. 11,000,000 Total permitted landfill area, acres 150 Permitted disposal area, acres Highest permitted elevation, feet (msl) 830 **Leachate monitoring stations** 6 **Groundwater monitoring wells** Methane collection system Gas-to-energy (planned) Years remaining, estimated by landfill 16 Date/year to open C date/year to close 5-26-98 - 2014 Wastes Received: 1996, 1997, 1998 TOTAL WASTES ACCEPTED OUT OF STATE WASTES ACCEPTED gate cu. yds tons/day gate cu/yds. tons % of total tons 1996 N/A N/A N/A N/A N/A N/A 1997 N/A N/A N/A N/A N/A N/A 1998 964,685 292,329 1,124 40,142 4 12,164 1997 State of Origin: N/A 1998 State of Origin: Wisconsin Remaining Capacities: Jan. 1, 1998, and Jan. 1, 1999 1998 certified gate cu. yds. (tons) 24,134,000* (7,313,000)1999 certified gate cu. yds. (tons) 22,732,000 (6,888,000)*Includes 35 acres of Winthrop Harbor/BFI #1, with eight new cells (75 acres lateral expansion). Audits and Inspections

Tadata una majatana	
Solid Waste Mgt. Fees paid in 1998	\$250,565
Last audited by Illinois EPA	11-4-98
Facility inspected by	Lake County Health Department & Ill. EPA, Maywood Reg.
	Office

Owner	Operator
BFI Waste Systems of North America Inc.*	BFI Waste Systems of North America Inc.
701 Green Bay Road	701 Green Bay Road
Zion, Ill. 60099	Zion, Ill. 60099
☎ 847-731-5110	2 847-731-5110

Contacts

^{*}A subsidiary of Browning-Ferris Industries Inc., 757 N. Eldridge, Houston, Texas 77079 * 281-870-8100

34th Street Material Recovery & Recycling Facility

County	Cook
Municipality	Chicago
Location	3757 W. 34th St.
Location 🖀	773-843-3345
Hours of operation	Continuous from 5 a.m. Mon 5 p.m. Sat.
Wastes accepted	Municipal, recyclables
Tipping fee	N/A
Owner	Chicago Department of Environment
Operator	Waste Management of Illinois Inc.*

^{*}A subsidiary of USA Waste Services Inc./Waste Management Inc. Midwest

Facility Facts

Identification number	0316300004
Opened, year	1995*
Facility acreage	8.3

^{*}Permitted to operate 11-9-95.

Wastes Received: 1996, 1997, 1998

	Tons per year	Tons per day (average)
1996	317,637*	1,222
1997	324,265	1,290
1998	334,431	1,340

^{*}Blue bag recycling participant: diverted 27,082 tons of recyclables from landfills. **252 operating days per year

Inspections

Facility inspected by Illinois EPA, Maywood Regional Office & Chicago Department of Environment

Contacts

Owner Operator

Chicago Department of EnvironmentWaste Management of Illinois Inc.*30 N. LaSalle St., 25th Floor3757 W. 34th St.Chicago, Ill. 60602Chicago, Ill. 60623☎ 312-744-5711☎ 773-843-3345

^{*}A subsidiary of USA Waste Services Inc./Waste Management Inc. Midwest, 1001 Fannin, Suite 4000, Houston, Tex. 77002 * 713-512-6200

American Wood Recycling Transfer Station

County	Cook
Municipality	Hoffman Estates
Location	1601 Beverly Road & Prairie Stone
Location 2	N/A
Hours of operation	Mon Fri.: 7 a.m 4 p.m.; Sat.: 7 a.m 3 p.m.
Wastes accepted	Landscape waste
Tipping fee	\$32/ton
Owner	American Wood Recycling Inc.
Operator	American Wood Recycling Inc.

Facility Facts

Identification number	0314490002
Opened, year	1996*
Facility acreage	5.01

^{*}Permitted to operate 3-13-96.

Wastes Received: 1996, 1997, 1998

	Tons per year	Tons per day (average)
1996	24,000	92
1997	23,000	92
1998	21,000	84

Inspections

Facility inspected by Illinois EPA, Maywood Regional Office

Contacts

Owner

Operator

American Wood Recycling Inc. 1100 Brandt Drive Elgin, Ill. 60210 ☎ 847-426-6354 American Wood Recycling Inc. 16077 Depot Place Prairie View, Ill. 60069 847-426-6354

Apollo Disposal Service Transfer Station (new)

County	Kankakee
Municipality	Momence
Location	120 E. Industrial Drive
Location 🖀	815-472-3332
Hours of operation	Mon Fri.: 7 a.m 4:30 p.m.
Wastes accepted	Municipal
Tipping fee	\$9/cu. yd.
Owner	Apollo Disposal Service*
Operator	Apollo Disposal Service*

^{*}A subsidiary of Allied Waste Industries Inc.

Facility Facts

Identification number	0910650003
Opened, year	1997*
Facility acreage	<1

^{*}Opened July 1997

Wastes Received: 1996, 1997, 1998

	Tons per year	Tons per day (average)
1996	N/A	N/A
1997	18,200	70
1998	18,400	70

Inspections

Facility inspected by	Illinois EPA, Maywood Regional Office & Kankakee County
	Health Department

Contacts

Owner Operator

Apollo Disposal Service*Apollo Disposal Service*120 E. Industrial Dr., P.O. Box 701120 E. Industrial Dr., P.O. Box 701Momence, Ill. 60954Momence, Ill. 60954☎ 815-472-3332☎ 815-472-3332

^{*}A subsidiary of Allied Waste Industries Inc., 15880 N. Greenway Hayden Loop, Suite 100, Scottsdale, Ariz. 85260 602-423-2946; Reg. Office: 3837 W. 127th St., Alsip, Ill. 60803 * 708-824-3060

Arc Disposal	Co.	Transfer	Station
---------------------	-----	-----------------	---------

County	Cook
Municipality	Mt. Prospect
Location	2101 S. Busse Road
Location 2	847-981-0091
Hours of operation	Mon Fri.: 6 a.m 6 p.m.; Sat.: 8 a.m noon
Wastes accepted	Municipal, industrial, commercial
Tipping fee	\$32.50/ton
Owner	Republic Services Inc.
Operator	Arc Disposal Co. Inc.

Facility Facts

Identification number	0318040001
Opened, year	1984
Facility acreage	3.28

Wastes Received: 1996, 1997, 1998

	Tons per year	Tons per day (average)
1996	123,975	477
1997	123,975	477
1998	266,250	986

Inspections

Facility inspected by Illinois EPA, Maywood Regional Office

Contacts

Owner

Republic Services Inc. 110 S.E. 6th St.

Ft. Lauderdale, Fla. 33301

2 954-769-7232

Operator

Arc Disposal Co. Inc. 2101 S. Busse Road Mt. Prospect, Ill. 60056

2 847-981-0091

Banner-Western Transfer & Recycling Center

County	Will
Municipality	Rockdale
Location	2100 Moen Ave.
Location 🕿	815-725-4200
Hours of operation	Mon Fri.: 6 a.m 5 p.m.; Sat.: 6 a.m 1 p.m.
Wastes accepted	Municipal, landscape waste (limited), recyclables
Tipping fee	N/A
Owner	Waste Management of Illinois Inc.*
Operator	Waste Management of Illinois Inc.*

^{*}A subsidiary of USA Waste Services Inc./Waste Management Inc. Midwest

Facility Facts

Identification number	1970850012
Opened, year	1993
Facility acreage	4.62

Wastes Received: 1996, 1997, 1998

	Tons per year	Tons per day (average)
1996	52,200	201
1997	52,200	201
1998	72,800	280

Inspections

Facility inspected by	Illinois EPA, Maywood Regional Office & Will County Land
	Use Department Waste Services Division

Contacts

Owner Operator

Waste Management of Illinois Inc.*Waste Management of Illinois Inc.*3003 Butterfield Road2100 Moen Ave.Oak Brook, Ill. 60521Rockdale, Ill. 60434☎ 630-572-8800☎ 815-725-4200

^{*}A subsidiary of USA Waste Services Inc./Waste Management Inc. Midwest, 1001 Fannin, Suite 4000, Houston, Tex. 77002 * 713-512-6200

Best Lawns Transfer Station

County	Cook
Municipality	Streamwood
Location	1435 Yorkshire Drive
Location 🖀	630-213-7900
Hours of operation	Mon Fri.: 6:30 a.m 5 p.m.
Wastes accepted	Landscape waste
Tipping fee	\$11-\$15/cu. yd.
Owner	Best Lawns Inc.*
Operator	Best Lawns Inc.

^{*}Trust #8822, West Suburban Bank

Facility Facts

Identification number	0313065042
Opened, year	1995*
Facility acreage	2.98

^{*}Permitted to operate 8-21-95.

Wastes Received: 1996, 1997, 1998

	Tons per year	Tons per day (average)
1996	15,488	60
1997	2,030	N/A
1998	658	N/A

Inspections

Facility inspected by Illinois EPA, Maywood Regional Office

Contacts

Owner Operator

 Best Lawns Inc.*
 Best Lawns Inc.

 1435 Yorkshire Drive
 1435 Yorkshire Drive

 Streamwood, Ill. 60137
 Streamwood, Ill. 60107

 ☎ 630-213-7900
 ☎ 630-213-7900

 $[\]ast$ Trust #8822, West Suburban Bank, 711 S. Westmore Ave., Lombard 60148 \ast 630-916-1195

BFI - Evanston Transfer Station*

County	Cook
Municipality	Evanston
Location	1712 Church Street
Location 🕿	847-328-5100
Hours of operation	Mon Sat.: 6 a.m 6 p.m.
Wastes accepted	Municipal
Tipping fee	\$50/ton
Owner	BFI Waste Systems of North America Inc.*
Operator	BFI Waste Systems of North America Inc.*

^{*}Formerly Active Service Corp. Transfer Station.

Facility Facts

Identification number	0310810003
Opened, year	1984
Facility acreage	1.69

Wastes Received: 1996, 1997, 1998

	Tons per year	Tons per day (average)
1996	182,700	703
1997	195,000	650
1998	195,000	650

Inspections

Facility inspected by Illinois EPA, Maywood Regional Office

Contacts

Owner Operator

BFI Waste Systems of North America Inc.*

BFI Waste Systems of North America Inc.*

1712 Church St. 1710 Lyons

^{*}A subsidiary of Browning-Ferris Industries Inc, 757 N. Eldridge, Houston, Texas 77079 * 281-870-8100.

BFI - Melrose Park Transfer Station (New)

County	Cook
Municipality	Melrose Park
Location	4700 W. Lake St.
Location 🖀	708-345-7735
Hours of operation	24 hours per day
Wastes accepted	Municipal
Tipping fee	\$40/ton
Owner	BFI Waste Systems of North America Inc.*
Operator	BFI Waste Systems of North America Inc.*

^{*}A subsidiary of Browning-Ferris Industries Inc.

Facility Facts

Identification number	0311865053
Opened, year	1998*
Facility acreage	4

^{*}Permitted to operate 2-26-98.

Wastes Received: 1996, 1997, 1998

	Tons per year	Tons per day (average)
1996	N/A	N/A
1997	N/A	N/A
1998	250,000	1,750

Inspections

Facility inspected by Illinois EPA, Maywood Regional Office

Contacts

Owner Operator

BFI Waste Systems of North America Inc.*

4700 W. Lake St.

Melrose Park, Ill. 60160

BFI Waste Systems of North America Inc.*

4700 W. Lake St.

Melrose Park, Ill. 60160

Melrose Park, III. 60160 Melrose Park, III. 6016 **2** 708-345-7735 **2** 708-345-7735

^{*}A subsidiary of Browning-Ferris Industries Inc., 757 N. Eldridge, Houston, Texas 77079 * 281-870-8100

BFI - Northbrook Transfer Station*

County	Cook
Municipality	Northbrook
Location	2750 Shermer Road
Location 🖀	847-272-4145
Hours of operation	Mon Fri.: 6 a.m 3:30 p.m.
Wastes accepted	Municipal
Tipping fee	\$55/ton
Owner	BFI Waste Systems of North America Inc.*
Operator	BFI Waste Systems of North America Inc.*

^{*}Formerly Brooks Disposal Services Transfer Station.

Facility Facts

Identification number	0312073004
Opened, year	1983
Facility acreage	1

Wastes Received: 1996, 1997, 1998

	Tons per year	Tons per day (average)
1996	93,960	361
1997	191,000	350
1998	191,000	350

Inspections

Facility inspected by Illinois EPA, Maywood Regional Office

Contacts Owner

BFI Waste Systems of North America Inc.* 2750 Shermer Road Northbrook, Ill. 60062

2 847-272-4145

Operator

BFI Waste Systems of North America Inc.*

2750 Shermer Road Northbrook, Ill. 60062 **2** 847-272-4145

*A subsidiary of Browning-Ferris Industries Inc, 757 N. Eldridge, Houston, Texas 77079 * 281-870-8100.

BFI Waste Systems of North America*		
County	Cook	
Municipality	Chicago	
Location	1220 W. Carroll Ave.	
Location 2	312-829-5741	
Hours of operation	Mon Fri.: 6 a.m 5 p.m.; Sat.: 6 a.m noon	
Wastes accepted	Municipal	

\$47.50/ton

Tipping fee

Owner

Operator

Facility Facts

Identification number	0316280008
Opened, year	1982
Facility acreage	1.09

BFI Waste Systems of North America Inc.*

BFI Waste Systems of North America Inc.*

Wastes Received: 1996, 1997, 1998

	Tons per year	Tons per day (average)
1996	200,000	769
1997	200,000	769
1998	215,500	828

Inspections

Facility inspected by Illinois EPA, Maywood Regional Office & Chicago Department of Environment

Contacts

Owner Operator

BFI Waste Systems of North America Inc.*

1220 W. Carroll Ave.

Chicago, Ill. 60607

■ 312-829-5741

BFI Waste Systems of North America Inc.*

1220 W. Carroll Ave.

Chicago, Ill. 60607

■ 312-829-5741

^{*}Formerly BFI of Illinois Inc./Hoving Transfer Station.

^{*}A subsidiary of Browning-Ferris Industries Inc, 757 N. Eldridge, Houston, Texas 77079 * 281-870-8100.

Calumet Transfer Station (New)*

County	Cook
Municipality	Chicago
Location	2040 E. 106th St.
Location 🕿	312-284-5201
Hours of operation	24 hours per day
Wastes accepted	Municipal
Tipping fee	\$32/ton
Owner	Liberty Waste Services of Illinois LLC*
Operator	Liberty Waste Services of Illinois LLC*

^{*}Also known as Liberty Waste.

Facility Facts

Identification number	0316005603
Opened, year	1998*
Facility acreage	28

^{*}Permitted to operate 4-27-98

Wastes Received: 1996, 1997, 1998

	Tons per year	Tons per day (average)
1996	N/A	N/A
1997	N/A	N/A
1998	22,106	180

Inspections

Facility inspected by Illinois EPA, Maywood Regional Office & Chicago Department of Environment

Contacts

Owner Operator

Liberty Waste Services of Illinois LLC*

625 Liberty Ave., Suite 3100

625 Liberty Ave., Suite 3100

Pittsburgh, Penn. 15222

312-284-5201

Liberty Waste Services of Illinois LLC*

625 Liberty Ave., Suite 3100

Pittsburgh, Penn. 15222

312-284-5201

^{*}A subsidiary of Allied Waste Industries Inc., 15880 N. Greenway Hayden Loop, Suite 100, Scottsdale, Ariz. 85260 602-423-2946; Reg. Office: 3837 W. 127th St., Alsip, Ill. 60803 * 708-824-3060

CDT Transfer Material	Recovery Facility
-----------------------	--------------------------

County	Will
Municipality	Joliet
Location	2851 Mound Road
Location 🖀	815-741-0736
Hours of operation	Mon Fri.: 6 a.m 4 p.m.; Sat.: 7 a.m noon
Wastes accepted	Municipal, C & D debris, white goods
Tipping fee	N/A
Owner	CDT Transfer Material Recovery Facility
Operator	CDT Transfer Material Recovery Facility

Facility Facts

Identification number	1970450096
Opened, year	1996*
Facility acreage	8.73

^{*}Permitted to operate 4-30-96.

Wastes Received: 1996, 1997, 1998

	Tons per year	Tons per day (average)
1996	123,975	477
1997	75,226	289
1998	N/A	N/A

Inspections

Facility inspected by Illinois EPA, Maywood Regional Office & Will County Land Use Department Waste Services Division

Contacts

Owner Operator

CDT Transfer Material Recovery Facility
2851 Mound Road
2851 Mound Road
Joliet, Ill. 60436
Joliet, Ill. 60436

☎ 815-741-0736 **☎** 815-741-0736

Chicago Disposal Transfer Station

County	Cook
Municipality	Chicago
Location	11800 S. Ewing Ave.
Location 🖀	312-978-7800
Hours of operation	Mon Fri.: 5 a.m 6 p.m.; Sat.: 5 a.m 2 p.m.
Wastes accepted	Municipal, medical waste
Tipping fee	N/A
Owner	Chicago Disposal Inc. *
Operator	Chicago Disposal Inc.*

^{*}Trust #112384, South Chicago Bank

Facility Facts

Identification number	0316465002
Opened, year	1994
Facility acreage	2

Wastes Received: 1996, 1997, 1998

	Tons per year	Tons per day (average)
1996	60,000	300
1997	117,000	450
1998	119,600	460

Inspections

Facility inspected by	Illinois EPA, Maywood Regional Office & Chicago Department
	of Environment

Contacts

Owner

Chicago Disposal Inc. * 11834 S. Ewing Ave. Chicago, Ill. 60607 773-978-7800

Operator

Chicago Disposal Inc.* 11834 So. Ewing Ave. Chicago, Ill. 60607 773-978-7800

^{*} Trust #112384, South Chicago Bank

CID Material Recovery & Recycling Facility

County	Cook
Municipality	Chicago
Location	13707 S. Jeffrey Ave.
Location 2	773-646-7611
Hours of operation	Mon Sat.: 7 a.m 5 p.m.
Wastes accepted	Municipal, recyclables
Tipping fee	N/A
Owner	Waste Management of Illinois Inc.*
Operator	CID Material Recovery and Recycling Facility

^{*}A subsidiary of USA Waste Services Inc./Waste Management Inc. Midwest

Facility Facts

Identification number	0310395011
Opened, year	1995*
Facility acreage	13.6

^{*}Permitted to operate 11-22-95.

Wastes Received: 1996, 1997, 1998

	Tons per year	Tons per day (average)
1996	293,625*	1,129
1997	242,648	940
1998	240,483	932

^{*}Blue Bag recycling participant: diverted 21,644 tons of recyclables from landfills in 1996.

Inspections

Facility inspected by Illinois EPA, Maywood Regional Office & Chicago Department of Environment

Contacts

Owner Operator

Waste Management of Illinois Inc.*

CID Material Recovery and Recycling Facility
3001 Butterfield Road

13707 S. Jeffrey Ave.

Chicago, Ill. 60633

630-572-8800

773-646-0200

^{*}A subsidiary of USA Waste Services Inc./Waste Management Inc. Midwest, 1001 Fannin, Suite 4000, Houston, Tex. 77002 * 713-512-6200

Citiwaste Transfer Station

County	Will
Municipality	Joliet
Location	808 S. Joliet St.
Location 🖀	815-723-3200
Hours of operation	Mon Fri.: 6:30 a.m 4 p.m.; Sat.: 6:30 a.m noon
Wastes accepted	C & D debris, landscape waste, recyclables (no garbage)
Tipping fee	\$30/ton
Owner	Citiwaste Inc.*
Operator	Citiwaste Inc.*

^{*}A subsidiary of Allied Waste Industries Inc.

Facility Facts

Identification number	1978093002
Opened, year	1994
Facility acreage	4.91

Wastes Received: 1996, 1997, 1998

	Tons per year	Tons per day (average)
1996	20,880	80
1997	31,200	120
1998	34,580	133

Inspections

Facility inspected by Illinois EPA, Maywood Regional Office & Will County Land Use Department Waste Services Division

Contacts

Owner	Operator
Citiwaste Inc.*	Citiwaste Inc.*
808 S. Joliet St.	808 S. Joliet St.
Joliet, Ill. 60434	Joliet, Ill. 60434
☎ 815-723-3200	8 815-723-3200

^{*}A subsidiary of Allied Waste Industries Inc., 15880 N. Greenway Hayden Loop, Suite 100, Scottsdale, Ariz. 85260 602-423-2946; Reg. Office: 3837 W. 127th St., Alsip, Ill. 60803 * 708-824-3060

City Transfer Systems

County	Cook
Municipality	Chicago
Location	2464 S. Laflin St.
Location 2	312-243-7771
Hours of operation	Mon Fri.: 5 a.m 8 p.m.; Sat.: 5 a.m 2 p.m.
Wastes accepted	Municipal, recyclables
Tipping fee	N/A
Owner	Allied Waste Transportation*
Operator	National Waste Services Inc.*

^{*}A subsidiary of Allied Waste Industries Inc.

Facility Facts

Identification number	0316310003
Opened, year	1984
Facility acreage	1.25

Wastes Received: 1996, 1997, 1998

	Tons per year	Tons per day (average)
1996	52,200	201
1997	52,200	201
1998	70,000	250

Inspections

Facility inspected by Illinois EPA, Maywood Regional Office & Chicago Department of Environment

Contacts Owner

Owner Operator

Allied Waste Transportation* National Waste Services Inc.*
2608 S. Damen Ave. 2608 S. Damen Ave.
Chicago, Ill. 60608 Chicago, Ill. 60608

☎ 773-579-3600 **☎** 773-579-3600

^{*}A subsidiary of Allied Waste Industries Inc., 15880 N. Greenway Hayden Loop, Suite 100, Scottsdale, Ariz. 85260 602-423-2946; Reg. Office: 3837 W. 127th St., Alsip, Ill. 60803 * 708-824-3060

D & D Disposal Service Transfer Station

County	Cook
Municipality	Chicago
Location	2251 S. Laflin St.
Location 🖀	312-225-6774
Hours of operation	Mon Fri.: 6 a.m 11 p.m.; Sat.: 6 a.m 2 p.m.
Wastes accepted	Municipal, C & D debris
Tipping fee	N/A
Owner	Allied Waste Transporation*
Operator	National Waste Services Inc./Loop Transfer*

^{*}A subsidiary of Allied Waste Industries Inc.

Facility Facts

Identification number	0316310014
Opened, year	1989
Facility acreage	5.6

Wastes Received: 1996, 1997, 1998

	Tons per year	Tons per day (average)
1996	313,200	1,205
1997	313,200	1,205
1998	313,200	1,205

Inspections

Facility inspected by	Illinois EPA, Maywood Regional Office & Chicago Department
	of Environment

Contacts

Owner	Operator
Allied Waste Transportation*	National Waste Services Inc./Loop Transfer*
2608 S. Damen Ave.	2401 S. Laflin St.
Chicago, Ill. 60608	Chicago, Ill. 60608
2 773-579-3600	3 12-942-0042

^{*}A subsidiary of Allied Waste Industries Inc., 15880 N. Greenway Hayden Loop, Suite 100, Scottsdale, Ariz. 85260 602-423-2946; Reg. Office: 3837 W. 127th St., Alsip, Ill. 60803 * 708-824-3060

DuKane Transfer Facility	(New)
---------------------------------	-------

County	DuPage
Municipality	West Chicago
Location	East of Powis Road, South of North Ave.
Location 🖀	630-587-5672
Hours of operation	Mon Fri.: 5 a.m 5 p.m.
Wastes accepted	Municipal
Tipping fee	\$40/ton
Owner	Brazos Nationwide Properties LP*
Operator	BFI Waste Systems of North America Inc.*

^{*}New owner 6-19-98.

Facility Facts

Identification number	0430905819
Opened, year	3-10-99
Facility acreage	6.3

Wastes Received: 1996, 1997, 1998

	Tons per year	Tons per day (average)
1996	N/A	N/A
1997	N/A	N/A
1998	N/A	N/A

Inspections

Facility inspected by Illinois EPA, Maywood Regional Office & DuPage County Solid Waste Management Department

Contacts

Owner Operator

Brazos Nationwide Properties LP*

2911 Turtle Creek Blvd., Suite 1240

Dallas, Tex. 75219

Carol Stream, Ill. 60186

214-522-7296

630-761-2820

^{*}A subsidiary of Browning-Ferris Industries Inc, 757 N. Eldridge, Houston, Texas 77079 * 281-870-8100.

DuPage Yard Waste Transfer Station	
County	DuPage
Municipality	West Chicago
Location	1195 W. Washington St.
Location 🖀	630-876-8900
Hours of operation	N/A
Wastes accepted	Landscape waste
Tipping fee	N/A
Owner	Bill Brown Enterprises
Operator	Bill Brown Enterprises

Facility Facts	
Identification numbe	r 0430905794
Opened, year	r 1996*
Facility acreage	e 1

^{*}Permitted to operate 4-17-96.

Wastes Received: 1996, 1997, 1998

	Tons per year	Tons per day (average)
1996	N/A	N/A
1997	20,000	100
1998	25,000	150

Inspections

Facility inspected by Illinois EPA, Maywood Regional Office & DuPage County Solid Waste Department

Contacts

Owner Operator

Bill Brown Enterprises
2 N. 035 Indian Knoll Road
1195 W. Washington St.
West Chicago, Ill. 60185

■ 630-876-8900
■ 630-876-8900

County	Will
Municipality	Bolingbrook
Location	449 Murphy Road
Location 🕿	630-898-3333
Hours of operation	Mon Sat.: 7:30 a.m 4:30 p.m.
Wastes accepted	Landscape waste (only)
Tipping fee	N/A
Owner	Joan Tameling
Operator	E.C. Rizzi & Assoc. Inc.

Facility Facts

Identification number	1974155082
Opened, year	1997*
Facility acreage	3.3

^{*}Permitted to operate 9-19-97.

Wastes Received: 1996, 1997, 1998

	Tons per year	Tons per day (average)
1996	N/A	N/A
1997	N/A	N/A
1998	N/A	N/A

Inspections

Facility inspected by Illinois EPA, Maywood Regional Office & Will County Land Use Department Waste Services Division

Contacts

Owner Operator

 Joan Tameling
 E.C. Rizzi & Assoc. Inc.

 7500 S. Madison St.
 31 W 310 Schoger Drive

 Willowbrook, Ill. 60521
 Naperville, Ill. 60564

 ☎ 630-323-7171
 ☎ 630-898-3333

Frank F. Kucera Co. Transfer Station	
County	Cook
Municipality	Cicero
Location	1800 S. Laramie
Location 🖀	708-652-0025
Hours of operation	Mon Sat.: 5 a.m 6 p.m.
Wastes accepted	Municipal
Tipping fee	\$50/ton

Frank F. Kucera Co.

Frank F. Kucera Co.

Facility Facts		
	Identification number	0310510004
	Opened, year	1984
	Facility acreage	2.35

Owner

Operator

Wastes Received: 1996, 1997, 1998		
	Tons per year	Tons per day (average)
1996	78,300	300
1997	78,300	300
1998	75,000	300

Inspections

Facility inspected by Illinois EPA, Maywood Regional Office

Contacts	
Owner	Operator
Frank F. Kucera Co.	Frank F. Kucera Co.
1800 S. Laramie	1800 S. Laramie
Cicero, Ill. 60804	Cicero, Ill. 60804
2 708-652-0025	2 708-652-0025

Great Lakes Disposal Transfer Station

County	Cook
Municipality	Blue Island
Location	13546 S. Western Ave.
Location 🖀	708-388-9999
Hours of operation	Mon Sat.: 6 a.m 6 p.m.
Wastes accepted	Municipal, recyclables
Tipping fee	N/A
Owner	Great Lakes Disposal Inc.*
Operator	Great Lakes Disposal Inc.*

^{*}Trust at First National Bank

Facility Facts

Identification number	0310240023
Opened, year	1991
Facility acreage	N/A

Wastes Received: 1996, 1997, 1998

	Tons per year	Tons per day (average)
1996	65,250	251
1997	65,250	251
1998	N/A	N/A

Inspections

Facility inspected by Illinois EPA, Maywood Regional Office

Operator

Contacts

Owner

 Great Lakes Disposal Inc.*
 Great Lakes Disposal Inc.*

 13546 S. Western Ave.
 13546 S. Western Ave.

 Blue Island, Ill. 60406
 Blue Island, Ill. 60406

 ☎ 708-388-9999
 ☎ 708-388-9999

^{*}Trust at First National Bank, 3101 W. 95th St., Evergreen Park 60642 * 709-422-6700

Groen Waste Transfer Station		
County	Cook	
Municipality	Blue Island	
Location	3100 W. Wireton Road	
Location 🖀	708-385-8252	
Hours of operation	Mon Fri.: 5 a.m 6 p.m.; Sat.: 6 a.m 4:15 p.m.	
Wastes accepted	Municipal, landscape waste, recyclables	
Tipping fee	N/A	
Owner	Illinois Development Corp.	

Facility Facts		
	Identification number	0310240006
	Opened, year	1981
	Facility acreage	N/A

Allied Waste Industries Inc.*

Operator

Wastes Received: 1996, 1997, 1998		
	Tons per year	Tons per day (average)
1996	235,419	906
1997	235,060	919
1998	N/A	N/A

Inspections

Facility inspected by Illinois EPA, Maywood Regional Office

Operator

Contacts Owner

Illinois Development Corp.

Allied Waste Industries Inc.*

137 E. 154th St.

3100 W. Wireton Road

South Holland, Ill. 60473

Blue Island, Ill. 60406

₹ 708-385-7232

₹ 708-385-8252

*Headquarters: 15880 N. Greenway Hayden Loop, Suite 100, Scottsdale, Ariz. 85260 * 602-423-2946; Regional office: 3837 W. 127th St., Alsip, Ill. 60803 * 708-824-3060

County	Cook
Municipality	Chicago
Location	6747 N. Elmhurst Road
Location 🕿	773-242-1977
Hours of operation	Mon Sat.: 5 a.m 5 p.m.
Wastes accepted	Municipal, C & D debris
Tipping fee	N/A
Owner	Groot Industries Inc.
Operator	Groot Industries Inc.

Identification number	0316760001
Opened, year	1983
Facility acreage	6

Wastes Received: 1996, 1997, 1998

	Tons per year	Tons per day (average)
1996	339,300	1,305
1997	339,300	1,305
1998	352,824	1,153

Inspections

Facility inspected by Illinois EPA, Maywood Regional Office & Chicago Department of Environment

Contacts

Owner Operator

Groot Industries Inc.

Groot Industries Inc.

1759 Elmhurst Road

Elk Grove Village, Ill. 60007

Groot Industries Inc.

1759 N. Elmhurst Road

Elk Grove Village, Ill. 60007

☎ 847-734-6406 **☎** 847-734-6406

Groot Industries/McCook Transfer Station	

County	Cook
Municipality	McCook
Location	8475 W. 53rd St.
Location 🕿	708-485-0900
Hours of operation	Mon Sat.: 24 hours/day (with 1 hour for cleanup)
Wastes accepted	Municipal, landscape waste, recyclables
Tipping fee	N/A
Owner	Groot Industries Inc.
Operator	Groot Industries Inc.

Identification number	0311740016
Opened, year	1988
Facility acreage	4.9

Wastes Received: 1996, 1997, 1998

	Tons per year	Tons per day (average)
1996	143,550	552
1997	127,039	407
1998	N/A	N/A

Inspections

Facility inspected by Illinois EPA, Maywood Regional Office

Operator

Contacts Owner

 Groot Industries Inc.
 Groot Industries Inc.

 1759 Elmhurst Road
 8475 W. 53rd St.

 Elk Grove Village, Ill. 60007
 McCook, Ill. 60525

 ★ 847-734-6406
 708-485-0900

	Homewood	Scavenger	Service	Transfer	Station
--	----------	-----------	---------	----------	---------

County	Cook
Municipality	East Hazel Crest
Location	17415 S. Ashland Ave.
Location 🕿	630-798-1004
Hours of operation	Mon Fri.: 5 a.m 4 p.m.
Wastes accepted	Municipal
Tipping fee	\$40/ton
Owner	Homewood Scavenger Service Inc.
Operator	Homewood Scavenger Service Inc.

Identification number	0310750002
Opened, year	1983
Facility acreage	1

Wastes Received: 1996, 1997, 1998

	Tons per year	Tons per day (average)
1996	104,400	402
1997	104,400	402
1998	103,480	380

Inspections

Facility inspected by Illinois EPA, Maywood Regional Office

Contacts

Owner

Homewood Scavenger Service Inc.

17415 S. Ashland Ave. East Hazel Crest, Ill. 60429

2 630-798-1004

Operator

Homewood Scavenger Service Inc.

17415 S. Ashland Ave. East Hazel Crest, Ill. 60429

2 630-798-1004

Lake Forest Transfer Facility (new)		
County	Lake	
Municipality	Lake Forest	
Location	1381 W. Kennedy Road-B	
Location 🖀	847-234-5499	
Hours of operation	Mon Fri.: 7:30 a.m 5 p.m.; Sat. 7:30 a.m noon	
Wastes accepted	Landscape waste	
Tipping fee	N/A	
Owner	City of Lake Forest	
Operator	DK Recycling Systems Inc.	

Facility Facts	
Identification number	0970805082
Opened, year	1998*
Facility acreage	<1

^{*}Newly permitted to operate on 1-28-98.

Wastes Received: 1996, 1997, 1998

	Tons per year	Tons per day (average)
1996	N/A	N/A
1997	N/A	N/A
1998	N/A	N/A

Inspections

Facility inspected by Illinois EPA, Maywood Regional Office & Lake County Health Department

Contacts

Owner Operator

City of Lake Forest

220 E. Deer Path

21 N. Skokie Highway

Lake Forest, Ill. 60045

847-615-4218

DK Recycling Systems Inc.

21 N. Skokie Highway

Lake Bluff, Ill. 60044

Land & Lakes Trans	sfer Station	(under dev	elopment)
--------------------	--------------	------------	-----------

County	Cook
Municipality	Chicago
Location	1258-1300 E. 138th St.
Location 🖀	847-825-5000
Hours of operation	N/A
Wastes accepted	Municipal
Tipping fee	N/A
Owner	Land & Lakes Co.
Operator	Land & Lakes Co.

Identification number	0316000008
Opened, year	N/A
Facility acreage	2

Wastes Received: 1996, 1997, 1998

	Tons per year	Tons per day (average)
1996	N/A	N/A
1997	N/A	N/A
1998	N/A	N/A

Inspections

Facility inspected by Illinois EPA, Maywood Regional Office & Chicago Department of Environment

Contacts

Owner

Operator

Land & Lakes Co.

123 N. Northwest Highway; P.O. Box 778

Park Ridge, Ill 60068

123 N. Northwest Highway, P.O. Box 778 Park Ridge, Ill 60068

2 847-825-5000

Land & Lakes Co.

Land Restoration Products Transfer Station		
County	Lake	
Municipality	Lake Bluff	
Location	30120 N. Skokie Highway	
Location 🖀	N/A	
Hours of operation	Mon Sat.: 7 a.m 7 p.m.	
Wastes accepted	Landscape waste	
Tipping fee	\$33/ton; \$12/cu. yd.	
Owner	MBL Development	
Operator	DK Recycling Systems Inc.	

Facility Facts	
Identification number	0970750013
Opened, year	1995*
Facility acreage	1.55

^{*}Permitted to operate 8-15-95.

Wastes Received: 1996, 1997, 1998

	Tons per year	Tons per day (average)
1996	4,644	18
1997	7,000	128*
1998	3,500	100

^{*128} operating days per year.

Inspections

Facility inspected by Illinois EPA, Maywood Regional Office & Lake County Health Department

Contacts

Owner Operator

 MBL Development
 DK Recycling Systems Inc.

 1031 Ashley Road
 21 N. Skokie Highway, Suite 106

 Lake Forest, Ill. 60045
 Lake Bluff, Ill. 60044

 ☎ 847-634-9561
 ☎ 847-234-5499

Liberty Waste/McCook Transfer Station (new)*

County	Cook
Municipality	McCook
Location	5100 S. Lawndale Ave.
Location 🖀	708-728-0331
Hours of operation	Mon Fri.: 6 a.m 6 p.m.; Sat.: 6 a.m noon
Wastes accepted	Municipal, landscape, used tires, recyclables, C & D debris
Tipping fee	N/A
Owner	Allied Waste Transportation*
Operator	Liberty Waste Transfer

^{*}A subsidiary of Allied Waste Industries Inc.

Facility Facts

Identification number	0311745027
Opened, year	1997*
Facility acreage	19

^{*} Operating permit issued 8-1-97.

Wastes Received: 1996, 1997, 1998

	Tons per year	Tons per day (average)
1996	N/A	N/A
1997	N/A	N/A
1998	197,000	850

Inspections

Facility inspected by Illinois EPA, Maywood Regional Office

Contacts

OwnerOperatorAllied Waste Transportation*Liberty Waste Transfer

2608 S. Damen Ave. 5100 S. Lawndale Ave. Chicago, Ill. 60608 McCook, Ill. 60525 ₹ 773-579-3600 ₹ 708-728-0331

^{*}A subsidiary of Allied Waste Industries Inc., 15880 N. Greenway Hayden Loop, Suite 100, Scottsdale, Ariz. 85260 * 602-423-2946; Reg. Office: 3837 W. 127th St., Alsip, Ill. 60803 * 708-824-3060

Medill Material Recovery & Recycling Facility

County	Cook
Municipality	Chicago
Location	1633 W. Medill Ave.
Location 🕿	773-883-5471
Hours of operation	Mon Fri.: 5 a.m 2 a.m. Sat. morning
Wastes accepted	Municipal
Tipping fee	\$20/ton
Owner	Chicago Department of Environment
Operator	Waste Management of Illinois Inc.*

^{*}A subsidiary of USA Waste Services Inc./Waste Management Inc. Midwest

Facility Facts

Identification number	0316075074
Opened, year	1995*
Facility acreage	5.4

^{*}Permitted to operate 10-27-95.

Wastes Received: 1996, 1997, 1998

	Tons per year	Tons per day (average)
1996	233,492*	898
1997	241,723	960
1998	243,000	972

^{*}Blue Bag recycling participant: diverted 31,902 tons of recyclables from landfills. **252 operating days per year

Inspections

Facility inspected by Illinois EPA, Maywood Regional Office & Chicago Department of Environment

Contacts

Owner Operator

Chicago Department of EnvironmentWaste Management of Illinois Inc.*30 N. LaSalle St., 25th Floor3033 Butterfield RoadChicago, Ill. 60602Oak Brook, Ill. 60521☎ 312-744-5711☎ 630-572-8800

^{*}A subsidiary of USA Waste Services Inc./Waste Management Inc. Midwest, 1001 Fannin, Suite 4000, Houston, Tex. 77002 * 713-512-6200

Mr. K's Garden & Material Center Transfer Station

County	Cook
Municipality	Park Ridge
Location	1440 W. Higgins Road
Location 🕿	847-692-2118
Hours of operation	Mon Fri.: 8 a.m 7 p.m.
Wastes accepted	Landscape waste
Tipping fee	N/A
Owner	Mr. K's Garden & Material Center
Operator	Mr. K's Garden & Material Center

Facility Facts

Identification number	0312460019
Opened, year	1996*
Facility acreage	2.19

^{*}Permitted to operate 5-17-96.

Wastes Received: 1996, 1997, 1998

	Tons per year	Tons per day (average)
1996	85,800	330
1997	85,800	330
1998	N/A	N/A

Inspections

Facility inspected by Illinois EPA, Maywood Regional Office

Contacts

Owner

Mr. K's Garden & Material Center 1440 W. Higgins Road

Park Ridge, Ill. 60068

2 847-692-2118

Operator

Mr. K's Garden & Material Center

1440 W. Higgins Road Park Ridge, Ill. 60068 ☎ 847-692-2118

National Recovery Transfer Station

County	Cook
Municipality	Chicago
Location	1750-1850 W. Carroll Ave.
Location 🖀	312-226-0092
Hours of operation	Mon Sat.: 24 hours
Wastes accepted	Municipal, recyclables
Tipping fee	N/A
Owner	National Waste Services Inc.*
Operator	National Waste Services Inc.*

^{*}A subsidiary of Allied Waste Industries Inc.

Facility Facts

Identification number	0316280012
Opened, year	1985
Facility acreage	1.7

Wastes Received: 1996, 1997, 1998

	Tons per year	Tons per day (average)
1996	234,900	903
1997	268,746	959
1998	273,840	978

Inspections

Facility inspected by	Illinois EPA, Maywood Regional Office & Chicago Department
	of Environment

Contacts Owner

	<u> </u>
National Waste Services Inc.*	National Waste Services Inc.*
2608 S. Damen Ave.	2608 S. Damen Ave.
Chicago, Ill. 60608	Chicago, Ill. 60608
2 773-579-3600	773-579-3600

^{*}A subsidiary of Allied Waste Industries Inc., 15880 N. Greenway Hayden Loop, Suite 100, Scottsdale, Ariz. 85260 * 602-423-2946; Reg. Office: 3837 W. 127th St., Alsip, Ill. 60803 * 708-824-3060

Operator

National/Speelman Transfer Station

County	Cook
Municipality	Chicago
Location	364 N. Green St.
Location 🖀	312-226-0092
Hours of operation	Mon Sat.: 5 a.m 5 p.m.
Wastes accepted	Municipal, recyclables
Tipping fee	N/A
Owner	National Waste Services Inc.*
Operator	National Waste Services Inc.*

^{*}A subsidiary of Allied Waste Industries Inc.

Facility Facts

Identification number	0316270025
Opened, year	1995*
Facility acreage	0.5

^{*}Permitted to operate 4-13-95.

Wastes Received: 1996, 1997, 1998

	Tons per year	Tons per day (average)
1996	104,400	402
1997	104,400	402
1998	105,363	403

Inspections

Facility inspected by	Illinois EPA, Maywood Regional Office & Chicago Department
	of Environment

Contacts

Owner	Operator
National Waste Services Inc.*	National Waste Services Inc.*
2608 S. Damen Ave.	2608 S. Damen Ave.
Chicago, Ill. 60650	Chicago, Ill. 60608
2 773-579-3600	2 773-579-3600

^{*}A subsidiary of Allied Waste Industries Inc., 15880 N. Greenway Hayden Loop, Suite 100, Scottsdale, Ariz. 85260 * 602-423-2946; Reg. Office: 3837 W. 127th St., Alsip, Ill. 60803 * 708-824-3060

Northwest Material Recovery & Recycling Facility

County	Cook
Municipality	Chicago
Location	750 N. Kilbourn Ave.
Location 🖀	773-473-6801
Hours of operation	Continuous from 5 a.m. Mon 5 p.m. Sat.
Wastes accepted	Municipal, landscape waste, recyclables
Tipping fee	N/A
Owner	Chicago Department of Environment
Operator	Waste Management of Illinois Inc.*

^{*}A subsidiary of USA Waste Services Inc./Waste Management Inc. Midwest

Facility Facts

Identification number	0316265018
Opened, year	1995*
Facility acreage	10

^{*}Permitted to operate 12-1-95.

Wastes Received: 1996, 1997, 1998

	Tons per year	Tons per day (average)
1996	326,612*	1,142
1997	308,782	1,225 **
1998	N/A	N/A

^{*}Blue bag recycling participant: diverted 23,651 tons of recyclables from landfills. **252 operating days per year

Inspections

Facility inspected by Illinois EPA, Maywood Regional Office & Chicago Department of Environment

Contacts

Owner Operator

Chicago Department of EnvironmentWaste Management of Illinois Inc.*30 N. LaSalle St., 25th Floor3033 Butterfield RoadChicago, Ill. 60602Oak Brook, Ill. 60521☎ 312-744-5711☎ 630-572-8800

^{*}A subsidiary of USA Waste Services Inc./Waste Management Inc. Midwest, 1001 Fannin, Suite 4000, Houston, Tex. 77002 * 713-512-6200

Ravenswood Disposal Service Transfer Station			
County	Cook		
Municipality	Chicago		
Location	200 N. Talman Ave.		
Location 🖀	773-776-7706		
Hours of operation	Mon Fri.: 6 a.m 11 p.m.; Sat.: 6 a.m 5 p.m.		
Wastes accepted	C & D debris		
Tipping fee	N/A		
Owner	Ravenswood Disposal Service Inc.		
Operator	Ravenswood Disposal Service Inc.		

Facility Facts	
Identification number	0316270011
Opened, year	1994
Facility acreage	1.6

Wastes Received: 1996, 1997, 1998		
	Tons per year	Tons per day (average)
1996	26,000	100
1997	26,000	100
1998	N/A	N/A

Inspections

Facility inspected by Illinois EPA, Maywood Regional Office & Chicago Department of Environment

Contacts

Owner Operator

Ravenswood Disposal Service Inc.

200 N. Talman Ave.

Chicago, Ill. 60612

Ravenswood Disposal Service Inc.

200 N. Talman Ave.

Chicago, Ill. 60612

2 773-776-7706 **2** 773-776-7706

Riverdale Recycling (New)		
County	Cook	
Municipality	Riverdale	
Location	13901 S. Ashland Ave.	
Location 🖀	708-597-3380	
Hours of operation	Mon Fri. 6 a.m 4 p.m.; Sat. 6 a.mnoon	
Wastes accepted	Municipal, recyclables	
Tipping fee	N/A	
Owner	Tri-State Disposal	
Operator	Tri-State Disposal	

Facility Facts		
	Identification number	0312580014
	Opened, year	1997*
	Facility acreage	11.5

^{*}Operating permit issued on 12-19-97.

Wastes Received: 1996, 1997, 1998

	Tons per year	Tons per day (average)
1996	N/A	N/A
1997	N/A	N/A
1998	N/A	N/A

Inspections

Facility inspected by Illinois EPA, Maywood Regional Office

Contacts

Owner

Tri-State Disposal 13701 S. Kostner Crestwood, Ill. 60445

2 708-388-9910

Operator

Tri-State Disposal
13701 S. Kostner
Crestwood, Ill. 60445
708-388-9910

Rolling Meadows Transfer Station (New)*

County	Cook
Municipality	Rolling Meadows
Location	3851 Berdnick St.
Location 🖀	N/A
Hours of operation	Mon Fri.: 6 a.m 6 p.m.; Sat. 6 a.m 1 p.m.
Wastes accepted	Municipal
Tipping fee	N/A
Owner	City of Rolling Meadows
Operator	BFI Waste Systems of North America Inc.*

^{*}A subsidiary of Browning-Ferris Industries, Inc.

Facility Facts

Identification number	0312730009
Opened, year	1991*
Facility acreage	2.5

^{*}Site re-opened 3-1-99; a new building was constructed.

Wastes Received: 1996, 1997, 1998

	Tons per year	Tons per day (average)
1996	3,000	12
1997	N/A	N/A
1998	N/A	N/A

Inspections

Facility inspected by Illinois EPA, Maywood Regional Office

Contacts

Owner

Operator

City of Rolling Meadows 3900 Berdnick St. Rolling Meadows, Ill. 60008

2 847-963-0500

BFI Waste Systems of North America Inc.*

3851 Berdnick St.

Rolling Meadows, Ill. 60008

2 847-776-7529

^{*}A subsidiary of Browning-Ferris Industries, Inc., 757 N. Eldridge, Houston, Texas 77079 * 281-870-8100.

Shred-All Recycling Systems Transfer Station

County	Cook
Municipality	Chicago
Location	1231 W. 42nd St.
Location 🖀	773-523-6900
Hours of operation	Mon Sat.: 23 hours daily - 3 a.m 2 a.m.
Wastes accepted	Municipal, recyclables
Tipping fee	N/A
Owner	Allied Waste Transportation*
Operator	National Waste Services Inc.*

^{*}A subsidiary of Allied Waste Industries Inc.

Facility Facts

Identification number	0316610042
Opened, year	1993
Facility acreage	2.89

Wastes Received: 1996, 1997, 1998

	Tons per year	Tons per day (average)
1996	342,000	1,315
1997	350,000	1,346
1998	338,000	1,340

Inspections

Facility inspected by Illinois EPA, Maywood Regional Office & Chicago Department of Environment

Contacts

Owner Operator

Allied Waste Transportation*

2608 S. Damen Ave.

Chicago, Ill. 60608

↑ 773-579-3600

National Waste Services Inc.*

2608 S. Damen Ave.

Chicago, Ill. 60608

↑ 773-579-3600

^{*}A subsidiary of Allied Waste Industries Inc., 15880 N. Greenway Hayden Loop, Suite 100, Scottsdale, Ariz. 85260 * 602-423-2946; Reg. Office: 3837 W. 127th St., Alsip, Ill. 60803 * 708-824-3060

Speedway Disposal & Recycling		
County	Kane	
Municipality	Elburn	
Location	1 N. 138th Linlar St.	
Location 🖀	630-232-4377	
Hours of operation	Mon Fri.: 6 a.m 5 p.m.; Sat.: 8 a.m noon	
Wastes accepted	Municipal	
Tipping fee	\$50/ton	

New Horizons Ltd.

Speedway Disposal & Recycling

Facility Facts		
Idea	ntification number	0898030004
	Opened, year	1992
	Facility acreage	4.7

Owner

Operator

Wastes Received: 1996, 1997, 1998		
	Tons per year	Tons per day (average)
1996	52,200	201
1997	56,000	215
1998	91,000	350

Inspections

Facility inspected by Illinois EPA, Maywood Regional Office

Owner	Operator
New Horizons Ltd.	Speedway Disposal & Recycling
Box 461	P.O. Box 461
Geneva, III. 60134	Geneva, III. 60134
6 30-232-4377	630-232-7070

County	Cook
Municipality	Park Forest
Location	20 South St.
Location 🖀	708-748-8381
Hours of operation	Mon Fri.: 6 a.m 4 p.m.
Wastes accepted	Municipal
Tipping fee	\$40/ton
Owner	Homewood Scavenger Service Inc.
Operator	Homewood Scavenger Service Inc.

Identification number	0314740001
Opened, year	1981
Facility acreage	3.84

Wastes Received: 1996, 1997, 1998

	Tons per year	Tons per day (average)
1996	91,350	351
1997	91,350	351
1998	94,120	362

Inspections

Facility inspected by Illinois EPA, Maywood Regional Office

Contacts

Owner

Homewood Scavenger Service Inc.

17415 S. Ashland Ave. East Hazel Crest, Ill. 60429

2 708-798-1004

Operator

Homewood Scavenger Service Inc.

17415 S. Ashland Ave.

East Hazel Crest, Ill. 60429

2 708-798-1004

Suburban Transfer Station*	
County	Cook
Municipality	Crestwood
Location	4330 W. 137th Place
Location 🖀	708-389-6389
Hours of operation	Mon Fri.: 5 a.m 10 p.m.; Sat.: 5 a.m 3 p.m.
Wastes accepted	Municipal, landscape waste, recyclables
Tipping fee	N/A
Owner	Illinois Recycling Services
Operator	Illinois Recycling Services
*Formerly USA Waste Services Crestwood Transfer Station.	
Facility Facts	
Identification number	0310600001
Opened, year	1981
Facility acreage	3.04

Wastes Received: 1996, 1997, 1998		
	Tons per year	Tons per day (average)
1996	114,400	440
1997	134,112	479
1998	N/A	N/A

Inspections

Facility inspected by Illinois EPA, Maywood Regional Office

Contacts		
Owner	Operator	
Illinois Recycling Services	Illinois Recycling Services	
13740 S. Kostner	4330 W. 137th Place	
Crestwood, Ill. 60445	Crestwood, Ill. 60445	
2 708-389-6312	2 708-389-6375	

TCD Services Transfer Station (Closed)

County	Will
Municipality	Wilmington
Location	Route 53 & Coal City Road
Location 🕿	N/A
Hours of operation	Mon Fri.: 7 a.m 5 p.m.
Wastes accepted	Municipal, landscape waste (separated), recyclables
Tipping fee	N/A
Owner	Waste Management of Illinois Inc.*
Operator	Waste Management of Illinois Inc.*

^{*}A subsidiary of USA Waste Services Inc./Waste Management Inc. Midwest

Facility Facts

Identification number	1971100003
Opened, year	1980 - 1998
Facility acreage	5.9

Wastes Received: 1996, 1997, 1998

	Tons per year	Tons per day (average)
1996	13,833	53
1997	13,833	53
1998	N/A	N/A

Inspections

Facility inspected by	Illinois EPA, Maywood Regional Office & Will County Land
	Use Department Waste Services Division

Contacts

Owner	Operator
Waste Management of Illinois Inc.*	Waste Management of Illinois Inc.*
3003 Butterfield Road	3033 Butterfield Road
Oak Brook, Ill. 60521	Oak Brook, Ill. 60521
6 30-572-8800	630-562-8800

^{*}A subsidiary of USA Waste Services Inc./Waste Management Inc. Midwest, 1001 Fannin, Suite 4000, Houston, Tex. 77002 * 713-512-6200

United Disposal of Bradley Transfer Station

County	Kankakee
Municipality	Bradley
Location	1000 E. Liberty
Location 🖀	815-933-0081
Hours of operation	Mon Sat.: 6 a.m 5 p.m.
Wastes accepted	Municipal
Tipping fee	N/A
Owner	United Disposal of Bradley Inc.
Operator	United Disposal of Bradley Inc.

^{*}Trust #0799, Municipal Trust & Savings Bank

Facility Facts

Identification number	0910200013
Opened, year	1995*
Facility acreage	4.7

^{*}Permitted to operate 1-19-95.

Wastes Received: 1996, 1997, 1998

	Tons per year	Tons per day (average)
1996	16,965	65
1997	16,965	65
1998	N/A	N/A

Inspections

Facility inspected by Illinois EPA, Maywood Regional Office & Kankakee County Health Department

Contacts

Owner Operator

United Disposal of Bradley Inc.
United Disposal of Bradley Inc.
1000 E. Liberty
1000 E. Liberty

☎ 815-933-0081 **☎** 815-933-0081 Fax: N/A Fax: N/A

^{*}Trust #0799, Municipal Trust & Savings Bank, Box 146, Bourbonnais, Ill. 60914 * 815-226-9803

USA Waste Services/Chicago Transfer Station

County	Cook
Municipality	Chicago
Location	16 W. 64th St.
Location 🖀	773-994-6031
Hours of operation	Mon Fri.: 7 a.m 2 p.m.
Wastes accepted	Municipal
Tipping fee	N/A
Owner	Allied Waste Transportation*
Operator	National Waste Services Inc.*

^{*}A subsidiary of Allied Waste Industries Inc.

Facility Facts

Identification number	0316680003
Opened, year	1986
Facility acreage	6

Wastes Received: 1996, 1997, 1998

	Tons per year	Tons per day (average)
1996	195,750	753
1997	195,750	753
1998	195,750	753

Inspections

Facility inspected by	Illinois EPA, Maywood Regional Office & Chicago Department
	of Environment

Contacts

Owner	Operator

Allied Waste Transportation*

2608 S. Damen Ave.

Chicago, Ill. 60608

↑ 773-579-3600

National Waste Services Inc.*

16 W. 64th St.

Chicago, Ill. 60621

↑ 773-994-6031

^{*}A subsidiary of Allied Waste Industries Inc., 15880 N. Greenway Hayden Loop, Suite 100, Scottsdale, Ariz. 85260 * 602-423-2946; Reg. Office: 3837 W. 127th St., Alsip, Ill. 60803 * 708-824-3060

Waste Mgt.-Metro/Chicago Transfer Station

County	Cook
Municipality	Chicago
Location	1500 N. Hooker St.
Location 2	312-994-6031
Hours of operation	Mon Sat.: 24 hours daily
Wastes accepted	Municipal
Tipping fee	\$45/ton
Owner	Waste Management of Illinois Inc.*
Operator	Waste Management of Illinois Inc.*

^{*}A subsidiary of USA Waste Services Inc./Waste Management Inc. Midwest

Facility Facts

Identification number	0316000052
Opened, year	1981
Facility acreage	7.95

Wastes Received: 1996, 1997, 1998

	Tons per year	Tons per day (average)
1996	417,600	1,606
1997	313,347	1,275
1998	338,472	1,382

Inspections

Facility inspected by	Illinois EPA, Maywood Regional Office & Chicago Department
	of Environment

Contacts

Owner	Operator

Waste Management of Illinois Inc.*Waste Management of Illinois Inc.*3003 Butterfield Road1500 N. Hooker St.Oak Brook, Ill. 60521Chicago, Ill. 60651☎ 630-572-8800☎ 312-994-6031

^{*}A subsidiary of USA Waste Services Inc./Waste Management Inc. Midwest, 1001 Fannin, Suite 4000, Houston, Tex. 77002 * 713-512-6200

Waste Mgt.-Metro/Stickney Transfer Station

County	Cook
Municipality	Stickney
Location	39th Street and Laramie Avenue
Location 🖀	708-656-5350
Hours of operation	Mon Sat.: 12 a.m 4:30 p.m.
Wastes accepted	Municipal
Tipping fee	\$45/ton
Owner	Waste Management of Illinois Inc.*
Operator	Waste Management of Illinois Inc.*

^{*}A subsidiary of USA Waste Services Inc./Waste Management Inc. Midwest

Facility Facts

Identification number	0313000001
	1980
Facility acreage	9.27

Wastes Received: 1996, 1997, 1998

	Tons per year	Tons per day (average)
1996	313,200	1,205
1997	412,098	1,760
1998	452,582	1,780

Inspections

Facility inspected by Illinois EPA, Maywood Regional Office

Operator

Contacts

Owner

-

Waste Management of Illinois Inc.*

3003 Butterfield Road

3815 S. Laramie Ave.

Oak Brook, Ill. 60521

Stickney, Ill. 60650

₹ 708-656-5350

^{*}A subsidiary of USA Waste Services Inc./Waste Management Inc. Midwest, 1001 Fannin, Suite 4000, Houston, Tex. 77002 * 713-512-6200

Waste Mgt.-Northwest/Wheeling Transfer Station

County	Cook
Municipality	Wheeling
Location	350 Sumac Road, Box 396
Location 🖀	847-520-7200
Hours of operation	Mon Fri.: 5 a.m 6:30 p.m.; Sat.: 6 a.m noon
Wastes accepted	Municipal, recyclables
Tipping fee	\$43.50/ton
Owner	Waste Management of Illinois Inc.*
Operator	Waste Management of Illinois Inc.*

^{*}A subsidiary of USA Waste Services Inc./Waste Management Inc. Midwest

Facility Facts

Identification number	0313240004
Opened, year	1984
Facility acreage	1.32

Wastes Received: 1996, 1997, 1998

	Tons per year	Tons per day (average)
1996	261,000	1,004
1997	261,000	1,004
1998	275,000	1,074

Inspections

Facility inspected by Illinois EPA, Maywood Regional Office

Contacts

Owner

Waste Management of Illinois Inc.*

3003 Butterfield Road Oak Brook, Ill. 60521 **☎** 630-572-8800

Operator

Waste Management of Illinois Inc.* 350 Sumac Road, P.O. Box 396

Wheeling, Ill. 60090 **☎** 847-520-7200

^{*}A subsidiary of USA Waste Services Inc./Waste Management Inc. Midwest, 1001 Fannin, Suite 4000, Houston, Tex. 77002 * 713-512-6200

Waste Mgt.-South Suburbs/Recycle America

County	Cook
Municipality	Alsip
Location	11549 S. Austin
Location 🖀	708-422-2225
Hours of operation	Mon Fri.: 2 a.m 8 p.m.
Wastes accepted	Recyclables
Tipping fee	N/A
Owner	Waste Management of Illinois Inc.*
Operator	Waste Management of Illinois Inc.*

^{*}A subsidiary of USA Waste Services Inc./Waste Management Inc. Midwest

Facility Facts

Identification number	0313360003
Opened, year	1982
Facility acreage	1.8

Wastes Received: 1996, 1997, 1998

	Tons per year	Tons per day (average)
1996	91,350	351
1997	91,350	351
1998	131,893	507

Inspections

Facility inspected by Illinois EPA, Maywood Regional Office

Contacts

Owner Operator

Waste Management of Illinois Inc.* Waste Management of Illinois Inc.*

^{*}A subsidiary of USA Waste Services Inc./Waste Management Inc. Midwest, 1001 Fannin, Suite 4000, Houston, Tex. 77002 * 713-512-6200

West Cook Transfer Station (ne	ew)
--------------------------------	-----

County	Cook
Municipality	Forest View
Location	6201 W. Canal Bank Road
Location 🕿	708-458-0521
Hours of operation	Mon Fri.: 6 a.m 5 p.m.; Sat.: 7 a.m noon
Wastes accepted	Municipal
Tipping fee	\$35/ton
Owner	Foster Wheeler Midwest
Operator	Midwest Transfer Services Inc.

Identification number	0310930005
Opened, year	1997*
Facility acreage	4.96

^{*}Began accepting wastes in summer 1997 at a rate of 100-150 tons per day.

Wastes Received: 1996, 1997, 1998

	Tons per year	Tons per day (average)
1996	N/A	N/A
1997	N/A	N/A
1998	113,760	406

Inspections

Facility inspected by Illinois EPA, Maywood Regional Office

Contacts

Owner

Operator

Foster Wheeler Midwest Perryville Corporate Park Clinton, N.Jer. 08809 708-396-0100 Midwest Transfer Services Inc.

Box 49

Mokena, Ill. 60448 **☎** 708-458-0521

Wheeling Township Transfer Station		
County	Cook	
Municipality	Glenview	
Location	1151 Des Plaines River Road	
Location 		
Hours of operation Mon Fri.: 6 a.m 9 p.m.; Sat.: 6 a.m noon		
Wastes accepted	Municipal, landscape waste	
Tipping fee	N/A	
Owner	Solid Waste Agency of Northern Cook Co.	
Operator	Groot Recycling & Waste Services Inc.	

Facility Facts	
Identification number	0310630059
Opened, year	1994
Facility acreage	7

	Tons per year	Tons per day (average)
1996	250,038	962
1997	286,000	1,000*
1998	266,079	1,023
	266,079 ting days per year	1,023

Inspections

Facility inspected by Illinois EPA, Maywood Regional Office

Contacts Owner

Solid Waste Agency of Northern Cook Co.

1616 E. Golf Road Des Plaines, Ill. 60016

2 847-296-9200

Operator

Groot Recycling & Waste Services Inc.

1759 Elmhurst Road

Elk Grove Village, Ill. 60007

2 773-242-1977

CDT Landfill Corp. Compost Facility	
County	Will
Municipality	Joliet
Location	2851 Mound Road
Location 2	815-741-0736
Hours of operation	Mon Fri.: 6 a.m 4 p.m.
Wastes Accepted	Grass, Leaves, Brush
Owner	CDT Landfill Corp.
Operator	CDT Landfill Corp.

Facility Facts		
	Identification number	1978170005
	Date/Year Open - Date/Year Closed	7-31-95/6-7-96 -
	Permit Expires	7-31-00
	Facility Inspected By	Will County Waste Services Division & Illinois EPA, Maywood
		Regional Office

Landsca	pe Waste Received (cu. yds): 199	7 & 1998	
	Grass	Leaves	Brush
	cu. yds.	cu. yds.	cu. yds.
1997	27,820	2,366	10,445
1998	47,959*	19,060	21,814*

^{*} Grass and brush was delivered co-mingled; Estimated 70% grass and 30% brush this year.

Total Landscape Waste Received (tons): 1997 & 1998

1997 tons per year 15,591 30,458 1998 tons per year

1998 Amounts Used/Sold (cubic yards)		
	Composted	Chipped/Shredded
Land Reclamation	0	0
Daily Landfill Cover	0	0
Final Landfill Cover	0	0
Landscaping	23,092	651
Land Application at Agronomic Rates	0	0
Other	0	0
TOTAL	23,092	651

Contacts

Owner	Operator
CDT Landfill Corp.	CDT Landfill Corp.
2851 Mound Road	2851 Mound Road
Joliet, Ill. 60436	Joliet, Ill. 60436
8 815-741-0736	2 815-741-0736

Chicago Botanic Garden	
County	Cook
Municipality	Glencoe
Location	Southeast of Skokie Lagoon Preserve
Location 2	847-835-5500
Hours of operation	Mon Fri.: 7 a.m 2:30 p.m.
Wastes Accepted	Grass, Leaves, Brush
Owner	Cook County Forest Preserve Dist.
Operator	Chicago Botanic Garden

Facility Facts		
	Identification number	0310990003
Date/Year Open - Date/Year Closed		6-5-90 -
	Permit Expires	3-1-03
	Facility Inspected By	Illinois EPA, Maywood Regional Office

Landscap	Landscape Waste Received (cu. yds): 1997 & 1998		
	Grass	Leaves	Brush
	cu. yds.	cu. yds.	cu. yds.
1997	2,039	2,185	3,059
1998	1,401	1,571	3,712

Total Landscape Waste Received (tons): 1997 & 1998		
1997 tons per year	1,711	
1998 tons per year	1,431	

1998 Amounts Used/Sold (cubic yards)		
	Composted	Chipped/Shredded
Land Reclamation	0	0
Daily Landfill Cover	0	0
Final Landfill Cover	0	0
Landscaping	0	5,107
Land Application at Agronomic Rates	0	0
Other	0	0
TOTAL	0	5,107

All amounts received were shredded and used for mulch for landscaping, not composted.

Contacts					
)		-		- 4 -
		വ	1	а	

OwnerOperatorCook County Forest Preserve Dist.Chicago Botanic Garden

536 N. Harlem Ave. Box 400
River Forest, Ill. 60305 Glencoe, Ill. 60022

₹ 773-261-8400 ₹ 847-835-5500

CID RDF #4 Compost Facility (New)

County	Cook
Municipality	Chicago
Location	138th Street & I-94 (Calumet Expressway)
Location 🕿	773-646-3099
Hours of operation	Mon Sat.: 7 a.m 5 p.m.
Wastes Accepted	Landscape waste, mixed municipal waste
Owner	Waste Management of Illinois Inc.*
Operator	Waste Management of Illinois Inc.*

^{*}A subsidiary of USA Waste Services Inc./Waste Management Inc. Midwest

Facility Facts		
	Identification number	0310390001
	Date/Year Open - Date/Year Closed	7-21-98 -
	Permit Expires	7-1-03
	Facility Inspected By	Chicago Dept. of Environment & Illinois EPA, Maywood
		Regional Office

Landsca	Landscape Waste Received (cu. yds): 1997 & 1998				
	Grass	Leaves	Brush		
	cu. yds.	cu. yds.	cu. yds.		
1997	N/A	N/A	N/A		
1998	N/A	N/A	N/A		

Landscape waste components not itemized.

Total Landscape Waste Received (tons): 1997 & 1998

1997 tons per year	N/A
1998 tons per year	3,916

1998 Amounts Used/Sold (cubic yards)

	Composted	Chipped/Shredded
Land Reclamation	N/A	N/A
Daily Landfill Cover	N/A	N/A
Final Landfill Cover	N/A	N/A
Landscaping	N/A	N/A
Land Application at Agronomic Rates	N/A	N/A
Other	N/A	N/A
TOTAL	N/A	N/A

Contacts

Owner Operator

Waste Management of Illinois Inc.* Waste Management of Illinois Inc.*

P.O. Box 1309 P.O. Box 1309

Calumet City, Ill. 60409 Calumet City, Ill. 60409

2 773-646-3099 **2** 773-646-3099

*A subsidiary of USA Waste Services Inc./Waste Management Inc. Midwest, 1001 Fannin, Suite 4000, Houston, Tex. 77002 * 713-512-6200

Crystal Lake Composting	
County	McHenry
Municipality	Crystal Lake
Location	Woodstock St. & Walkup Ave.
Location 🖀	815-459-2020
Hours of operation	1st & 3rd Sats.: 9 a.m 4 p.m. March-Nov.
Wastes Accepted	Leaves, Brush
Owner	City of Crystal Lake, Engineering Dept.
Operator	City of Crystal Lake, Engineering Dept.

Facility Facts		
	Identification number	1110150034
	Date/Year Open - Date/Year Closed	6-5-92 -
	Permit Expires	6-12-00
	Facility Inspected By	McHenry County Health Dept. & Illinois EPA, Maywood
		Regional Office

Landsca	Landscape Waste Received (cu. yds): 1997 & 1998			
	Grass	Leaves	Brush	
	cu. yds.	cu. yds.	cu. yds.	
1997	0	9,852	8,141	
1998	0	8,542	7,008	

Total Landscape Waste Received (tons): 1997 & 1998		
1997 tons per year	3,191	
1998 tons per year	2,759	

1998 Amounts Used/Sold (cubic yards)		
	Composted	Chipped/Shredded
Land Reclamation	0	0
Daily Landfill Cover	0	0
Final Landfill Cover	0	0
Landscaping	550	700
Land Application at Agronomic Rates	0	0
Other	0	0
TOTAL	550	700

Contacts Owner Operator City of Crystal Lake, Engineering Dept. Box 597 Crystal Lake, Ill. 60014 Crystal Lake, Ill. 60014 Crystal Lake, Ill. 60014

2 815-459-2020

2 815-459-2020

DK-Lake Bluff	
County	Lake
Municipality	Lake Bluff
Location	664 Rockland Road
Location 2	847-234-0774
Hours of operation	Mon Fri.: 7 a.m 5 p.m.; Sat.: 7 a.m noon
Wastes Accepted	Grass, Leaves, Brush
Owner	Village of Lake Bluff
Operator	DK Recycling Systems Inc.

Facility Facts		
	Identification number	0970750012
	Date/Year Open - Date/Year Closed	8-2-95 -
	Permit Expires	7-25-00
Facility Inspected By		Lake County Health Dept. & Illinois EPA, Maywood Regional
		Office

Landscape Waste Received (cu. yds): 1997 & 1998				
	Grass	Leaves	Brush	
	cu. yds.	cu. yds.	cu. yds.	
1997	2,846	1,259	1,369	
1998	3,195	2,481	2,459	

Total Landscape Waste Received (tons): 1997 & 1998		
1997 tons per year	1,596	
1998 tons per year	2,143	

1998 Amounts Used/Sold (cubic yards)		
	Composted	Chipped/Shredded
Land Reclamation	0	0
Daily Landfill Cover	0	0
Final Landfill Cover	0	0
Landscaping	2,670	0
Land Application at Agronomic Rates	0	0
Other	0	0
TOTAL	2,670	0

Contacts Owner Operator Village of Lake Bluff 40 E. Center St. Lake Bluff, Ill. 60044 Lake Bluff, Ill. 60044

≅ 847-866-2940 **≅** 847-234-5499

Elgin Compost Facility

County	Kane
Municipality	Elgin
Location	South McLean Blvd., South of Route 20
Location 🖀	847-697-3160
Hours of operation	N/A
Wastes Accepted	Leaves from Elgin's autumn collection*
Owner	City of Elgin
Operator	City of Elgin

^{*}Accepts and processes only leaves collected in Elgin's autumn leaf collection program.

Facility	Facts

Tuestie, Tuest	
Identification number	0894380047
Date/Year Open - Date/Year Closed	9-12-91 -
Permit Expires	2-15-01
Facility Inspected By	Illinois EPA, Maywood Regional Office

Landscape	e Waste Received (cu. yds): 19	97 & 1998	
	Grass	Leaves	Brush
	cu. yds.	cu. yds.	cu. yds.
1997	0	12,995	0
1998	0	13,690	0

Total Landscape Waste Received (tons): 1997 & 1998

1997 tons per year	2,599	
1998 tons per year	2,738	

1998 Amounts Used/Sold (cubic yards)		
	Composted	Chipped/Shredded
Land Reclamation	0	0
Daily Landfill Cover	0	0
Final Landfill Cover	0	0
Landscaping	0	0
Land Application at Agronomic Rates	2,882	0
Other	0	0
TOTAL	2.882	0

Contacts

Owner	Operator
City of Elgin	City of Elgin
150 Dexter Court	150 Dexter Court
Elgin, Ill. 60120	Elgin, Ill. 60120
8 47-931-5955	2 847-931-5955

Environtech Compost Facility (Closed) County Grundy Municipality Morris

Location

Location 815-942-1800

Hours of operation N/A

Wastes Accepted N/A

Operator

Facility Inspected By

Owner Environtech Inc.*

*A subsidiary of American Disposal Services of Illinois

Facility Facts

Identification number	0638140002
Date/Year Open - Date/Year Closed	12-22-89 - 1997
Permit Expires	N/A

Illinois EPA, Maywood Regional Office

1800 N. Ashley Road

Environtech Inc.*

Landscape Waste Received (cu. yds): 1997 & 1998 Grass cu. yds. Leaves cu. yds. Brush cu. yds. 1997 12 3 <1</td> 1998 0 0 0

Total Landscape Waste Received (tons): 1997 & 1998

1997 tons per year	6	
1998 tons per year	0	

998 Amounts Used/Sold (cubic yards)		
	Composted	Chipped/Shredded
Land Reclamation	N/A	N/A
Daily Landfill Cover	N/A	N/A
Final Landfill Cover	N/A	N/A
Landscaping	N/A	N/A
Land Application at Agronomic Rates	N/A	N/A
Other	N/A	N/A
TOTAL	N/A	N/A

Contacts

Owner Operator

Environtech Inc.*

1800 N. Ashley Road

Morris, Ill. 60450

■ 815-942-1800

Environtech Inc.*

1800 N. Ashley Road

Morris, Ill. 60450

■ 815-942-1800

^{*}A subsidiary of American Disposal Services of Illinois, RR 3, Box 646, Pontiac, Ill. 61764 * 815-844-3911

Green Organics Inc.*	
County	Kendall
Municipality	Bristol
Location	1270 E. Beecher
Location 🖀	630-553-6409
Hours of operation	Mon Fri.: 7 a.m 4 p.m.; Sat.: 7 a.m noon
Wastes Accepted	Grass, Leaves, Brush*
Owner	Scotts/Hydroponex
Operator	O.M. Scott & Sons Co.
*Formerly Scotts Composting	

Facility Facts	
Identification number	0938010005
Date/Year Open - Date/Year Closed	N/A - N/A
Permit Expires	N/A
Facility Inspected By	Illinois EPA, Maywood Regional Office

Landscape Waste Received (cu. yds): 1997 & 1998				
	Grass	Leaves	Brush	
	cu. yds.	cu. yds.	cu. yds.	
1997	29,593	24,680	13,926	
1998	2,000	64,546	3,787	

Total Landscape Waste Received (tons): 1997 & 1998			
1997 tons per year	18,862		
1998 tons per year	20,731		

1998 Amounts Used/Sold (cubic yards)				
	Composted	Chipped/Shredded		
Land Reclamation	0	0		
Daily Landfill Cover	0	0		
Final Landfill Cover	0	0		
Landscaping	0	0		
Land Application at Agronomic Rates	0	0		
Other	0	0		
TOTAL	34,320	2,613		

^{*}Landscape waste & chipped brush transported off site for bagging purposes.

Owner	Operator	
Scotts/Hydroponex	O.M. Scott & Sons Co.	
23580 Bluff Road	14310 Scottslawn Road	
Channahon, Ill. 60410	Maryville, Ohio 43041	
☎ N/A	2 800-521-7473	

Hazel Crest Composting		
	County	Cook

Location 2600 W. 170th Place

Hazel Crest

 Location ☎
 708-335-9620

 Hours of operation
 Wed.: 1 p.m. - 7 p.m.; Sat.-Sun.: 9 a.m. - 4 p.m.

Municipality

Wastes Accepted Grass, Leaves, Brush

Owner Village of Hazel Crest
Operator Village of Hazel Crest

Facility Facts

Identification number0311170002Date/Year Open - Date/Year Closed6-27-90 -

Permit Expires 5-1-04

Facility Inspected By Illinois EPA, Maywood Regional Office

Landscape Waste Received (cu. yds): 1997 & 1998

Editabeti pe Waste Received (ca. yas). 1991 & 1990				
	Grass	Leaves	Brush	
	cu. yds.	cu. yds.	cu. yds.	
1997	N/A	N/A	N/A	
1998	4,109	4,333	2,656	

Grass volume = 1,644 tons; Leaves volume = 867 tons; Brush volume = 398 tons

Total Landscape Waste Received (tons): 1997 & 1998

 1997 tons per year
 4,109

 1998 tons per year
 2,909

1998 Amounts Used/Sold (cubic yards)

770 Amounts Oscu/Boid (cubic yards)		
	Composted	Chipped/Shredded
Land Reclamation	0	0
Daily Landfill Cover	0	0
Final Landfill Cover	0	0
Landscaping	2,247	4,579
Land Application at Agronomic Rates	0	0
Other	0	0
TOTAL	2,247	4,579

Contacts

Owner Operator

 Village of Hazel Crest
 Village of Hazel Crest

 3000 W. 170th Place
 3000 W. 170th Place

 Hazel Crest, Ill. 60429
 Hazel Crest, Ill. 60429

 ☎ 708-335-9600
 ☎ 708-335-9600

James Park Leaf Compost	
Coun	ty Cook
Municipali	ty Evanston
Location	on 2222 Oakton St.
Location 7	N/A
Hours of operation	on N/A

Grass, Leaves, Brush

City of Evanston

City of Evanston

Wastes Accepted

Owner

Operator

Facility Facts		
	Identification number	0310810013
]	Date/Year Open - Date/Year Closed	8-10-90 -
	Permit Expires	8-1-03
	Facility Inspected By	Illinois EPA, Maywood Regional Office

Landscape Waste Received (cu. yds): 1997 & 1998			
	Grass	Leaves	Brush
	cu. yds.	cu. yds.	cu. yds.
1997	501	3,260	190
1998	819	5,332	311

Total Landscape Waste Received (tons): 1997 & 1998		
1997 tons per year	1,186	
1998 tons per year	1,939	_

1998 Amounts Used/Sold (cubic yards)				
	Composted	Chipped/Shredded		
Land Reclamation	0	0		
Daily Landfill Cover	0	0		
Final Landfill Cover	0	0		
Landscaping	2,154	0		
Land Application at Agronomic Rates	0	0		
Other	0	0		
TOTAL	2,154	0		

Daily Landfill Cover	0	0
Final Landfill Cover	0	0
Landscaping	2,154	0
Land Application at Agronomic Rates	0	0
Other	0	0
TOTAL	2,154	0
Contacts		

Operator City of Evanston City of Evanston 2100 Ridge Ave. 2100 Ridge Ave. Evanston, Ill. 60201 Evanston, Ill. 60201 **2** 847-866-2940 **2** 847-866-2940

Owner

Lake Bluff Municipal #2 Compost Facility		
County Lake		
Municipality Lake Bluff		
Location 664 Rockland Road		
Location 847-234-0774		
Hours of operation	Mon Fri.: 7 a.m 5 p.m.; Sat.: 7 a.m noon	

Grass, Leaves, Brush

Village of Lake Bluff

DK Recycling Systems Inc.

Wastes Accepted

Owner

Operator

Facility Facts		
	Identification number	0970750002
	Date/Year Open - Date/Year Closed	4-2-90 -
	Permit Expires	10-1-02
	Facility Inspected By	Lake County Health Dept. & Illinois EPA, Maywood Regional
		Office

Landscap	Landscape Waste Received (cu. yds): 1997 & 1998		
	Grass	Leaves	Brush
	cu. yds.	cu. yds.	cu. yds.
1997	1,708	756	821
1998	1,148	1,137	382

Total Landscape Waste Received (tons): 1997 & 1998		
1997 tons per year	958	
1998 tons per year	744	

1998 Amounts Used/Sold (cubic yards)		
	Composted	Chipped/Shredded
Land Reclamation	0	0
Daily Landfill Cover	0	0
Final Landfill Cover	0	0
Landscaping	750	0
Land Application at Agronomic Rates	0	0
Other	0	0
TOTAL	750	0

TOTAL 750 0 Contacts Owner Operator Village of Lake Bluff DK Recycling Systems Inc.

 40 E. Center Ave.
 11 N. Skokie Highway

 Lake Bluff, Ill. 60044
 Lake Bluff, Ill. 60044

 ☎ 847-866-2940
 ☎ 847-234-5499

Lake Forest Recycling & Compost Center		
County	Lake	
Municipality	Lake Forest	
Location	Route 60; 1381 W. Kennedy Road	
Location 2	N/A	
Hours of operation	Mon Fri.: 10 a.m 4 p.m.	
Wastes Accepted	Grass, Leaves, Brush	
Owner	City of Lake Forest	
Operator	DK Recycling Systems Inc.	

Facility Facts		
	Identification number	0970800005
	Date/Year Open - Date/Year Closed	1993 -
	Permit Expires	12-01-02
	Facility Inspected By	Lake County Health Dept. & Illinois EPA, Maywood Regional
		Office

Landscap	Landscape Waste Received (cu. yds): 1997 & 1998		
	Grass	Leaves	Brush
	cu. yds.	cu. yds.	cu. yds.
1997	5,257	5,256	2,628
1998	7,926	7,009	4,488

1998 Amounts Used/Sold (cubic yards)		
	Composted	Chipped/Shredded
Land Reclamation	0	0
Daily Landfill Cover	0	0
Final Landfill Cover	0	0
Landscaping	5,907	0
Land Application at Agronomic Rates	0	0
Other	0	0
TOTAL	5,907	0

Contacts Owner Operator City of Lake Forest DK Recycling Systems Inc.

 220 E. Deer Path
 11 N. Skokie Highway

 Lake Forest, Ill. 60845
 Lake Bluff, Ill. 60044

 ☎ 708-234-3537
 ☎ 847-234-5499

Land & Lakes #2 Landfill Compost Facility

County	Cook
Municipality	Chicago
Location	1220 E. 138th St.
Location 🖀	773-646-1138
Hours of operation	Mon Fri.: 5:30 a.m 5 p.m.; Sat.: 5:30 a.m 3:30 p.m.
Wastes Accepted	Landscape waste
Owner	MCM Land Co.*
Operator	Land & Lakes Co.

*A subsidiary of Land & Lakes Co.

Facility Facts		
	Identification number	0316000005
	Date/Year Open - Date/Year Closed	2-23-90 -
	Permit Expires	2-23-03
	Facility Inspected By	Chicago Dept. of Environment & Illinois EPA, Maywood
		Regional Office

Landscape Waste Received (cu. yds): 1997 & 1998				
	Grass	Leaves	Brush	
	cu. yds.	cu. yds.	cu. yds.	
1997	N/A	N/A	N/A	
1998	N/A	N/A	N/A	

Amount of each component was unavailable; Used a conversion factor of 500 pounds per cubic yard.

Total Landscape Waste Received (tons): 1997 & 1998

1997 tons per year	732	
1998 tons per year	2,743	

1998 Amounts Used/Sold (cubic vards)

	Composted	Chipped/Shredded
Land Reclamation	N/A	N/A
Daily Landfill Cover	N/A	N/A
Final Landfill Cover	N/A	N/A
Landscaping	N/A	N/A
Land Application at Agronomic Rates	N/A	N/A
Other	N/A	N/A
TOTAL	N/A	N/A

Contacts

Owner Operator

MCM Land Co.* 123 N. Northwest Highway Park Ridge, Ill. 60068

2 847-825-5000

Land & Lakes Co. Box 778

Park Ridge, Ill. 60068 **2** 847-825-5000

^{*}A subsidiary of Land & Lakes Co.

Land	&]	Lakes/	Wheeling	Compost	Facility
------	-----	--------	----------	----------------	-----------------

County	Lake
Municipality	Deerfield
Location	21488 N. Milwaukee
Location 🖀	847-520-1857
Hours of operation	Mon Fri.: 7 a.m 3 p.m.; Sat.: 6 a.m 2 p.m.
Wastes Accepted	Landscape waste
Owner	Land & Lakes Co.
Operator	Land & Lakes Co.

Facility Facts		
	Identification number	0978120004
	Date/Year Open - Date/Year Closed	4-2-90 -
	Permit Expires	3-26-03
	Facility Inspected By	Lake County Health Dept. & Illinois EPA, Maywood Regional
		Office

Landsca	Landscape Waste Received (cu. yds): 1997 & 1998				
	Grass	Leaves	Brush		
	cu. yds.	cu. yds.	cu. yds.		
1997	N/A	N/A	N/A		
1998	N/A	N/A	N/A		

Amount of each component was unavailable; Used a conversion factor of 500 pounds per cubic yard.

Total Landscape Waste Received (tons): 1997 & 1998

1997 tons per year	34,649
1998 tons per year	32,560

1998 Amounts Used/Sold (cubic yards)		
	Composted	Chipped/Shredded
Land Reclamation	0	0
Daily Landfill Cover	0	0
Final Landfill Cover	500	0
Landscaping	27,589	0
Land Application at Agronomic Rates	0	0
· ·		

Other 1,665 97 TOTAL 29,754 97

Contacts

Owner Operator

Land & Lakes Co. Land & Lakes Co. Box 778 Box 778

Park Ridge, Ill. 60068 Park Ridge, Ill. 60068 **2** 847-825-5000 **2** 847-825-5000

County	Will
Municipality	Romeoville
Location	1371 N. Joliet Road
Location 2	630-739-0398
Hours of operation	Mon Fri.: 7 a.m 3:30 p.m.
Wastes Accepted	Landscape waste
Owner	Land & Lakes/Willow Ranch
Operator	NBD Trust Co. of Illinois

Facility Facts		
	Identification number	1978030003
	Date/Year Open - Date/Year Closed	4-2-90 -
	Permit Expires	7-31-02
	Facility Inspected By	Will County Waste Services Division & Illinois EPA, Maywood
		Regional Office

Landsca	Landscape Waste Received (cu. yds): 1997 & 1998				
	Grass Leaves Brush				
	cu. yds.	cu. yds.	cu. yds.		
1997	N/A	N/A	N/A		
1998	N/A	N/A	N/A		

Amount of each component was unavailable; Conversion factor 600 pounds per cubic yard.

Total Landscape Waste Received (tons): 1997 & 1998

1997 tons per year	5,249
1998 tons per year	6,218

1998 Amounts Used/Sold (cubic yards)

•	Composted	Chipped/Shredded
Land Reclamation	0	0
Daily Landfill Cover	0	0
Final Landfill Cover	500	0
Landscaping	13,387	0
Land Application at Agronomic Rates	0	0
Other	624	0
TOTAL	14,511	0

Contacts

Owner Operator

Land & Lakes/Willow RanchNBD Trust Co. of Illinois123 N. Northwest Highway1 S. Northwest HighwayPark Ridge, Ill. 60068Park Ridge, Ill. 60068☎ 847-825-5000☎ N/A

LDK Compost*	
County	Lake
Municipality	Lake Bluff
Location	30010 N. Skokie Hwy.
Location 🖀	N/A
Hours of operation	Mon Fri.: 7 a.m 5 p.m.; Sat.: 7 a.m noon
Wastes Accepted	Grass, Leaves, Brush
Owner	MBL Development
Operator	LDK Composting Inc.
*Also known as DK Lenzini Compost Site	
Facility Facts	
Identification number	0971250014
Date/Year Open - Date/Year Closed	7-26-89 -
Permit Expires	7-26-02
Facility Inspected By	Lake County Health Dept. & Illinois EPA, Maywood Regional

Landscape Waste Received (cu. yds): 1997 & 1998				
	Grass	Leaves	Brush	
	cu. yds.	cu. yds.	cu. yds.	
1997	14,901	18,123	7,249	
1998	15.761	21.162	7.864	

Office

Total Landscape Waste Received (tons): 1997 & 1998		
1997 tons per year	10,672	
1998 tons per year	11,716	

1998 Amounts Used/Sold (cubic yards)		
	Composted	Chipped/Shredded
Land Reclamation	0	0
Daily Landfill Cover	0	0
Final Landfill Cover	0	0
Landscaping	13,369	0
Land Application at Agronomic Rates	0	0
Other	0	0
TOTAL	13,369	0

TOTAL 13,369 0 Contacts Owner Operator MBL Development LDK Composting Inc. 200 Industrial Drive 11 N. Skokie Highway

200 Industrial Drive 11 N. Skokie Highway Lincolnshire, Ill. 60069 Lake Bluff, Ill. 60044 ☎ N/A ☎ 847-234-5499

Meadowview Yard Waste Conversion (closed)

County	Lake
Municipality	Grayslake
Location	30869 N. Route 83
Location 🕿	847-223-5352
Hours of operation	N/A
Wastes Accepted	Landscape waste
Owner	Waste Management of Illinois Inc.*
Operator	Waste Management of Illinois Inc.*

^{*}A subsidiary of USA Waste Services Inc./Waste Management Inc. Midwest

Facility Facts		
	Identification number	0970250008
	Date/Year Open - Date/Year Closed	3-8-90 - 3-20-98
	Permit Expires	N/A
	Facility Inspected By	Lake County Health Dept. & Illinois EPA, Maywood Regional
		Office

Landsca	Landscape Waste Received (cu. yds): 1997 & 1998				
	Grass	Leaves	Brush		
	cu. yds.	cu. yds.	cu. yds.		
1997	0	0	0		
1998	0	0	0		

Total Landscape Waste Received (tons): 1997 & 1998 1997 tons per year 0 1998 tons per year 0

1998 Amounts Used/Sold (cubic yards)		
	Composted	Chipped/Shredded
Land Reclamation	N/A	N/A
Daily Landfill Cover	N/A	N/A
Final Landfill Cover	N/A	N/A
Landscaping	N/A	N/A
Land Application at Agronomic Rates	N/A	N/A
Other	N/A	N/A
TOTAL	N/A	N/A

Contacts

Owner Operator

Waste Management of Illinois Inc.*

3003 Butterfield Road

3003 Butterfield Road

3003 Butterfield Road

630-572-8800, Ill. 60521

☎ 847-223-5352

☎ 630-572-8800

^{*}A subsidiary of USA Waste Services Inc./Waste Management Inc. Midwest, 1001 Fannin, Suite 4000, Houston, Tex. 77002 * 713-512-6200

Starlight Drive-in Compost Facility	
County	Kankakee
Municipality	Kankakee
Location	3200 E. Court Street
Location 🖀	N/A
Hours of operation	N/A
Wastes Accepted	Brush
Owner	City of Kankakee

City of Kankakee

Facility Facts		
	Identification number	0918045001
	Date/Year Open - Date/Year Closed	3-18-98 -
	Permit Expires	3-01-03
	Facility Inspected By	Kankakee County Health Dept. & Illinois EPA, Maywood
		Regional Office

Operator

Landsca	Landscape Waste Received (cu. yds): 1997 & 1998		
	Grass	Leaves	Brush
	cu. yds.	cu. yds.	cu. yds.
1997	N/A	N/A	N/A
1998	0	0	6,492

Total Landscape Waste Received (tons): 1997 & 1998		
1997 tons per year	N/A	
1998 tons per year	22	

1998 Amounts Used/Sold (cubic yards)		
	Composted	Chipped/Shredded
Land Reclamation	0	0
Daily Landfill Cover	0	0
Final Landfill Cover	0	0
Landscaping	0	2,418
Land Application at Agronomic Rates	0	0
Other	0	0
TOTAL	0	2,418

Contacts Owner Operator City of Kankakee 401 West Oak St. City of Kankakee 401 West Oak St.

Kankakee, Ill. 60901 Kankakee, Ill. 60901

■ 815-933-8472 ■ 815-933-8472

Thelen Sand & Gravel	
County	McHenry
Municipality	Antioch
Location	28955 West Route 173-B
Location 🖀	847-395-3313
Hours of operation	Mon Fri.: 6 a.m 6 p.m.
Wastes Accepted	Grass, Leaves, Brush
Owner	Thelen Sand & Gravel
Operator	Thelen Sand & Gravel

Facility Facts		
	Identification number	1114200001
	Date/Year Open - Date/Year Closed	4-11-96/8-2-96-
	Permit Expires	4-10-01
	Facility Inspected By	McHenry County Health Dept. & Illinois EPA, Maywood
		Regional Office

Landscap	Landscape Waste Received (cu. yds): 1997 & 1998		
	Grass	Leaves	Brush
	cu. yds.	cu. yds.	cu. yds.
1997	69,311	65,988	9,273
1998	59,361	36,810	10,475

Total Landscape Waste Received (tons): 1997 & 1998		
1997 tons per year	43,507	
1998 tons per year	34,244	

1998 Amounts Used/Sold (cubic yards)		
	Composted	Chipped/Shredded
Land Reclamation	0	0
Daily Landfill Cover	0	0
Final Landfill Cover	0	0
Landscaping	28,824	0
Land Application at Agronomic Rates	0	0
Other	0	0
TOTAL	28,824	0

Contacts Owner Operator Thelen Sand & Gravel Thelen Sand & Gravel

 28955 West Route 173-B
 28955 Route 173-B

 Antioch, Ill. 60002
 Antioch, Ill. 60002

 ☎ 847-395-3313
 ☎ 847-395-3313

Willow Ranch Composting Facility		
County	Will	
Municipality	Romeoville	
Location	1371 N. Joliet Road	
Location 2	630-793-0398	
Hours of operation	Mon Fri.: 7 a.m 3:30 p.m.	
Wastes Accepted	Landscape waste	
Owner	Land & Lakes Co.	

Willow Ranch Composting Facility

Facility Facts		
	Identification number	1970100001
	Date/Year Open - Date/Year Closed	7-28-89 -
	Permit Expires	7-31-02
	Facility Inspected By	Will County Waste Services Division & Illinois EPA, Maywood
		Regional Office

Operator

Landscape Waste Received (cu. yds): 1997 & 1998					
	Grass	Leaves	Brush		
	cu. yds.	cu. yds.	cu. yds.		
1997	N/A	N/A	N/A		
1998	N/A	N/A	N/A		

Amount of each component was unavailable; Conversion factor 600 pounds per cubic yard.

Total Landscape Waste Received (tons): 1997 & 1998

1997 tons per year	7,874
1998 tons per year	9,326

1998 Amounts Used/Sold (cubic yards)		
	Composted	Chipped/Shredded
Land Reclamation	0	0
Daily Landfill Cover	0	0
Final Landfill Cover	500	0
Landscaping	20,081	0
Land Application at Agronomic Rates	0	0
Other	936	0
TOTAL	21,517	0

Contacts

Owner Operator

Land & Lakes Co.Willow Ranch Composting Facility123 N. Northwest Highway1371 N. Joliet RoadPark Ridge, Ill. 60068Romeoville, Ill. 60441☎ 847-825-5000☎ 630-739-0398

Winnetka Municipal Compost Facility	
County	Cook
Municipality	Winnetka
Location	1390 Willow Road
Location 🖀	847-234-5499
Hours of operation	Mon Fri.: 7 a.m 3:30 p.m.
Wastes Accepted	Grass, Leaves, Brush
Owner	Village of Winnetka
Operator	DK Recycling Systems Inc.

Facility Facts		
	Identification number	0313330001
	Date/Year Open - Date/Year Closed	2-26-90 -
	Permit Expires	10-31-02
	Facility Inspected By	Illinois EPA, Maywood Regional Office

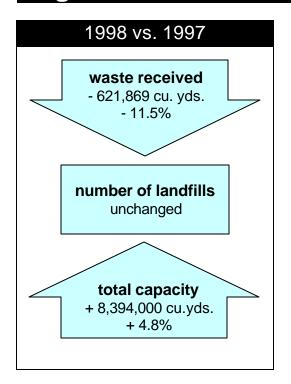
Landscape Waste Received (cu. yds): 1997 & 1998					
	Grass	Leaves	Brush		
	cu. yds.	cu. yds.	cu. yds.		
1997	2,666	12,328	1,666		
1998	2,365	12,325	1,659		

Total Landscape Waste Received (tons): 1997 & 1998 1997 tons per year 3,782 1998 tons per year 3,660

1998 Amounts Used/Sold (cubic yards)		
	Composted	Chipped/Shredded
Land Reclamation	0	0
Daily Landfill Cover	0	0
Final Landfill Cover	0	0
Landscaping	4,975	0
Land Application at Agronomic Rates	0	0
Other	0	0
TOTAL	4,975	0

Control	
Contacts Owner	Operator
Village of Winnetka	DK Recycling Systems Inc.
510 Green Bay Road	11 N. Skokie Highway
Winnetka, Ill. 60093	Lake Bluff, Ill. 60044
☎ 847-501-6000x126	2 847-234-5499

Landfills Transfer Stations Compost Facilities

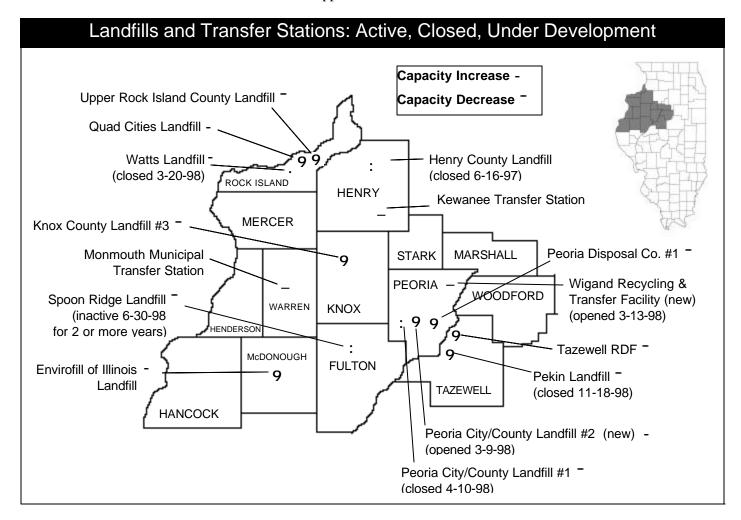


ANDFILLS IN REGION THREE ACCOUNTED FOR 24.5 PERCENT OF the more than 749.3 million gate cubic yards of capacity statewide on Jan. 1, 1999. The region's facilities reported almost 183.3 million gate cubic yards, or 4.8 percent more than last year's total of 175 million gate cubic yards. Landfill capacity statewide increased 20 percent.

The state's largest landfill, Spoon Ridge Landfill in Fairview, housed 70 percent of the capacity in the region. This landfill received a development permit for an expansion in December of 1997, yet ceased accepting waste on June 30, 1998. It ranked 56th, in terms of wastes received.

Pollution Control Board revokes Watts Landfill permit

On Feb. 5, 1998, the Illinois Pollution Control Board, citing numerous violations of regulations, revoked the operating permit of Watts Landfill, in Taylor Ridge; the facility continued taking waste until March 20, 1998, while appealing the Board's decision. That appeal was denied and the facility has since appealed to the Third District Appellate Court, in Ottawa.



Voluntary and involuntary landfill closures

Peoria City/County Landfill #1 reached capacity limits and closed its gates on April 10, 1998; the facility is expected to complete construction of the landfill's cap and seek closure certification. Pekin Landfill followed suit on Nov. 18, 1998.

Henry County Landfill #2 ceased taking wastes in August 1997 and is attempting to resolve a number of compliance issues. The facility had indicated that it planned to close in 1998, and it is unclear if it will accept any more wastes prior to permanent closure. Premature closure of Watts Landfill would reduce regional capacity by more than three-quarters of a million gate cubic yards.

New landfill opened near Peoria

Peoria City/County Landfill #2 began taking wastes on March 9, 1998. The new facility has a design capacity of 7.5 million airspace cubic yards. Airspace includes all wastes and all daily cover (soil or alternative materials spread atop the wastes at the end of each working day) and the landfill's final clay and topsoil cap.

The new landfill will be operated by Waste Management of Illinois Inc., whereas Peoria City/County Landfill #1 had been managed by a

Counties	14
Area (square miles)	8,170
Population (est.)	759,110
Landfill life expectancy	
Years remaining	38.5
Landfills	
Active in 1998	11
Inactive since 1997	1
Closed in 1998	4
Opened in 1998	1
Open after 2001	7
Transfer Stations	
New in 1998	1
Active in 1998	3
Compost facilities	
Active in 1998	5
Closed in 1997	1

Total remaining capacity (from table below) divided by total wastes accepted. Tells how long the region may be served by local landfills at current disposal rates, barring capacity adjustments, until capacity is depleted.

Landfills: Wastes Accepted 1998; Remaining Capacities Jan. 1, 1999								
			Wast	es	Capa	city	Disp. Area	Close
	Municipality	County	Cu. Yds.	Rank	¹ Cu. Yds.	Rank ²	Acres	Year
Envirofil of Illinois Landfill	Macomb	McDonough	378,606	31	1,474,000	41	53	2002
CLOSED Henry County #2	Atkinson	Henry	0	N/A	0	N/A	17	1997
Knox County Landfill #3 ⁻	Oneida	Knox	248,490	37	1,271,000	45	40	2004
CLOSED Pekin Landfill	Pekin	Tazewell	100,682	49	0	N/A	47	1998
CLOSED Peoria City/County Landfill #1	Edwards	Peoria	132,425	47	0	N/A	102	1998
NEW Peoria City/County Landfill #23	Brimfield	Peoria	387,154	29	11,066,000	19	60	2027
Peoria Disposal Co. #14-	Peoria	Peoria	160,008	45	1,566,000	40	74	2008
Quad Cities Landfill ⁻	Milan	Rock Island	863,650	17	16,999,000	15	172	2019
NACTIVE Spoon Ridge Landfill	Fairview	Fulton	27,427	56	130,465,000	1	372	1998
Tazewell RDF	East Peoria	Tazewell	1,368,057	8	4,201,000	31	110	2002
Upper Rock Island County Landfill	East Moline	Rock Island	1,000,356	14	15,473,000	16	97	2013
INACTIVE* Watts Landfill5-	Taylor Ridge	Rock Island	99,704	50	858,000	50	77	1998
Total			4,766,559		183,373,000			

[&]quot;Seven landfills accepted out-of-state wastes during 1998 totalling 762,089 cubic yards, or 16% of the region's total.

¹Standing among 58 landfills that accepted wastes during 1998.

²Standing among 56 landfills that reported capacity as of Jan. 1, 1999.

³New facility opened 3-9-98.

⁴Holds permit to accept hazardous wastes.

⁵Permit revoked Feb. 5, 1998; facility ceased accepting waste 3-20-98.

Questions and Complaints

Illinois EPA Region Three field office personnel investigate reports of suspected illegal waste disposal, and inspect the region's landfills, transfer stations and compost facilities, except in **Tazewell County**, where joint responsibility has been delegated to a local authority.

Questions or complaints concerning pollution control facilities, open dumping or other incidents should be directed to the office having jurisdiction over the site:

Illinois EPA 5415 N. University St. Peoria, III. 61614 Phone: 309-693-5463

Fax: 309-693-5467

Tazewell County Health Department 21306 Illinois Route 9
Tremont, III. 61568-9252

Phone: 309-477-2223 Ext. 221

Fax: 309-925-4381

subsidiary of Peoria Disposal Co. (PDC). Subsidiaries of PDC operate Clinton Landfill #2 and Pike County Landfill.

PDC's 74-acre facility in Peoria is unique: It was one of the state's two active, commercial hazardous waste landfills in 1998. (CID Recycling and Disposal Facility #4, in Chicago, also holds a permit to accept hazardous waste and has only recently been re-activated.)

Spoon Ridge Landfill plans a hiatus

In December 1997, the Agency granted Spoon Ridge Landfill, near Fairview, a permit that would allow the facility's owner and operator, BFI of Illinois Inc., a subsidiary of Browning-Ferris Industries Inc., of Houston, to expand the disposal area from 80 to 372 acres, total landfill area from 995 to 1,038 acres, and raise peak elevation from 813.5 to 915 feet. With a design capacity of 84.6 million airspace cubic yards, the facility has become the state's largest landfill.

Six months later, BFI made an abrupt U-turn when it announced plans to temporarily close Spoon Ridge on June 30, 1998, for one to three years as part of a nationwide effort to cut costs. BFI officials said, in published reports, it will use the time to continue developing transfer stations and securing waste contracts that will eventually allow wastes from greater Chicago area and southeastern Wisconsin to be transported to Spoon Ridge.

Delegated inspections performed in Tazewell County

The Illinois EPA has delegated inspection authority to Tazewell County Health Department for duties usually performed by the Agency's field office, such as investigating all reports of open dumping and other land pollution incidents, and for inspecting the county's two active and two closed landfills and one compost facility.

Transfer station activity was low...

Two municipally owned and operated transfer stations handled a little more than 11,000 tons of waste, an amount equal to less than one percent of municipal solid wastes landfilled in the region during 1998.

Transfer Stations: Wastes Handled 1998							
	Municipality	County	Tons				
Kewanee Solid Waste	Kewanee	Henry	7,600				
Monmouth Municipal	Monmouth	Warren	2,200				
NEW Wigand ¹	Chillecothe	Peoria	1,378				
Total			11,178				
¹ Opened 3-13-98.							

... and so was composting

Five of the region's compost facilities processed more than 20,000 tons of landscape wastes during 1998.

Compost Facilities: Wastes Accepted 1998					
	Municipality	County	Tons		
Knox County Landfill	Wataga	Knox	2,518		
Monmouth Municipal	Monmouth	Warren	6,297		
Pekin Composting	Pekin	Tazewell	2,745		
Peoria City/Co. LF #1	Brimfield	Peoria	5,564		
Quad Cities Landfill ¹	Milan	Rock Island	0		
Upper Rock Island Co.	East Moline	Rock Island	3,046		
Total			20,170		
¹ Closed Apr. 1, 1997.					

Recycling rates range from two to 50 percent

While the Agency does not regulate recycling, it does survey recycling coordinators statewide. Those in Region Three reported recycling rates ranging from two to 50 percent. However, recycling data from Fulton, Hancock and Woodford counties are six to ten years out of date. Thus, the regional average recycling rate of 32 percent cannot correctly be viewed at the average rate for 1998. —

Municipal Wastes Recycled					
County	Estimated Population as of 7-1-98	Waste G Tons	enerated PCD	Waste I	Recycled Percent
Fulton	38,405	36,607	5.3	1,358	4
Hancock	21,146	15,602	4	280	2
Henderson ^{1&2}	8,637	7,911	5	2,009	25
Henry 1&2	51,453	33,000	3.5	2,522	8
Knox ^{1&2}	55,559	50,225	5	9,632	19
Marshall ¹	12,858	9,337	4	986	11
McDonough 1	34,086	11,316	2.5	2,783	25
Mercer ¹	17,444	4,137	1.3	380	9
Peoria ²	182,827	315,530	9.4	157,105	50
Rock Island	148,277	239,392	8.8	73,653	31
Stark ¹	6,344	3,502	3	164	5
Tazewell	128,521	148,936	6.4	35,931	24
Warren ¹	18,777	37,495	10.9	21,408	57
Woodford	34,776	38,841	6.1	996	3
Totals	759,110	951,831	6.9	309,207	32% ³

¹Has residential recycling ordinance.

Municipal Waste Management Plans

The Solid Waste Planning and Recycling Act required all Illinois counties and the city of Chicago to develop, adopt and implement 20-year municipal waste management plans.

Plans include programs and recommendations to achieve solid waste management goals, which typically include waste reduction, recycling, incineration and landfilling as program options.

The law requires each plan to include a program designed to recycle 15 percent of municipal wastes by the end of the third year of the program and 25 percent of municipal wastes by the end of the fifth year, depending upon the availability of markets.

Every five years each plan must identify changes in planning areas, evaluate progress in plan implementation and, if necessary, revise plan recommendations and goals. The county also has the option of updating its solid waste generation rate. The plan is then submitted to the Illinois EPA for review and comment.

Five year plan updates have been adopted by Henry, Peoria, Rock Island and Tazewell counties.

Questions concerning these plans and their availability should be directed to the appropriate local administrators listed in Appendix K.

Details concerning Region Three landfills, transfer stations, and compost facilities follow on pages R3.6 through R3.26.

²Has commercial recycling ordinance.

³Regional average.

Envirofil of Illinois Landfill

County	McDonough
Municipality	Macomb
Location	13998 E. 1400th St.
Location 2	309-833-4779
Hours of operation	MonFri.: 7 a.m 5 p.m.; Sat.: 8 a.m noon
Wastes accepted	Municipal, nonhazardous special, C & D debris
Tipping fee	\$22 per ton
Owner	Envirofil of Illinois Inc.*
Operator	Envirofil of Illinois Inc.

^{*}A subsidiary of USA Waste Services Inc./Waste Management Inc. Midwest

Facility Facts	
Identification number	1098100003
Design capacity, airspace cu.yds.	3,425,400
Total permitted landfill area, acres	76
Permitted disposal area, acres	53
Highest permitted elevation, feet (msl)	744
Leachate monitoring stations	8
Groundwater monitoring wells	25
Methane collection system	None
Years remaining, estimated by landfill	4
Date/year to open C date/year to close	1974 - 2002

Wastes Received: 1996, 1997, 1998

	TOTAL	WASTES ACCE	PTED	OUT OF ST	ATE WASTES	ACCEPTED_
	gate cu. yds	tons	tons/day	gate cu/yds.	tons	% of total
1996	325,806	98,729	380	3,234	980	1
1997	350,150	106,106	408	7,247	2,196	2
1998	378,606	114,729	441	19,225	5,826	5

1997 State of Origin: Iowa, Missouri. 1998 State of Origin: Iowa

Remaining Capacities: Jan. 1, 1998, and Jan. 1, 1999

1998 certified gate cu. yds. (tons)	1,234,000	(374,000)
1999 certified gate cu. yds. (tons)	1,474,000	(447,000)

Audits and Inspections	
Solid Waste Mgt. Fees paid in 1998	\$108,906
Last audited by Illinois EPA	3-24-98
Facility inspected by	Illinois EPA, Peoria Regional Office

Contacts

Owner Operator

Envirofil of Illinois Inc.* 13998 E. 1400th St., P.O. Box 375

Macomb, Ill. 61455

2 309-833-4779

Envirofil of Illinois Inc. 13998 E. 1400th St., P.O. Box 375 Macomb, Ill. 61455

11. 61455 **12.** 309-833-4779 **13.** € 309-833-4779

^{*}A subsidiary of USA Waste Services Inc./Waste Management Inc. Midwest, 1001 Fannin, Suite 4000, Houston, Texas 77002 * 713-512-6200

Design ca Total permit Permit Highest permit Leach Ground Met Years remainin Date/year to op Vastes Received: 1996, 199 TOTAL WAST gate cu. yds to 996 6,088 1. 997 816 998 0 997 State of Origin: N/A 1998 Remaining Capacities: Jan	Identification number pacity, airspace cuty itted landfill area, acted disposal area, acted elevation, feet (mate monitoring static lwater monitoring we thane collection systing, estimated by land pen C date/year to clean	lity Atkins ion 136 Co 309-93 ion MonI ted Munici fee \$35 pe ner Atkins tor Atkins tor Atkins 17 library 18 library 19	ommercial Drive 66-7468 Fri.: 7 a.m 3 p. ipal, C & D debrer ton on Landfill Co. on Landfill Co.	ris	S ACCEPTED % of total
Pacility Facts Design ca Total permit Permit Highest permit Leach Ground Met Years remainin Date/year to op Wastes Received: 1996, 199 TOTAL WAST gate cu. yds to 1996 6,088 1. 1997 816 1998 0 1997 State of Origin: N/A 1998 Remaining Capacities: Jan	Location Hours of operation Wastes accep Tipping Own Opera ting waste on 6-16-97. Identification number apacity, airspace cuty ditted landfill area, accepted disposal area, accepted disposal area, accepted elevation, feet (mate monitoring station) divater monitoring we than collection systing, estimated by land pen C date/year to close 197, 1998 TES ACCEPTED Ons tons/ ,845 7	ion 136 Co 309-93 ion MonI ted Munici fee \$35 pe ner Atkinso tor Atkinso ber 073020 ds. N/A res 35 res 17 nsl) 676 ons N/A ells 7 eem None fill 0 ose 1980 -	ommercial Drive 36-7468 Fri.: 7 a.m 3 p ipal, C & D debrer ton on Landfill Co. on Landfill Co. 00003 6-16-97 OUT OF ST. gate cu/yds.	ATE WASTE:	% of total
Pacility Facts Design ca Total permit Permit Highest permit Leach Ground Met Years remainin Date/year to op Wastes Received: 1996, 199 TOTAL WAST gate cu. yds to 1996 6,088 1. 1997 816 1998 0 1997 State of Origin: N/A 1998 Remaining Capacities: Jan	Location Hours of operati Wastes accep Tipping Own Opera ting waste on 6-16-97. Identification num apacity, airspace cu.y itted landfill area, accepted disposal area, accepted disposal area, accepted disposal area, accepted elevation, feet (mate monitoring station) waster monitoring weathane collection systems, estimated by land open C date/year to close 197, 1998 TES ACCEPTED Tes accepted on tons/	309-93 ion MonF ted Munici fee \$35 pe ner Atkinso tor Atkinso ber 073020 ds. N/A res 35 res 17 nsl) 676 ons N/A ells 7 em None fill 0 ose 1980 -	G6-7468 Fri.: 7 a.m 3 p. ipal, C & D debrer ton on Landfill Co. on Landfill Co. 00003 6-16-97 OUT OF ST. gate cu/yds.	ATE WASTE:	% of total
Design ca Total permit Permit Highest permit Leach Ground Met Years remainin Date/year to op Vastes Received: 1996, 199 TOTAL WAST gate cu. yds to 996 6,088 1. 997 816 998 0 997 State of Origin: N/A 1998 Remaining Capacities: Jan	Hours of operation Wastes acception Tipping Own Operating waste on 6-16-97. Identification number apacity, airspace cuty itted landfill area, acted disposal area, acted disposal area, acted elevation, feet (mate monitoring weather monitoring weather collection systems, estimated by land open C date/year to clean open C date/yea	ted Munici fee \$35 pe ner Atkinso tor Atkinso ber 073020 ds. N/A res 35 res 17 nsl) 676 ons N/A ells 7 em None fill 0 ose 1980 -	ipal, C & D debron ton on Landfill Co. on Landfill Co. 00003 6-16-97 OUT OF ST. gate cu/yds.	ATE WASTE:	% of total
Design ca Total permit Permit Highest permit Leach Ground Met Years remainin Date/year to op Wastes Received: 1996, 199 TOTAL WAST gate cu. yds to 996 6,088 1. 997 816 998 0 997 State of Origin: N/A 1998 Remaining Capacities: Jan	Wastes accep Tipping Own Opera ting waste on 6-16-97. Identification number apacity, airspace cuty airspace cuty airted landfill area, accepted disposal area, accepted elevation, feet (mate monitoring stational water monitoring weathane collection systing, estimated by land open C date/year to close 197, 1998 TES ACCEPTED Tons Tons/ 1,845 7	ted Munici fee \$35 pe ner Atkinso tor Atkinso ber 073020 ds. N/A res 35 res 17 nsl) 676 ons N/A ells 7 eem None fill 0 ose 1980 -	ipal, C & D debron ton on Landfill Co. on Landfill Co. 00003 6-16-97 OUT OF ST. gate cu/yds.	ATE WASTE:	% of total
Total permit Permit	Tipping Own Operating waste on 6-16-97. Identification number of the second of the	\$35 pe	on Landfill Co. on Landfill Co. 00003 6-16-97 OUT OF ST. gate cu/yds.	ATE WASTE:	% of total
Design ca Total permit Permit Highest permit Leach Ground Met Years remainin Date/year to op Wastes Received: 1996, 199 TOTAL WAST gate cu. yds to 1996 6,088 1. 1997 816 1998 0 1997 State of Origin: N/A 1998 Remaining Capacities: Jan	Own Opera ting waste on 6-16-97. Identification num apacity, airspace cu.y itted landfill area, act tted disposal area, act tted elevation, feet (mate monitoring station dwater monitoring we thane collection syst ag, estimated by land pen C date/year to cle 97, 1998 TES ACCEPTED ons tons/ ,845 7	Atkinso	on Landfill Co. on Landfill Co. 00003 6-16-97 OUT OF ST. gate cu/yds.	tons	% of total
Design ca Total permit Permit Highest permit Leach Ground Met Years remainin Date/year to op Wastes Received: 1996, 199 TOTAL WAST gate cu. yds to 1996 6,088 1. 1997 816 1998 0 1997 State of Origin: N/A 1998 Remaining Capacities: Jan	Identification numbapacity, airspace cu.y itted landfill area, acted disposal area, acted disposal area, acted elevation, feet (mate monitoring static lwater monitoring we thane collection systing, estimated by land pen C date/year to clearly compared to the collection systing, estimated by land pen C date/year to clearly compared to the collection systing, estimated by land pen C date/year to clearly compared to the collection systing, estimated by land pen C date/year to clearly compared to the collection system t	tor Atkinso ber 073020 ds. N/A res 35 res 17 nsl) 676 ons N/A ells 7 em None fill 0 ose 1980 -	on Landfill Co. 00003 6-16-97 OUT OF ST. gate cu/yds.	tons	% of total
Permit Permit Highest permit Leach Ground Met Years remainin Date/year to op Wastes Received: 1996, 199 TOTAL WAST gate cu. yds to 1996 6,088 1. 1997 816 1998 0 1997 State of Origin: N/A 1998 Remaining Capacities: Jan	Identification numbapacity, airspace cu.y itted landfill area, acted disposal area, acted disposal area, acted elevation, feet (mate monitoring static lwater monitoring we thane collection systing, estimated by land pen C date/year to clearly compared to the collection systing, estimated by land pen C date/year to clearly compared to the collection systing, estimated by land pen C date/year to clearly compared to the collection systing, estimated by land pen C date/year to clearly compared to the collection system t	ber 073020 ds. N/A res 35 res 17 nsl) 676 ons N/A ells 7 em None fill 0 ose 1980 -	00003 6-16-97 OUT OF ST.	tons	% of total
Design ca Total permit Permit Highest permit Leach Ground Met Years remainin Date/year to op Wastes Received: 1996, 199 TOTAL WAST gate cu. yds to 1996 6,088 1. 1997 816 1998 0 1997 State of Origin: N/A 1998 Remaining Capacities: Jan	Identification number apacity, airspace cu.y itted landfill area, acted disposal area, acted elevation, feet (mate monitoring station) dwater monitoring we thane collection systing, estimated by land pen C date/year to close 197, 1998 TES ACCEPTED 1998	ds. N/A res 35 res 17 nsl) 676 ons N/A ells 7 em None fill 0 ose 1980 -	6-16-97 OUT OF ST. gate cu/yds.	tons	% of total
Design ca Total permit	apacity, airspace cu.y itted landfill area, act tted disposal area, act tted disposal area, act tted elevation, feet (m tate monitoring static dwater monitoring we thane collection syst ng, estimated by land pen C date/year to cle 97, 1998 FES ACCEPTED tons tons/ ,845 7	ds. N/A res 35 res 17 nsl) 676 ons N/A ells 7 em None fill 0 ose 1980 -	6-16-97 OUT OF ST. gate cu/yds.	tons	% of total
Total permit Permit Highest permit Leach Ground Met Years remainin Date/year to op Wastes Received: 1996, 199 TOTAL WAST gate cu. yds to 1996 6,088 1. 1997 816 1998 0 1997 State of Origin: N/A 1998 Remaining Capacities: Jan	apacity, airspace cu.y itted landfill area, act tted disposal area, act tted disposal area, act tted elevation, feet (m tate monitoring static dwater monitoring we thane collection syst ng, estimated by land pen C date/year to cle 97, 1998 FES ACCEPTED tons tons/ ,845 7	ds. N/A res 35 res 17 nsl) 676 ons N/A ells 7 em None fill 0 ose 1980 -	6-16-97 OUT OF ST. gate cu/yds.	tons	% of total
Total permit Permit Highest permit Leach Ground Met Years remainin Date/year to op Wastes Received: 1996, 199 TOTAL WAST gate cu. yds to 1996 6,088 1. 1997 816 1998 0 1997 State of Origin: N/A 1998 Remaining Capacities: Jan	itted landfill area, acted disposal area, acted elevation, feet (mate monitoring station) with the collection systing, estimated by land pen C date/year to close 197, 1998 TES ACCEPTED tons tons/	res 35 res 17 nsl) 676 ons N/A ells 7 rem None fill 0 ose 1980 -	OUT OF ST	tons	% of total
Permit Highest permit	tted disposal area, acted elevation, feet (mate monitoring static lwater monitoring we thane collection systing, estimated by land pen C date/year to clearly by the state of the state o	res 17 nsl) 676 nns N/A ells 7 em None fill 0 ose 1980 -	OUT OF ST	tons	% of total
Highest permit	ted elevation, feet (mate monitoring static late monitoring static later monitoring we thane collection systing, estimated by land pen C date/year to close P7 , 1998 FES ACCEPTED tons tons/	nsl) 676 ons N/A ells 7 em None fill 0 ose 1980 -	OUT OF ST	tons	% of total
Leach Ground Met	thane collection systing, estimated by land pen C date/year to clear to the system of the system o	ons N/A ells 7 em None fill 0 ose 1980 -	OUT OF ST	tons	% of total
Ground Met	dwater monitoring we thane collection systing, estimated by land pen C date/year to clear to the desired by the date of the	ells 7 em None fill 0 ose 1980 -	OUT OF ST	tons	% of total
Met Years remainin Date/year to op	thane collection systing, estimated by land pen C date/year to cless. 97, 1998 TES ACCEPTED tons tons/	em None fill 0 ose 1980 - /day 8	OUT OF ST	tons	% of total
Years remaining Date/year to op	ng, estimated by land pen C date/year to close. 97, 1998 FES ACCEPTED ons tons/ ,845 7	fill 0 ose 1980 -	OUT OF ST	tons	% of total
Date/year to op Wastes Received: 1996, 1996 1996 1996 1997 1998 1997 1	pen C date/year to close 97, 1998 FES ACCEPTED tons tons/	ose 1980 -	OUT OF ST	tons	% of total
TOTAL WAST gate cu. yds to	97, 1998 TES ACCEPTED ons tons/ ,845 7	/day g	OUT OF ST	tons	% of total
998 0 997 State of Origin: N/A 1998 Remaining Capacities: Jan	$2\Delta 7$	(0
997 State of Origin: N/A 1998 Remaining Capacities: Jan			0	0	0
Remaining Capacities: Jan	0 0	(0	0	0
~ ~	State of Origin: N/A	4 4000			
1000	. 1, 1998, and Jan	. 1, 1999			
1998 certified gate cu. yds. (tons)			0		(0)
1999 cert	ified gate cu. yds. (to	ns)	0		(0)
Audits and Inspections					
	e Mgt. Fees paid in 19				
Last	t audited by Illinois E	CPA 7-2-96	ı		
	Facility inspected	by Illinois	s EPA, Peoria Re	egional Office	
Contacts		0 4			
Owner		Operate	or		
Atkinson Landfill Co.			n Landfill Co.		
200 N. Talman Ave.			Talman Ave.		
Chicago, Ill. 60612		-	o, Ill. 60612		
2 773-638-7676		2 773-			

Knox County Landfill #3	
County	Knox
Municipality	Oneida
Location	996 Knox Road 2150 East
Location 2	309-343-3121
Hours of operation	MonFri.: 8 a.m 4 p.m.; Sat.: 8 a.m noon
Wastes accepted	Municipal, nonhazardous special, C & D debris

\$22.50 per ton

Knox County Landfill Committee

Knox County Landfill #3

Tipping fee

Owner

Operator

Facility Facts	
Identification number	0958160003
Design capacity, airspace cu.yds.	680,000*
Total permitted landfill area, acres	120
Permitted disposal area, acres	40
Highest permitted elevation, feet (msl)	840
Leachate monitoring stations	1
Groundwater monitoring wells	8
Methane collection system	Under development
Years remaining, estimated by landfill	6
Date/year to open C date/year to close	1982 - 2004

^{*}Cells 4-5 expected to be completed by end of 1997. Cells 1-3 expected to be filled by March 1998.

Wastes Received: 1996, 1997, 1998

	TOTAL	WASTES ACCE	PTED	OUT OF ST	ATE WASTES	ACCEPTED_
	gate cu. yds	tons	tons/day	gate cu/yds.	tons	% of total
1996	164,132	49,737	191	241	73	<1
1997	159,908	48,457	186	495	150	<1
1998	248,490	75,300	290	513	155	<1
1997 Sta	ate of Origin: Iowa	1998 State of O	rigin: Iowa			

Remaining Capacities: Jan. 1, 1998, and Jan. 1, 1999

1998 certified gate cu. yds. (tons)	1,750,000	(530,000)
1999 certified gate cu. yds. (tons)	1,271,000	(385,000)

^{*}Includes cells 4-5, which were expected to be completed by end of 1997.

Audits and Inspections	
Solid Waste Mgt. Fees paid in 1998	\$62,608
Last audited by Illinois EPA	3-24-98
Facility inspected by	Illinois EPA, Peoria Regional Office

Contacts

Owner Operator

Knox County Landfill CommitteeKnox County Landfill #3Knox County CourthouseP.O. Box 407Galesburg, Ill. 61401Wataga, Ill. 61448☎ 309-341-0901☎ 309-341-0901

Pekin Landfill (closed)	
County	Tazewell
Municipality	Pekin
Location	11916 Towerline Road
Location 🖀	309-348-3679
Hours of operation	MonFri.: 7:30 a.m 3:30 p.m.
Wastes accepted	Municipal, nonhazardous special, C & D debris
Tipping fee	\$6.50 per cubic yard
Owner	Ron Boerema
Operator	Ron Boerema

Facility Facts	
Identification number	1798050001
Design capacity, airspace cu.yds.	3,432,234
Total permitted landfill area, acres	103
Permitted disposal area, acres	47
Highest permitted elevation, feet (msl)	650
Leachate monitoring stations	3
Groundwater monitoring wells	8
Methane collection system	None
Years remaining, estimated by landfill	0
Date/year to open C date/year to close	1970 - 11-18-98*

^{*}On 2-19-98, facility received adjusted standard from Illinois Pollution Control Board to remain open to 11-18-98.

Wastes Received: 1996, 1997, 1998

	TOTAL WASTES ACCEPTED		OUT OF STATE WASTES ACCEPTED			
	gate cu. yds	tons	tons/day	gate cu/yds.	tons	% of total
1996	149,588	45,330	174	6,250	1,894	4
1997	149,817	45,399	175	1,440	436	1
1998	100,682	30,510	117	80	24	<1

1997 State of Origin: Indiana, Kentucky, Michigan, Ohio, Wisconsin 1998 State of Origin: Indiana

Remaining Capacities: Jan. 1, 1998, and Jan. 1, 1999

1998 certified gate cu. yds. (tons)	127,000	(38,000)
1999 certified gate cu. yds. (tons)	0	(0)

Audits and Inspections	
Solid Waste Mgt. Fees paid in 1998	\$11,300
Last audited by Illinois EPA	8-27-96
Facility inspected by	Tazewell County Health Department & Ill. EPA, Peoria Reg.
	Office

Contacts

OwnerOperatorRon BoeremaRon Boerema

 11916 Towerline Road
 11916 Towerline Road

 Pekin, Ill. 61554
 Pekin, Ill. 61554

 ☎ 309-348-3679
 ☎ 309-348-3679

Peoria City/County Landfill #1 (closed) County Peoria Municipality Edwards Location Cottonwood Road 309-688-0760 **Location** Hours of operation N/A Wastes accepted Municipal, nonhazardous special Tipping fee \$18.50 per ton Owner City and County of Peoria, Joint Solid Waste Disposal Board Operator Peoria City/County Landfill Inc.* *A subsidiary of Peoria Disposal Co.

Facility Facts	
Identification number	1438160002
Design capacity, airspace cu.yds.	7,000,000
Total permitted landfill area, acres	152
Permitted disposal area, acres	102
Highest permitted elevation, feet (msl)	692
Leachate monitoring stations	6
Groundwater monitoring wells	22
Methane collection system	Gas-to-energy (planned)
Years remaining, estimated by landfill	0
Date/year to open C date/year to close	1975 - 4-10-98

Wastes Received: 1996, 1997, 1998 TOTAL WASTES ACCEPTED OUT OF STATE WASTES ACCEPTED_ % of total gate cu. yds tons tons/day gate cu/yds. tons 1996 812,592 246,240 947 0 0 0 1997 0 0 0 621,399 188,303 724 0 1998 132,425 40,129 154 0 0

1997 State of Origin:	N/A	1998 State of Ori	gin: N/A

Remaining Capacities: Jan. 1, 1998, and Jan. 1, 1999				
1998 certified gate cu. yds. (tons)	72,000	(22,000)		
1999 certified gate cu. yds. (tons)	0	(0)		

Audits and Inspections	
Solid Waste Mgt. Fees paid in 1998	\$25,000
Last audited by Illinois EPA	8-12-97
Facility inspected by	Illinois EPA, Peoria Regional Office

Contacts

Owner Operator

City and County of Peoria, Joint Solid Waste Disposal Board 419 Fulton St., Room 307

Peoria, Ill. 61602 **2** 309-672-8537

Peoria City/County Landfill Inc.* P.O. Box 9071

Peoria, Ill. 61612 309-676-4893

^{*}A subsidiary of Peoria Disposal Co., 4700 N. Sterling Ave., Peoria, Ill. 61614 * 309-676-4893

Peoria City/County Landfill #2 (new) County Peoria Municipality Brimfield Location 11501 W. Cottonwood Road **Location** 309-565-4281 Hours of operation N/AWastes accepted Municipal, nonhazardous special Tipping fee Owner City and County of Peoria Joint Solid Waste Disposal Board Waste Management of Illinois Inc.* Operator

^{*}A subsidiary of USA Waste Services Inc./Waste Management Inc. Midwest

Facility Facts	
Identification number	1438165003
Design capacity, airspace cu.yds.	7,500,000
Total permitted landfill area, acres	99
Permitted disposal area, acres	60
Highest permitted elevation, feet (msl)	782
Leachate monitoring stations	4
Groundwater monitoring wells	22
Methane collection system	None
Years remaining, estimated by landfill	28
Date/year to open C date/year to close	3-9-98 - 2027

Wastes Received: 1996, 1997, 1998

	TOTAL WASTES ACCEPTED			OUT OF STATE WASTES ACCEPTED		
	gate cu. yds	tons	tons/day	gate cu/yds.	tons	% of total
1996	0	0	0	0	0	0
1997	0	0	0	0	0	0
1998	387,154	117,319	451	0	0	0
1997 Sta	ate of Origin: N/A	1998 State of Ori	igin: N/A			

Remaining Capacities: Jan. 1, 1998, and Jan. 1, 1999

1998 certified gate cu. yds. (tons)	0	(0*)
1999 certified gate cu. yds. (tons)	11,066,000	(3,353,000)

Audits and Inspections	
Solid Waste Mgt. Fees paid in 1998	\$137,352
Last audited by Illinois EPA	N/A
Facility inspected by	Illinois EPA, Peoria Regional Office

Contacts

Owner Operator

City and County of Peoria Joint Solid Waste Disposal Board 419 Fulton St., Room 307

Peoria, Ill. 61602 **2** 309-494-8800

Waste Management of Illinois Inc.*
11501 W. Cottonwood Road
Brimfield, Ill. 61517

☎ 309-694-0275

A subsidiary of USA Waste Services Inc./Waste Management Inc. Midwest, 1001 Fannin, Suite 4000, Houston, Texas 77002 713-512-6200

Peoria Disposal Co. #1

County	Peoria
Municipality	Peoria
Location	4349 W. Southport Road
Location 🖀	309-674-4238
Hours of operation	MonFri.: 7 a.m 3:30 p.m.
Wastes accepted	Nonhazardous special, hazardous*
Tipping fee	\$100 per ton
Owner	Peoria Disposal Co.
Operator	Peoria Disposal Co.

^{*}Permitted to accept hazardous wastes.

Facility Facts	
Identification number	1438120003
Design capacity, airspace cu.yds.	1,847,000
Total permitted landfill area, acres	90
Permitted disposal area, acres	74
Highest permitted elevation, feet (msl)	670
Leachate monitoring stations	9
Groundwater monitoring wells	26
Methane collection system	None
Years remaining, estimated by landfill	10
Date/year to open C date/year to close	1979 - 2008

Wastes Received: 1996, 1997, 1998

	TOTAL	WASTES ACCE	PTED	OUT OF ST.	ATE WASTES A	ACCEPTED_
	gate cu. yds	tons	tons/day	gate cu/yds.	tons	% of total
1996	71,279	21,600	83	28,225	8,553	40
1997	85,482	25,904	100	46,580	14,115	55
1998	160,008	48,487	186	87,612	26,548	55

1997 State of Origin: Arkansas, Indiana, Iowa, Kansas, Kentucky, Minnesota, Missouri, Nebraska, Ohio, Pennsylvania, Tennessee, Wisconsin 1998 State of Origin: Arkansas, Indiana, Iowa, Kansas, Kentucky, Minnesota, Missouri, Nebraska, Ohio, Tennessee, Wisconsin

Remaining Capacities: Jan. 1, 1998, and Jan. 1, 1999

1998 certified gate cu. yds. (tons)	1,839,000	(557,000)
1999 certified gate cu. yds. (tons)	1,566,000	(475,000)

^{*}No compaction; gate cubic yards equal in-place cubic yards.

Audits and Inspections

Solid Waste Mgt. Fees paid in 1998	\$3,450
Last audited by Illinois EPA	9-8-98
Facility inspected by	Illinois EPA, Peoria Regional Office

^{*}Facility overpaid fees in 1994 and continues to receive credits for wastes disposed.

Contacts

Owner Operator

Peoria Disposal Co. 4700 N. Sterling Ave. Peoria, Ill. 61614 **2** 309-676-4893 Peoria Disposal Co. 4700 North Sterling Ave. Peoria, Ill. 61614 **2** 309-676-4893

Quad Cities Landfill County Rock Island Municipality Milan Location 13606 Knoxville Road **Location** 309-787-2303 Hours of operation Mon.-Fri.: 7 a.m. - 4 p.m.; Sat.: 7 a.m. - noon** Wastes accepted Municipal, nonhazardous special Tipping fee \$8 per cubic yard BFI Waste Systems of North America Inc.* Owner

BFI Waste Systems of North America Inc.

Operator *A subsidiary of Browning-Ferris Industries Inc.; **For Phases 1-3; Mon.-Sat.: 5 a.m. - 6 p.m. for Phase 4.

Facility Facts	
Identification number	1610400007
Design capacity, airspace cu.yds.	9,120,000 for Phases 1-3; 7,545,000 for Phase 4
Total permitted landfill area, acres	411
Permitted disposal area, acres	172
Highest permitted elevation, feet (msl)	775 (Ph. 1-3); 825 for Phase 4
Leachate monitoring stations	19 (Ph. 1-3); +3 for Phase 4
Groundwater monitoring wells	30 (Ph. 1-3); +20 for Phase 4
Methane collection system	Gas-to-energy (planned)
Years remaining, estimated by landfill	20
Date/year to open C date/year to close	1983 - 2019

Wastes Received: 1996, 1997, 1998

TOTAL WASTES ACCEPTED		OUT OF STATE WASTES ACCEPTED		CCEPTED_		
	gate cu. yds	tons	tons/day	gate cu/yds.	tons	% of total
1996	651,962	197,564	760	363,527	110,160	56
1997	663,040	200,921	773	410,357	124,351	62
1998	863,650	261,712	1,006	430,990	130,603	50

1997 State of Origin: Iowa, Minnesota, Wisconsin 1998 State of Origin: Iowa, Minnesota, Wisconsin

Remaining Capacities: Jan. 1, 1998, and Jan. 1, 1999

1998 certified gate cu. yds. (tons)	16,521,000	(5,006,000)
1999 certified gate cu. yds. (tons)	16,999,000	(5,148,000)

Audits and Inspections	
Solid Waste Mgt. Fees paid in 1998	\$177,279
Last audited by Illinois EPA	12-9-97
Facility inspected by	Illinois EPA, Peoria Regional Office

Contacts

Owner Operator

BFI Waste Systems of North America Inc.* BFI Waste Systems of North America Inc. 13606 Knoxville Road 13606 Knoxville Road Milan, Ill. 61264 Milan, Ill. 61264 **2** 309-787-2303 **2** 309-787-2303

*A subsidiary of Browning-Ferris Industries Inc., 757 N. Eldridge, Houston, Texas 77079 * 281-870-8100

Spoon Ridge Landfill (inactive)

County	Fulton
Municipality	Fairview
Location	Route 1, Highway 97 North
Location 🖀	309-778-2787
Hours of operation	N/A
Wastes accepted	Municipal, nonhazardous special
Tipping fee	\$22.50 per ton
Owner	BFI Waste Systems of North America Inc.*
Operator	BFI Waste Systems of North America Inc.

^{*}A subsidiary of Browning-Ferris Industries Inc.; *Ceased taking waste on 6-30-98; plans to reopen in 2000 or 2001.

Facility Facts	
Identification number	0578080002
Design capacity, airspace cu.yds.	84,620,000
Total permitted landfill area, acres	N/A
Permitted disposal area, acres	372
Highest permitted elevation, feet (msl)	915
Leachate monitoring stations	19
Groundwater monitoring wells	32
Methane collection system	None
Years remaining, estimated by landfill	43
Date/year to open C date/year to close	5-31-93 - 6-30-98

^{*75-}million in-place cu.-yd. expansion permit granted 12-12-97; facility increased estimated lifetime by 35 years.

Wastes Received: 1996, 1997, 1998

	TOTAL WASTES ACCEPTED			OUT OF STATE WASTES ACCEPTED		
	gate cu. yds	tons	tons/day	gate cu/yds.	tons	% of total
1996	88,923	26,946	104	9,674	2,932	11
1997	75,253	22,804	88	0	0	0
1998	27,427	8,311	32	0	0	0

1997 State of Origin: N/A 1998 State of Origin: Illinois only

Remaining Capacities: Jan. 1, 1998, and Jan. 1, 1999

1998 certified gate cu. yds. (tons)	130,499,000	(39,545,000)
1999 certified gate cu. yds. (tons)	130,465,000	(39,535,000)

Audits and Inspections				
Solid Waste Mgt. Fees paid in 1998	\$6,512			
Last audited by Illinois EPA	6-4-97			
Facility inspected by	Illinois EPA, Peoria Regional Office			

Contacts

Owner Operator

BFI Waste Systems of North America Inc.* Route 1, Highway 97 North

Fairview, Ill. 61432 **3**09-778-2787

BFI Waste Systems of North America Inc.

Route 1, Highway 97 North Fairview, Ill. 61432

☎ 309-778-2787

*A subsidiary of Browning-Ferris Industries Inc., 757 N. Eldridge, Houston, Texas 77079 * 281-870-8100

Tazewell Recycling and Disposal Facility County Tazewell Municipality East Peoria Location 3550 E. Washington St. **Location** 309-694-0295 Hours of operation Mon.-Fri.: 6:30 a.m. - 4 p.m.; Sat.: 7 a.m. - 11:30 a.m. Wastes accepted Municipal, nonhazardous special, liquids for solidification Tipping fee \$18.50 per ton Owner Waste Management of Illinois Inc.* Waste Management of Illinois Inc.* Operator

^{*}A subsidiary of USA Waste Services Inc./Waste Management Inc. Midwest

Facility Facts	
Identification number	1798060004
Design capacity, airspace cu.yds.	4,807,000
Total permitted landfill area, acres	154
Permitted disposal area, acres	110
Highest permitted elevation, feet (msl)	767
Leachate monitoring stations	4
Groundwater monitoring wells	19
Methane collection system	Gas-to-energy
Years remaining, estimated by landfill	3
Date/year to open C date/year to close	1982 - 2002

Wastes Received: 1996, 1997, 1998

	TOTAL WASTES ACCEPTED		OUT OF STATE WASTES ACCEPTED			
	gate cu. yds	tons	tons/day	gate cu/yds.	tons	% of total
1996	2,196,815	665,702	2,560	0	0	0
1997	2,137,617	648,000	2,492	0	0	0
1998	1,368,057	414,563	1,594	0	0	0
1997 Sta	ate of Origin: N/A	1998 State of Origin	n: Illinois only			

Remaining Capacities: Jan. 1, 1998, and Jan. 1, 1999

1998 certified gate cu. yds. (tons)	5,583,000	(1,692,000)
1999 certified gate cu. yds. (tons)	4,201,000	(1,273,000)

Audits and Inspections	
Solid Waste Mgt. Fees paid in 1998	\$298,757
Last audited by Illinois EPA	2-17-98
Facility inspected by	Tazewell County Health Department & Ill. EPA, Peoria Reg.
	Office

Contacts

Owner Operator

Waste Management of Illinois Inc.*

3550 E. Washington Street

East Peoria, Ill. 61611

■ 309-694-0295

Waste Management of Illinois Inc.*

3550 E. Washington Street

East Peoria, Ill. 61611

■ 309-694-0295

^{*}A subsidiary of USA Waste Services Inc./Waste Management Inc. Midwest, 1001 Fannin, Suite 4000, Houston, Texas 77002 * 713-512-6200

Upper Rock Island County Landfill			
Rock Island			
East Moline			
17201 20th Ave. North			
309-496-2396			
MonFri.: 7 a.m 4 p.m.; Sat.: 7 a.m noon			
Municipal, nonhazardous special			
\$22 per ton			
Upper Rock Island County Landfill Inc.*			
Upper Rock Island County Landfill Inc.			

^{*}A subsidiary of Allied Waste Industries Inc.

Facility Facts	
Identification number	1618100014
Design capacity, airspace cu.yds.	7,071,000
Total permitted landfill area, acres	195
Permitted disposal area, acres	97
Highest permitted elevation, feet (msl)	742
Leachate monitoring stations	10
Groundwater monitoring wells	N/A
Methane collection system	Gas-to-energy
Years remaining, estimated by landfill	15
Date/year to open C date/year to close	12-31-81 - 2013

Wastes Received: 1996, 1997, 1998

	TOTAL WASTES ACCEPTED			OUT OF STATE WASTES ACCEPTED		
	gate cu. yds	tons	tons/day	gate cu/yds.	tons	% of total
1996	621,817	188,429	725	91,704	27,789	15
1997	668,363	202,534	779	78,563	23,807	12
1998	1,000,356	303,000	1,165	185,553	56,228	19

1997 State of Origin: Indiana, Iowa 1998 State of Origin: Iowa, Wisconsin

Remaining Capacities: Jan. 1, 1998, and Jan. 1, 1999

1998 certified gate cu. yds. (tons)	16,604,000	(5,032,000)
1999 certified gate cu. yds. (tons)	15,473,000	(4,689,000)

Audits and Inspections				
Solid Waste Mgt. Fees paid in 1998	\$287,620			
Last audited by Illinois EPA	2-24-98			
Facility inspected by	Illinois EPA, Peoria Regional Office			

Contacts

Owner Operator

Upper Rock Island County Landfill Inc.*Upper Rock Island County Landfill Inc.17201 20th Ave. North17201 20th Ave. NorthEast Moline, Ill. 61244East Moline, Ill. 61244☎ 309-496-2396☎ 309-496-2396

^{*}A subsidiary of Allied Waste Industries Inc., 15880 N. Greenway Hayden Loop, Suite 100, Scottsdale, Ariz. 85260 * 602-423-2946. Regional office: 3837 W. 127th St., Alsip, Ill. 60803 708-824-3060

Watts Landfill (inactive*)

County	Rock Island
Municipality	Taylor Ridge
Location	8400 77th St. West
Location 🖀	309-798-2266
Hours of operation	MonFri.: 6 a.m 4 p.m.; Sat.: 7 a.m noon
Wastes accepted	Municipal, nonhazardous special
Tipping fee	\$6.55 per cubic yard
Owner	E.S.G. Watts Inc.
Operator	E.S.G. Watts Inc.

^{*}Permit revoked on 2-5-98 by order of Illinois Pollution Control Board; facility ceased accepting wastes on 3-20-98.

Facility Facts	
Identification number	1618000001
Design capacity, airspace cu.yds.	N/A
Total permitted landfill area, acres	77
Permitted disposal area, acres	77
Highest permitted elevation, feet (msl)	760
Leachate monitoring stations	10
Groundwater monitoring wells	14
Methane collection system	Gas-to-energy (under construction)
Years remaining, estimated by landfill	2
Date/year to open C date/year to close	12-12-72 - 3-20-98*

^{*}On 1-1-98, facility estimated closing in July 1999.

Wastes Received: 1996, 1997, 1998

	TOTAL WASTES ACCEPTED		OUT OF STATE WASTES ACCEPTED			
	gate cu. yds	tons	tons/day	gate cu/yds.	tons	% of total
1996	466,918	141,490	544	203,581	61,691	44
1997	476,583	144,419	555	179,924	54,522	38
1998	99,704	30,213	116	38,116	11,550	38

1997 State of Origin: Iowa, Nebraska 1998 State of Origin: Iowa, Nebraska

Remaining Capacities: Jan. 1, 1998, and Jan. 1, 1999

1998 certified gate cu. yds. (tons)	750,000	(227,000)
1999 certified gate cu. yds. (tons)	858,000	(260,000)

Audits and Inspections Solid Waste Mgt. Fees paid in 1998 \$44,867 Last audited by Illinois EPA 8-13-96 Facility inspected by Illinois EPA, Peoria Regional Office

Contacts

Owner Operator

E.S.G. Watts Inc.

8400 77th St. West

Taylor Ridge, Ill. 61284

■ 309-798-2266

E.S.G. Watts Inc.

8400 77th St. West

Taylor Ridge, Ill. 61284

■ 309-798-2266

Kewanee Solid Waste Transfer Station	
County	Henry
Municipality	Kewanee
Location	Fisher Avenue
Location 🖀	309-852-5286
Hours of operation	Mon Sat.: 8 a.m 2 p.m.
Wastes accepted	Municipal, C & D debris
Tipping fee	\$32.87
Owner	City of Kewanee
Operator	City of Kewanee

Facility Facts	
Identification number	0730650023
Opened, year	1993
Facility acreage	2.10

Wastes I	Wastes Received: 1996, 1997, 1998		
	Tons per year	Tons per day (average)	
1996	7,270	29	
1997	7,900	32	
1998	7,600	31	

Inspections

Contacts

Facility inspected by	Illinois EPA, Peoria Regional Office	
racinty inspected by	illilois El A, i colla Regional Office	

Owner	Operator
City of Kewanee	City of Kewanee
200 W. Third St.	200 W. Third St.
Kewanee, Ill. 61443	Kewanee, Ill. 61443
3 309-852-2611	3 309-852-2611

Monmouth Municipal Transfe	er Station	l	
	County	Warren	
		3.6	

County	Warren
Municipality	Monmouth
Location	836 186th Ave.
Location 2	309-734-2515
Hours of operation	Mon Fri.: 8 a.m 4 p.m.; Sat.: 8 a.m noon
Wastes accepted	Municipal
Tipping fee	Loose \$3.40/cy, compacted \$9.60/cy
Owner	City of Monmouth
Operator	City of Monmouth

Facility Facts		
	Identification number	1878080001
	Opened, year	1983
	Facility acreage	3.5

Wastes Received: 1996, 1997, 1998				
	Tons per year	Tons per day (average)		
1996	3,900	15		
1997	7,800	30		
1998	2,200	8		

Operator

Inspections

ected by Illinois EPA, Peoria Regional Office	nspected by Illinois EPA, Peoria Regional Office
---	--

Contacts Owner

City of Monmouth	City of Monmouth
112 N. Main St.	112 N. Main St.
Monmouth, Ill. 61462	Monmouth, Ill. 61462
3 309-734-2141	2 309-734-2141

Wigand Recycling & Transfer Facility (new)

County	Peoria
Municipality	Chillecothe
Location	19908 N. Route 29
Location 🖀	309-688-0760
Hours of operation	Mon Fri. 7 a.m 6 p.m.; Sat. 7a.m 2p.m.
Wastes accepted	Municipal
Tipping fee	\$7.51/yd.
Owner	Wigand Disposal Co.*
Operator	Wigand Disposal Co.

^{*}A subsidiary of Peoria Disposal Co.

Facility Facts

Identification number	1430205031
Opened, year	1998*
Facility acreage	2

^{*}Permitted to operate on 3-13-98.

Wastes Received: 1996, 1997, 1998

	Tons per year	Tons per day (average)
1996	N/A	N/A
1997	N/A	N/A
1998	1,378	4

Inspections

Facility inspected by Illinois EPA, Peoria Regional Office

Contacts

Owner

Wigand Disposal Co.* 4700 N. Sterling Ave. Peoria, Ill. 61612-9071

2 309-688-0760

Operator

Wigand Disposal Co. 4700 N. Sterling Ave. Peoria, Ill. 61612-9071 ☎ 309-688-0760

^{*}A subsidiary of Peoria Disposal Co.

Knox County Landfill Compost Site		
County	Knox	
Municipality	Wataga	
Location	Box 407	
Location 2	309-375-6795	
Hours of operation	Mon Sat. 5 a.m 6 p.m.	
Wastes Accepted	Landscape waste	
Owner	Knox County Landfill Dept.	
Operator	Knox County Landfill Dept.	

Facility Facts		
	Identification number	0950600001
	Date/Year Open - Date/Year Closed	4-10-90 -
	Permit Expires	5-5-03
	Facility Inspected By	Illinois EPA, Peoria Regional Office

Landscape Waste Received (cu. yds): 1997 & 1998			
	Grass	Leaves	Brush
	cu. yds.	cu. yds.	cu. yds.
1997	N/A	N/A	N/A
1998	N/A	N/A	N/A

Total Landscape Waste Received (tons): 1997 & 1998 1997 tons per year 1,933 1998 tons per year 2,518

1998 Amounts Used/Sold (cubic yards)		
	Composted	Chipped/Shredded
Land Reclamation	0	0
Daily Landfill Cover	0	0
Final Landfill Cover	320	0
Landscaping	150	0
Land Application at Agronomic Rates	0	0
Other	0	0
TOTAL	470	0

Contacts Owner Operator Knox County Landfill Dept. Knox County Landfill Dept. 519 McClure St. 519 McClure St.

 519 McClure St.
 519 McClure St.

 Galesburg, Ill. 61401
 Galesburg, Ill. 61401

 ☎ 309-341-0901
 ☎ 309-341-0901

Monmouth Municipal	
County	Warren
Municipality	Monmouth
Location	836 186th Ave.
Location 2	309-734-2515
Hours of operation	Mon Fri. 8 a.m 4 p.m.; Sat.: 8 a.m noon
Wastes Accepted	Grass, Leaves, Brush
Owner	City of Monmouth
Operator	City of Monmouth

Facility Facts		
	Identification number	1878080001
	Date/Year Open - Date/Year Closed	6-15-90 -
	Permit Expires	6-20-03
	Facility Inspected By	Illinois EPA, Peoria Regional Office

Landscape Waste Received (cu. yds): 1997 & 1998			
	Grass Leaves Brush		
	cu. yds.	cu. yds.	cu. yds.
1997	4,077	4,524	3,179
1998	4,128	1,852	28,501

Total Landscape Waste Received (tons): 1997 & 1998 1997 tons per year 3,013 1998 tons per year 6,297

1998 Amounts Used/Sold (cubic yards)		
	Composted	Chipped/Shredded
Land Reclamation	0	0
Daily Landfill Cover	0	0
Final Landfill Cover	0	100
Landscaping	561	150
Land Application at Agronomic Rates	0	0
Other	0	26
TOTAL	561	276

Firewood also sold.

Owne	•	Operator
Conta	ects	

 City of Monmouth
 City of Monmouth

 112 N. Main St.
 112 N. Main St.

 Monmouth, Ill. 61462
 Monmouth, Ill. 61462

 ☎ 309-734-2141
 ☎ 309-734-2141

Pekin Composting Facility		
County	Tazewell	
Municipality	Pekin	
Location	14379 Illinois Route 29	
Location 🖀	309-353-3333	
Hours of operation	Mon Fri. 7:30 a.m 4 p.m.	
Wastes Accepted	Grass, Leaves, Brush	
Owner	J. D. Mahoney (Pekin Recycling Center)	
Operator	City of Pekin	

Facility Facts		
	Identification number	1790600019
	Date/Year Open - Date/Year Closed	4-13-94 -
	Permit Expires	4-12-04
	Facility Inspected By	Tazewell County Health Dept. & Illinois EPA, Peoria Regional
		Office

Landscap	Landscape Waste Received (cu. yds): 1997 & 1998			
	Grass Leaves Brush			
	cu. yds.	cu. yds.	cu. yds.	
1997	2,919	2,919	2,919	
1998	3,230	3,230	3,230	

Total Landscape Waste Received (tons): 1997 & 1998		
1997 tons per year	2,480	
1998 tons per year	2,745	

1998 Amounts Used/Sold (cubic yards)		
	Composted	Chipped/Shredded
Land Reclamation	0	0
Daily Landfill Cover	0	0
Final Landfill Cover	4,845	0
Landscaping	0	0
Land Application at Agronomic Rates	4,845	0
Other	0	0
TOTAL	9,690	0

Contacts Owner Operator J. D. Mahoney (Pekin Recycling Center) 14379 Illinois Route 29 City of Pekin 400 Margaret St.

 Pekin, Ill. 61554
 Pekin, Ill. 61554

 ☎ 309-347-7166
 ☎ N/A

Peoria City/County Landfill #1 Compost Site		
County	Peoria	
Municipality	Brimfield	
Location	11501 W. Cottonwood Road	
Location 🖀	309-688-0760	
Hours of operation	N/A	
Wastes Accepted	Grass, Leaves, Brush	
Owner	City of Peoria/County of Peoria/Joint Solid Waste Disposal	
	Facility Board	
Operator	Waste Management of Illinois Inc.*	

Facility Facts		
	Identification number	1438165005
	Date/Year Open - Date/Year Closed	6-1-90 -
	Permit Expires	6-1-03
	Facility Inspected By	Illinois EPA, Peoria Regional Office

Landscape Waste Received (cu. yds): 1997 & 1998			
	Grass	Leaves	Brush
	cu. yds.	cu. yds.	cu. yds.
1997	8,304	14,404	14,100
1998	2,970	6,153	20,972

Total Landscape Waste Received (tons): 1997 & 1998		
1997 tons per year	8,317	
1998 tons per year	5,564	

1998 Amounts Used/Sold (cubic yards)			
	Composted	Chipped/Shredded	
Land Reclamation	0	0	
Daily Landfill Cover	0	4,000	
Final Landfill Cover	13,337	0	
Landscaping	0	0	
Land Application at Agronomic Rates	0	0	
Other	0	0	
TOTAL	13,337	4,000	

Contacts Owner Operator

City of Peoria/County of Peoria/ Joint Solid Waste Disposal Facility Board 419 Fulton St. Peoria, Ill. 61612

2 309-494-8800

Waste Management of Illinois Inc.*
11501 W. Cottonwood Road
Brimfield, Ill. 61517
309-565-4281

^{*}Waste Management assumed operations after first quarter of 1998.

Quad Cities Landfill (closed)		
County	Rock Island	
Municipality	Milan	
Location	13606 Knoxville Road	
Location 🖀	309-787-2303	
Hours of operation	N/A	
Wastes Accepted	N/A	
Owner	BFI Waste Systems of North America Inc.	
Operator	BFI Waste Systems of North America Inc.	

Facility Facts		
	Identification number	1610400007
	Date/Year Open - Date/Year Closed	8-22-89 - 4-1-97
	Permit Expires	7-1-97
	Facility Inspected By	Illinois EPA, Peoria Regional Office

Landscape	Landscape Waste Received (cu. yds): 1997 & 1998			
	Grass	Leaves	Brush	
	cu. yds.	cu. yds.	cu. yds.	
1997	2	0	0	
1998	0	0	0	

Total Landscape Waste Received (tons): 1997 & 1998		
1997 tons per year	120	
1998 tons per year	0	_

1998 Amounts Used/Sold (cubic yards)		
	Composted	Chipped/Shredded
Land Reclamation	0	0
Daily Landfill Cover	0	0
Final Landfill Cover	0	0
Landscaping	0	0
Land Application at Agronomic Rates	0	0
Other	0	0
TOTAL	0	0

Contacts	
Owner	Operator
BFI Waste Systems of North America Inc.	BFI Waste Systems of North America Inc.
13606 Knoxville Road	13606 Knoxville Road
Milan, Ill. 61264	Milan, Ill. 61264

309-787-2303

309-787-2303

Upper Rock Island County Landfill			
County	Rock Island		
Municipality	East Moline		
Location	17201 20th Avenue North		
Location 🖀	309-496-2396		
Hours of operation	Mon Fri. 7 a.m 4 p.m.; Sat.: 7 a.m noon		
Wastes Accepted	Grass, Leaves, Brush		
Owner	Upper Rock Island County Landfill		
Operator	Upper Rock Island County Landfill		

Facility Facts		
	Identification number	1618100014
	Date/Year Open - Date/Year Closed	8-16-93 -
	Permit Expires	8-30-01
	Facility Inspected By	Illinois EPA, Peoria Regional Office

Landscap	Landscape Waste Received (cu. yds): 1997 & 1998				
	Grass	Leaves	Brush		
	cu. yds.	cu. yds.	cu. yds.		
1997	8,000	2,683	867		
1998	6,080	1,975	1,460		

Total Landscape Waste Received (tons): 1997 & 1998 1997 tons per year 3,841 1998 tons per year 3,046

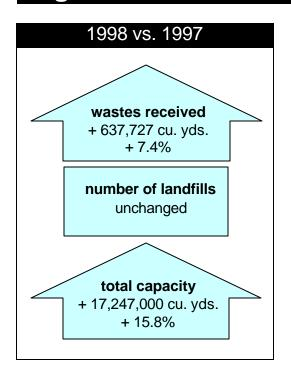
1998 Amounts Used/Sold (cubic yards)		
	Composted	Chipped/Shredded
Land Reclamation	0	486
Daily Landfill Cover	1,074	0
Final Landfill Cover	1,400	0
Landscaping	0	0
Land Application at Agronomic Rates	0	0
Other	0	0
TOTAL	2,474	486

2 309-496-2396

Contacts Owner Upper Rock Island County Landfill 17201 20th Avenue North East Moline, Ill. 61244 Contacts Upper Rock Island County Landfill 17201 20th Avenue North East Moline, Ill. 61244

2 309-496-2396

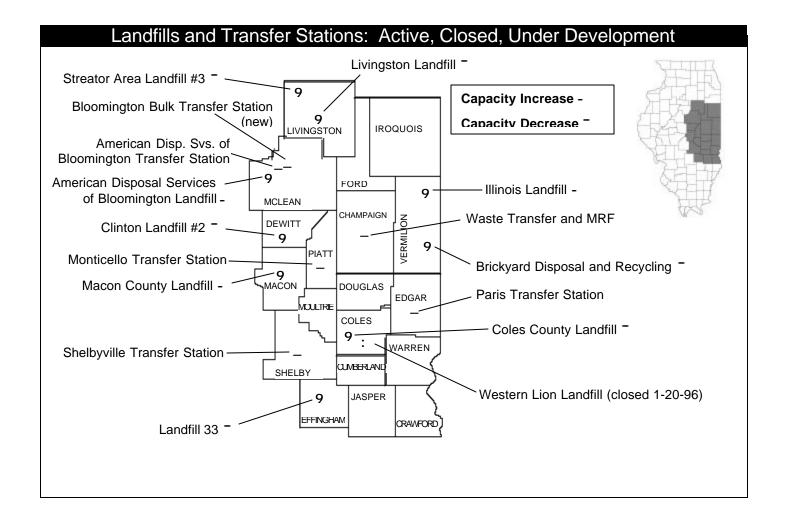
Landfills Transfer Stations Compost Facilities



Pour of the State's seven regions reported greater landfill capacity than one million cubic yards at the end of 1998 than at the close of the previous year. Region Four was second in the state with an increase of 17.2 million gate cubic yards, or 15.8 percent, and Region One (Northwestern) had a gain of 107.9 million gate cubic yards, or 150.5 percent. Included in Region 4's figure is a 29 million in-place cubic yard expansion at Livingston Landfill permitted in February 1997, making it the second largest landfill in the state. Other Regions showing increases are Region 3 (Peoria/Quad Cities) with 4.8 percent and Region 5 (West Central Illinois) with only a 2.2 percent increase.

Two additional landfills in Region Four were granted permits for expansions totaling 16.5 million in-place cubic yards to add to the Agency-required "snapshot" of available landfill capacity totaled each Jan. 1st.

Illinois Landfill, Hoopeston, received a permit on Feb. 4, 1998, for a 15 million cubic yard expansion; and Macon County Landfill, Decatur, received a permit on June 1, 1998, for a 1.5 million cubic yard expansion.



With 17.2 million more cubic yards of capacity this year than last (a 15.8% increase) this Region is third behind Region 3 (Peoria/Quad Cities) and Region 1 (Northwestern Illinois) in Illinois in terms of capacity share.

Livingston Landfill dominated waste receipts & capacity. . .

During 1998, Region Four's nine active landfills accepted 9.3 million gate cubic yards of wastes, an increase of some 638,000 cubic yards over 1997's total, only a 7.4% increase.

Livingston Landfill accepted 5.3 million gate cubic yards of wastes, or about 57 percent of wastes landfilled in the region. Livingston led the region and ranked first in the state in wastes received during the year and second in the state in terms of capacity.

Following sharp declines in wastes accepted in recent years, American Disposal Services of Bloomington Landfill was dead last of all 58 landfills that accepted wastes in 1998. In 1994, this facility took in more than 300,000 cubic yards, a number that plummeted to 6,893 cubic yards in 1995, and continued to drop to 293 cubic yards in 1998. Formerly known as Sexton/McLean County Landfill, this facility was acquired by American Disposal Services of Illinois Inc. and renamed in December 1997. The transfer station of the same name ranked 20th in the State for waste transferred.

Macon and Vermilion counties have delegated duties

The Illinois EPA has delegated inspection authority to Ambraw Valley Solid Waste Agency, the Macon County Solid Waste Management Department and the Vermilion County Health Department.

Counties	19
Area (square miles)	12,096
Population (est.)	847,185
Landfill life expectancy	
Years remaining	13.5 -
Landfills	
Active in 1998	9
Closed in 1996	1
Open past 2001	8
Transfer Stations	
Active in 1998	6
New in 1997	1
Compost facilities	
Active in 1998	5

Total remaining capacity (from table below) divided by total wastes accepted. Tells how long the region may be served by local landfills at current disposal rates, barring capacity adjustments, until capacity is depleted.

Landfills: Wast	es Accepte	ed 1998;	Remainin	g Ca	pacities Ja	an. 1,	, 1999	
			Was	-	Capad		Disp. Area	Close
	Municipality	County	Cu. Yds.	Rank	Cu. Yds.	Rank ²	Acres	Year
American Disposal Landfill	Bloomington	McLean	293	58	1,704,000	38	31	2007
Brickyard Disposal and Recyc. —	Danville	Vermilion	748,588	22	21,753,000	13	154	2028
Clinton Landfill #2	Clinton	DeWitt	759,500	21	7,624,000	26	64	2009
Coles County Landfill	Charleston	Coles	381,136	30	525,000	54	43	2000
Illinois Landfill ⁻³	Hoopeston	Vermilion	216,177	42	22,284,000*	12	N/A	2024
Landfill 33	Effingham	Effingham	138,555	46	1,364,000	44	41	2022
Livingston Landfill	Pontiac	Livingston	5,319,565	1	59,318,000	2	252	2010
Macon County Landfill ⁴	Decatur	Macon	1,053,230	12	10,175,000	21	25	2010
Streator Area Landfill #3 ⁻⁵	Streator	Livingston	693,813	23	1,384,000	42	20.4	2003
CLOSED Western Lion Landfill	Charleston	Coles	0	N/A	0	N/A	26	1996
Totals			9,310,857		126,131,000			

Five landfills accepted out-of-state wastes during 1998 totaling 116,113 cubic yards, or 1% of the region's total.

¹ Standing among 58 landfills that accepted wastes during 1998.

² Standing among 56 landfills that reported capacity as of Jan. 1, 1999.

³ Included is a 15 million in-place cubic yard expansion permit granted on 2-4-98; expected closure could extend to 2024.

⁴ Macon County Footnote.

⁵ Included is a 1.5 million in-place cubic yard expansion permit granted on 6-1-98.

Questions and Complaints

Illinois EPA Region Four field office personnel investigate reports of suspected illegal waste disposal, and inspect the region's landfills, transfer stations and compost facilities, except in **Crawford**, **Macon and Vermilion counties**, where joint responsibility has been delegated to local authorities.

Questions or complaints concerning pollution control facilities, open dumping or other incidents should be directed to the office having jurisdiction over the site:

Illinois EPA 2125 S. 1st St.

Champaign, III. 61820 Phone: 217-333-8361 Fax: 217-244-4161

Ambraw Valley Solid Waste Agency (Crawford County)

Box 83

Robinson, III. 62454 Phone: 217-544-7045 Fax: 618-945-7118

Macon County Solid Waste Management Department Room 501

141 S. Main

Decatur, III. 62523 Phone: 217-425-4505 Fax: 217-424-1459

Vermilion County Health Department

200 S. College St., Suite A

Danville, III. 61832 Phone: 217-431-2662 Fax: 217-431-7483 Delegation agreements authorize these agencies to conduct many of the duties that would otherwise have to be performed by the Illinois EPA field office: investigating and enforcing suspected violations of land pollution laws and reports of open dumping, and inspecting landfills, transfer stations and compost facilities permitted through the Agency's Bureau of Land. (Inspections also include industrial landfills, or monofills, and landfills that closed prior to 1996; these facilities are not included in this report.)

Ambraw Valley is recently on board in August 1999, inspecting one new landfill and several closed sites. Macon County has one active landfill and two compost facilities, Vermilion County has two active landfills and one compost facility. Neither county contains solid waste transfer stations.

A transfer station in Bloomington handled 82 percent of wastes

The region's transfer stations reported handling more than 152,000 tons of solid wastes in 1998. Of those voluntarily reporting, American Disposal Services facility in Bloomington moved 82 percent of this tonnage showing the slow activity of McLean County's only landfill. Total wastes transferred equaled only 2 percent of the wastes landfilled in Region Four during the year.

Transfer Stati	ons: Waste	es Handled	1998
	Municipality	County	Tons
American Disposal Serv.	Bloomington	McLean	124,373
Bloomington Bulk Transfer ¹	Bloomington	McLean	N/A
Monticello Transfer Station	Monticello	Piatt	1,320
Paris Transfer Station	Paris	Edgar	12,500
Shelbyville Disposal Serv.	Shelbyville	Shelby	4,605
Waste Transfer & MRF Total	Champaign	Champaign	9,300 152,098
¹ Newly permitted in 1997.			

Composting activity was slight

More than 22,000 tons of landscape wastes were processed at five compost facilities in Region Four. This tonnage was about less than one percent all municipal wastes accepted at the region's landfills during 1998.

Compost Facilities: Wastes Accepted 1998			
	Municipality	County	Tons
Brickyard Disposal	Danville	Vermilion	2,346
Coles County Landfill	Charleston	Coles	1,222
Landscape Recycling	Urbana	Champaign	9,649
Macon County Composting	Decatur	Macon	5,100
Macon County Landfill	Decatur	Macon	3,814
Total			22,131

Old data affects region's recycling rate

The Agency does not regulate recycling nor does it possess any mechanism to compel county recycling coordinators to respond to Agency surveys seeking current recycling rates. Recycling rates in this region range from 5% to 38%.

In Region Four, only four of 19 county recycling coordinators offered data for 1998, a 20% response rate. Nearly 80 percent of the data dates from before 1998.

The region's multiyear average recycling rate is 23 percent. —

Municipal Wastes Recycled					
	Estimated Population	Waste Ge	nerated	Waste I	Recycled
County	as of 7-1-98	Tons	PCD	Tons	Percent
Champaign	168,473	194,569	6.3	43,948	23
Clark	17,572	19,121	6.5	1,544	8
Coles	51,312	68,300	7.2	5,010	7
Crawford	19,464	16,340	4.6	2,895	18
Cumberland	11,172	12,860	6.4	1,035	8
DeWitt	16,781	10,148	3.4	742	7
Douglas	19,782	12,964	3.6	880	7
Edgar	19,905	22,339	6.2	1,091	5
Effingham	33,280	17,288	3	4,925	29
Ford	14,049	7,948	3.1	468	6
Iroquois	30,787	28,599	5	3,669	13
Jasper	10,609	3,485	1.8	164	5
Livingston	40,316	45,616	6.4	6,800	15
Macon	114,265	123,790	5.7	46,578	38
McLean	140,797	204,070	7.9	73,371	36
Moultrie	14,433	16,526	6.4	1,351	8
Piatt	16,498	8,595	3	397	5
Shelby	22,593	25,557	6.2	2,159	9
Vermilion	85,097	87,795	5.6	14,385	16
Totals	847,185	925,910	6.0	211,412	23% ¹
¹ Regional average					

Municipal Waste Management Plans

The Solid Waste Planning and Recycling Act required all Illinois counties and the city of Chicago to develop, adopt and implement 20-year municipal waste management plans.

Plans include programs and recommendations to achieve solid waste management goals, which typically include waste reduction, recycling, incineration and landfilling as program options.

The law requires each plan to include a program designed to recycle 15 percent of municipal wastes by the end of the third year of the program and 25 percent of municipal wastes by the end of the fifth year, depending upon the availability of markets.

Every five years each plan must identify changes in planning areas, evaluate progress in plan implementation and, if necessary, revise plan recommendations and goals. The county also has the option of updating its solid waste generation rate. The plan is then submitted to the Illinois EPA for review and comment.

Five year plan updates were submitted by Champaign, Iroquois, Macon and McLean Counties.

Questions concerning these plans and their availability should be directed to the appropriate local administrators listed in Appendix K.

Details concerning Region Four landfills, transfer stations, and compost facilities follow on pages R4.6 through R4.26.

American Disposal Services of Bloomington Landfill

County	McLean
Municipality	Bloomington
Location	West Oakland Avenue Road
Location 🖀	309-828-3913
Hours of operation	MonFri.: 7:30 a.m 3 p.m.; Sat.: 7:30 a.m 11 a.m.
Wastes accepted	Municipal, nonhazardous special
Tipping fee	\$8.35 per cubic yard
Owner	American Disposal Services of Illinois Inc.*
Operator	American Disposal Services of Illinois Inc.

^{*}Formerly Sexton/McLean County Landfill; facility renamed in December 1997.

Facility Facts	
Identification number	1130200042
Design capacity, airspace cu.yds.	1,900,000
Total permitted landfill area, acres	55
Permitted disposal area, acres	31
Highest permitted elevation, feet (msl)	788
Leachate monitoring stations	4
Groundwater monitoring wells	19
Methane collection system	None
Years remaining, estimated by landfill	10
Date/year to open C date/year to close	4-30-90 - 2007

Wastes Received: 1996, 1997, 1998

	TOTAL WASTES ACCEPTED			OUT OF STATE WASTES ACCEPTED		
	gate cu. yds	tons	tons/day	gate cu/yds.	tons	% of total
1996	2,500	758	3	0	0	0
1997	1,180	358	1	0	0	0
1998	293	89	<1	0	0	0
1997 Sta	te of Origin: N/A	1998 State of C	Origin: N/A			

Remaining Capacities: Jan. 1, 1998, and Jan. 1, 1999

1998 certified gate cu. yds. (tons)	1,650,000	(500,000)
1999 certified gate cu. yds. (tons)	1,704,000	(516,000)

Audits and Inspections					
Solid Waste Mgt. Fees paid in 1998	\$500				
Last audited by Illinois EPA	8-4-98				
Facility inspected by	Illinois EPA, Champaign Regional Office				

Contacts

Owner Operator

American Disposal Services of Illinois Inc.*

3837 West 127th St.

Alsip, Ill. 60803

Pro8-824-3060

American Disposal Services of Illinois Inc.

Rural Route 3

Bloomington, Ill. 61701

309-828-3383

^{*}Permit transferred from John Sexton Contractors Co. in December 1997.

Brickyard Disposal and Recycling				
County	Vermilion			
Municipality	Danville			
Location	601 E. Brickyard Road			
Location 2	217-431-3242			
Hours of operation	MonFri.: 7 a.m 3:45 p.m.; Sat.: 7 a.m 11:45 a.m.			
Wastes accepted	Municipal, nonhazardous special			
Tipping fee	\$25.00 per ton			
Owner	Brickvard Disposal and Recycling*			

Brickyard Disposal and Recycling

Operator

^{*}A subsidiary of Allied Waste Industries Inc.

Facility Facts	
Identification number	1838040029
Design capacity, airspace cu.yds.	N/A
Total permitted landfill area, acres	293
Permitted disposal area, acres	154
Highest permitted elevation, feet (msl)	716
Leachate monitoring stations	6
Groundwater monitoring wells	31
Methane collection system	None
Years remaining, estimated by landfill	33
Date/year to open C date/year to close	12-31-72 - 2028

	TOTAL W	TOTAL WASTES ACCEPTED			OUT OF STATE WASTES ACCEPTED		
	gate cu. yds	tons	tons/day	gate cu/yds.	tons	% of total	
1996	655,457	198,623	764	7,751	2,349	1	
1997	717,171	217,325	836	35,101	10,637	5	
1998	748,588	226,845	872	71,663	21,716	10	
1997 State of Origin: Indiana		1998 State of	Origin: Indiana	_			

Remaining Capacities: Jan. 1, 1998, and Jan. 1, 1999

1998 certified gate cu. yds. (tons)	23,662,000	(7,170,000)	
1999 certified gate cu. yds. (tons)	21,753,000	(6,592,000)	

Audits and Inspections					
Solid Waste Mgt. Fees paid in 1998	\$209,066				
Last audited by Illinois EPA	6-17-97				
Facility inspected by	Vermilion County Health Department & Ill. EPA, Champaign				
	Reg. Office				

Contacts

OwnerOperatorBrickyard Disposal and Recycling*Brickyard Disposal and RecyclingP.O. Box 515P.O. Box 515Danville, Ill. 61834Danville, Ill. 61834☎ 217-442-8139☎ 217-431-3272

*A subsidiary of Allied Waste Industries Inc., 15880 N. Greenway Hayden Loop, Suite 100, Scottsdale, Ariz. 85260 602-423-2946. Regional office: 13570 St. Charles Rock Road, Bridgeton, Mo. 63044 314-739-1919

Clinton Landfill #2	
County	DeWitt
Municipality	Clinton
Location	Route 51 South
Location 🖀	309-676-4893
Hours of operation	MonFri.: 7 a.m 4 p.m.; Sat.: 7 a.m 11 a.m.
Wastes accepted	Municipal, nonhazardous special
Tipping fee	\$7.75 per cubic yard
Owner	Clinton Landfill #2 Inc.*
Operator	Clinton Landfill #2 Inc.

^{*}A subsidiary of Peoria Disposal Co.

Facility Facts	
Identification number	0398080007
Design capacity, airspace cu.yds.	N/A
Total permitted landfill area, acres	80
Permitted disposal area, acres	64
Highest permitted elevation, feet (msl)	758
Leachate monitoring stations	5
Groundwater monitoring wells	13
Methane collection system	None
Years remaining, estimated by landfill	12
Date/year to open C date/year to close	1990 - 2009

	Wastes	Received:	1996.	1997.	1998
--	--------	-----------	-------	-------	------

	TOTAL WASTES ACCEPTED			OUT OF STATE WASTES ACCEPTED		
	gate cu. yds	tons	tons/day	gate cu/yds.	tons	% of total
1996	709,100	214,879	827	6,111	1,852	<1
1997	719,211	217,943	838	3,328	1,008	<1
1998	759,500	230,152	885	1,900	576	<1

1997 State of Origin: Arizona, Indiana, Iowa, Missouri, Wisconsin 1998 State of Origin: Arizona, Indiana, Iowa, Minnesota, Missouri, Tennessee, Texas, Wisconsin

Remaining Capacities: Jan. 1, 1998, and Jan. 1, 1999

1998 certified gate cu. yds. (tons)	8,395,000	(2,544,000)
1999 certified gate cu. yds. (tons)	7,624,000	(2,310,000)

Audits and Inspections

id Waste Mgt. Fees paid in 1998	\$217579
Last audited by Illinois EPA	9-29-98
Facility inenceted by	Illinois EDA Champaign Pagional Office

Facility inspected by Illinois EPA, Champaign Regional Office

Contacts

Owner Operator

Clinton Landfill #2 Inc.*

P.O. Box 9071

Peoria, Ill. 61612

■ 309-676-4893

Clinton Landfill #2 Inc.

P.O. Box 9071

Peoria, Ill. 61612

■ 309-676-4893

^{*}A subsidiary of Peoria Disposal Co., 4700 N. Sterling Ave., Peoria, Ill. 61615

Coles County Landfill County Coles Municipality Charleston Location Illinois Route 316 and Loxa Road Location 🖀 217-345-7414 Hours of operation Mon.-Fri.: 6 a.m. - 3:30 p.m.; Sat.: 6 a.m. - 11 a.m. Wastes accepted Municipal, nonhazardous special Tipping fee \$10.05 per cubic yard Owner ERC/Coles County Landfill Operator ERC/Coles County Landfill

^{*}A subsidiary of Allied Waste Industries Inc.

Facility Facts	
Identification number	0298050007
Design capacity, airspace cu.yds.	N/A
Total permitted landfill area, acres	80
Permitted disposal area, acres	43
Highest permitted elevation, feet (msl)	735
Leachate monitoring stations	2
Groundwater monitoring wells	19
Methane collection system	Flares
Years remaining, estimated by landfill	2
Date/year to open C date/year to close	1979 - 2000

	TOTAL WASTES ACCEPTED			OUT OF STATE WASTES ACCEPTED		
	gate cu. yds	tons	tons/day	gate cu/yds.	tons	% of total
1996	311,167	94,293	363	0	0	0
1997	408,428	123,766	476	0	0	0
1998	381,136	115,496	444	0	0	0
1997 Sta	ate of Origin: N/A	1998 State of Ori	gin: N/A			

Remaining Capacities: Jan. 1, 1998, and Jan. 1, 1999

1998 certified gate cu. yds. (tons)	1,148,000	(348,000)	
1999 certified gate cu. yds. (tons)	525,000	(159,000)	

Audits and Inspections					
Solid Waste Mgt. Fees paid in 1998	\$97,759				
Last audited by Illinois EPA	11-10-98				
Facility inspected by	Illinois EPA, Champaign Regional Office				

Contacts

Owner Operator

ERC/Coles County Landfill
601 E. Brickyard Road
West Illinois Route 316, P.O. Box 31
Danville, Ill. 61832
Charleston, Ill. 61920

217-442-8139
217-354-7414

*A subsidiary of Allied Waste Industries Inc., 15880 N. Greenway Hayden Loop, Suite 100, Scottsdale, Ariz. 85260 602-423-2946. Regional Office: 13570 St. Charles Rock Road, Bridgeton, Mo. 63044 314-739-1919

County	Vermilion
Municipality	Hoopeston
Location	County Road 4000 North
Location 🕿	217-442-5553
Hours of operation	MonFri.: 7 a.m 3:30 p.m.; Sat.: 7 a.m 11:30 a.m.
Wastes accepted	Municipal, nonhazardous special
Tipping fee	\$9 per cubic yard
Owner	Illinois Landfill Inc.*
Operator	Illinois Landfill Inc.

Trisubstituty of Timed Waste industries inc.	
Facility Facts	
Identification number	1830450009
Design capacity, airspace cu.yds.	N/A
Total permitted landfill area, acres	N/A
Permitted disposal area, acres	N/A
Highest permitted elevation, feet (msl)	N/A
Leachate monitoring stations	N/A
Groundwater monitoring wells	N/A
Methane collection system	Gas-to-energy (planned)
Years remaining, estimated by landfill	26
Date/year to open C date/year to close	12-31-91 - 2024

w aster	s Keceiveu: 1990,	1997, 1990				
	TOTAL WASTES ACCEPTED			OUT OF STATE WASTES ACCEPTED		
	gate cu. yds	tons	tons/day	gate cu/yds.	tons	% of total
1996	175,763	53,262	205	57,240	17,345	33
1997	145,216	44,005	169	5,911	1,791	4
1998	216,177	65,508	252	9,964	3,019	5
1997 Sta	te of Origin: Indiana	1998 State of	Origin: Indiana		•	•

Remaining Capacities: Jan. 1, 1998, and Jan. 1, 1999								
273,000	(83,000)							
22,284,000*	(6,753,000)							
	,							

*Included is a 15-million in-place cubic-yard expansion permit granted on 2-24-98.

Audits and Inspections	
Solid Waste Mgt. Fees paid in 1998	\$25,000
Last audited by Illinois EPA	5-5-98
Facility inspected by	Vermilion County Health Department & Ill. EPA, Champaign
	Reg. Office

	Facility inspected by	Vermilion County Health Department & III. EPA, Champaign
		Reg. Office
Contacts		

Operator

 Illinois Landfill Inc.*
 Illinois Landfill Inc.

 P.O. Box 29
 P.O. Box 29

 Hoopeston, Ill. 60942
 Hoopeston, Ill. 60942

 ☎ 217-283-6242
 ☎ 217-283-6242

Owner

^{*}A subsidiary of Allied Waste Industries Inc., 15880 N. Greenway Hayden Loop, Suite 100, Scottsdale, Ariz. 85260 602-423-2946; Regional office 3837 W. 127th St., Alsip, Ill. 60803 708-824-3060

Landfill 33	
County	Effingham
Municipality	Effingham
Location	1713 S. Willow
Location 2	217-342-3747
Hours of operation	MonFri.: 7 a.m 3 p.m.; Sat.: 7 a.m 11 a.m.
Wastes accepted	Municipal, nonhazardous special
Tipping fee	\$10 per cubic yard

Landfill 33 Ltd.*

Richard Deibel

Owner

Operator

^{*}Mildred Wendt Estate, legal owner. **Richard Deibel, certified operator.

Facility Facts	
Identification number	0498100007
Design capacity, airspace cu.yds.	N/A
Total permitted landfill area, acres	80
Permitted disposal area, acres	41
Highest permitted elevation, feet (msl)	602
Leachate monitoring stations	5
Groundwater monitoring wells	21
Methane collection system	None
Years remaining, estimated by landfill	12
Date/year to open C date/year to close	1981 - 2022

Wastes Received: 1996, 1997, 1998

	TOTAL WASTES ACCEPTED			OUT OF STATE WASTES ACCEPTED		
	gate cu. yds	tons	tons/day	gate cu/yds.	tons	% of total
1996	104,688	31,724	122	0	0	0
1997	121,357	36,775	141	0	0	0
1998	138,555	41,986	161	0	0	0
1997 Sta	nte of Origin: N/A	1998 State of Or	igin: N/A			

Remaining Capacities: Jan. 1, 1998, and Jan. 1, 1999

1998 certified gate cu. yds. (tons)	1,461,000	(443,000)
1999 certified gate cu. yds. (tons)	1,364,000	(413,000)

Audits and Inspections	
Solid Waste Mgt. Fees paid in 1998	\$25,000
Last audited by Illinois EPA	10-20-98
Facility inspected by	Illinois EPA, Champaign Regional Office

Contacts

217-342-2803

OwnerOperatorLandfill 33 Ltd.*Richard Deibel715 S. First804 GlenwoodEffingham, Ill. 62401Effingham, Ill. 62401

*Mildred Wendt Estate, 715 S. 1st, Effingham, Ill. 62401 217-342-2803.

**Richard Deibel, 804 Glenwood, Effingham, Ill. 62401 217-342-3747.

217-342-3747

	4 T 1C	11				
ivin	gston Landfi	<u> </u>				
			County	Livingston		
		N	Municipality	Pontiac		
			Location	Rowe Road, west of R	oute 23	
			Location 🖀	815-844-3054		
			of operation	MonSat.: 5:30 a.m	<u> </u>	
		was	stes accepted	Municipal, nonhazardo	ous speciai	
			Tipping fee	\$23 per ton American Disposal Ser	riosa of Illina	via Ina *
			Owner Operator	American Disposal Ser		
'ounts/	Dienosal (Illinois) Ir	no margad into An		l Services of Illinois Inc. i		ois inc.
•	Facts	ic. merged into An	nerican Disposa	i services of miniots inc. i	ii carry 1776.	
ıcıııty	Facts	T.1	4	1050210002		
	Doo	ign capacity, airs	tion number	1058210002		
		ign capacity, airs permitted landfil		34,995,000 550		
	· · · · · · · · · · · · · · · · · · ·	Permitted disposa		252		
		ermitted elevatio		785		
		Leachate monitor		36		
		roundwater moni		14		
		Methane collec		Gas-to-energy (under o	construction)	
	Years ren	naining, estimate		12		
		to open C date/	•	1978 - 2010		
		-				
astes	Received: 1990	5, 1997, 1998				
		WASTES ACCE	TED	OUT OF ST.	ATE WASTI	ES ACCEPTED_
	gate cu. yds	tons	tons/day	gate cu/yds.	tons	% of total
96	2,855,962	865,443	3,329	3,830	1,160	<1
97	5,447,732	1,650,828	6,349	13,520	4,097	<1
98	5,319,565	1,611,989	6,200	7,946	2,408	<1
97 Stat	te of Origin: Indiana	1998 State of 0	Origin: Indiana			
emair	ning Capacities:	Jan. 1, 1998,	and Jan. 1, 1	999		
	199	8 certified gate ci	u. vds. (tons)	66,496,000*		(20,150,000)
		9 certified gate cu	-	59,318,000		(17,975,000)
nclude	d is a 29-million in-p					(17,575,000)
	and Inspections		F	8		
	*	Waste Mgt. Fees	naid in 1998	\$1,505,385		
	Soliu	Last audited by	_	3-31-98		
			inspected by	Illinois EPA, Champaig	gn Regional C	Office
		2 112110	Fwww.J	pui	, <u>0</u>	.
ontact	S					
wner				Operator		
nerica	n Disposal Services o	of Illinois Inc *		American Disposal Serv	rices of Illinoi	s Inc
	st 127th St.	a minois inc.		P.O. Box 646	ices of minor	
	/ West 12/til St.			1.O. DOX 040		

Pontiac, Ill. 61764

2 815-844-3054

Alsip, Ill. 60803

2 708-824-3060

Macon County Landfill	
County	Macon
Municipality	Decatur
Location	Bear and Hill Road
Location 🖀	217-963-2976
Hours of operation	MonFri.: 6 a.m 3 p.m.; Sat.: 7 a.m 1:30 p.m.
Wastes accepted	Municipal, nonhazardous special
Tipping fee	\$24 per ton
Owner	Macon County Landfill Corp.
Operator	Macon County Landfill Corp.

Facility Facts	
Identification number	1158040008
Design capacity, airspace cu.yds.	3,492,000
Total permitted landfill area, acres	235
Permitted disposal area, acres	25
Highest permitted elevation, feet (msl)	705
Leachate monitoring stations	3
Groundwater monitoring wells	N/A
Methane collection system	Gas-to-energy (planned)
Years remaining, estimated by landfill	7
Date/year to open C date/year to close	1978 - 2010

Wastes Received: 1996, 1997, 1998

	TOTAL WASTES ACCEPTED		OUT OF STATE WASTES ACCEPTED			
	gate cu. yds	tons	tons/day	gate cu/yds.	tons	% of total
1996	651,900	197,545	760	0	0	0
1997	540,378	163,751	630	0	0	0
1998	1,053,230	319,161	1,227	0	0	0

1997 State of Origin: N/A 1998 State of Origin: N/A

Remaining Capacities: Jan. 1, 1998, and Jan. 1, 1999

1998 certified gate cu. yds. (tons)	3,710,000*	(1,124,000)
1999 certified gate cu. yds. (tons)	10,175,000	(3,083,000)

*Included is a 1.5-million in-place cubic yard expansion permit granted on 6-1-98.

Audits and Inspections	
Solid Waste Mgt. Fees paid in 1998	\$197,062
Last audited by Illinois EPA	10-6-98
Facility inspected by	Macon County Solid Waste Management Department & Ill.
	EPA, Champaign Reg. Office

Contacts

Owner Operator

Macon County Landfill Corp.Macon County Landfill Corp.Rural Route 8, Box 115, Hill RoadRural Route 8, Box 115, Hill RoadDecatur, Ill. 62522Decatur, Ill. 62522

217-963-2976 217-963-2976 217-963-2976

County	Livingston
Municipality	Streator
Location	Rural Route 7, 211 Coalville Road
Location 🖀	815-672-0097
Hours of operation	MonFri.: 6:30 a.m 4 p.m.; Sat.: 6:30 a.m noon
Wastes accepted	Municipal, nonhazardous special
Tipping fee	\$26 per ton
Owner	Streator Area Landfill Inc.*
Operator	Streator Area Landfill Inc.

Facility Facts	
Identification number	1054900003
Design capacity, airspace cu.yds.	N/A
Total permitted landfill area, acres	90
Permitted disposal area, acres	20.4
Highest permitted elevation, feet (msl)	657
Leachate monitoring stations	7
Groundwater monitoring wells	20
Methane collection system	Gas-to-energy (planned)
Years remaining, estimated by landfill	4
Date/year to open C date/year to close	1995 - 2003

Wastes Received: 1996, 1997, 1998

	TOTAL WASTES ACCEPTED		OUT OF STATE WASTES ACCEPTED		ACCEPTED_	
	gate cu. yds	tons	tons/day	gate cu/yds.	tons	% of total
1996	479,017	145,157	558	757	229	<1
1997	572,457	173,472	667	664	201	<1
1998	693,813	210,246	809	24,640	7,467	4
1997 Sta	te of Origin: Indiana	1998 State of Origin: Iowa, Indian		l		

Remaining Capacities: Jan. 1, 1998, and Jan. 1, 1999

1998 certified gate cu. yds. (tons)	2,089,000	(633,000)
1999 certified gate cu. yds. (tons)	1,384,000	(419,000)

Audits and Inspections	
Solid Waste Mgt. Fees paid in 1998	\$174,875
Last audited by Illinois EPA	12-2-97
Facility inspected by	Illinois EPA, Champaign Regional Office

Contacts

Owner Operator Streator Area Landfill Inc.*

Streator Area Landfill Inc. 211 Coalville Road 211 Coalville Road Streator, Ill. 61364 Streator, Ill. 61364 **2** 815-672-0097 **2** 815-672-0097

^{*}A subsidiary of Allied Waste Industries Inc., 15880 N. Greenway Hayden Loop, Suite 100, Scottsdale, Ariz. 85260 602-423-2946. Regional office 3837 W. 127th St., Alsip, Ill. 60803 708-824-3060

			County	Coles		
			Municipality	Charleston		
			Location	North Loxa Road		
			Location 2	217-235-0240		
		Hou	rs of operation	N/A		
		W	astes accepted	Municipal, nonhaza	ardous special	
			Tipping fee	N/A		
			Owner	Western Lion Ltd.		
			Operator	Western Lion Ltd.		
acility	y Facts					
			cation number	0298050006		
		esign capacity, ai		N/A		
	Tota	al permitted land		45		
		Permitted dispo		26		
	Highest	permitted elevat		N/A		
		Leachate monit		N/A		
		Groundwater mo		4 N		
	3 7		lection system	None		
Years remaining, estimated by landfill						
Vactos	Date/ye	ear to open C dat	e/year to close	0 1979 - 1-20-96		
Vastes	Date/yes Received: 19		e/year to close	1979 - 1-20-96 OUT OF	STATE WASTES	
	Date/yes	ear to open C dat	e/year to close	1979 - 1-20-96	STATE WASTES tons	% of total
996	Date/yes Received: 19	ear to open C dat 96, 1997, 1998 L WASTES ACC	e/year to close	1979 - 1-20-96 OUT OF		
996 997	Date/yes Received: 19 TOTAl gate cu. yds 1,575 0	ear to open C date 96, 1997, 1998 L WASTES ACCI tons 477 0	EPTED tons/day 24 0	1979 - 1-20-96 OUT OF gate cu/yds. 0 0	tons 0 0	% of total 0 0
996 997 998	Date/yes Received: 19 TOTAl gate cu. yds 1,575 0 0	ear to open C date 96, 1997, 1998 L WASTES ACC tons 477 0 0	EPTED tons/day 24 0 0	1979 - 1-20-96 OUT OF gate cu/yds.	tons 0	% of total
996 997 998 997 Stat	Received: 19 TOTAL gate cu. yds 1,575 0 0 te of Origin: N/A	96, 1997, 1998 L WASTES ACC tons 477 0 1998 State of C	EPTED tons/day 24 0 0 Origin: N/A	1979 - 1-20-96 OUT OF gate cu/yds. 0 0 0	tons 0 0	% of total 0 0
996 997 998 997 Stat	Received: 19 TOTAL gate cu. yds 1,575 0 0 te of Origin: N/A ning Capacities	ear to open C date 96, 1997, 1998 L WASTES ACC tons 477 0 0	EPTED tons/day 24 0 0 origin: N/A 3, and Jan. 1, 1	1979 - 1-20-96 OUT OF gate cu/yds. 0 0 0	tons 0 0	% of total 0 0
996 997 998 997 Stat	Pate/yes Received: 19 TOTAL gate cu. yds 1,575 0 0 te of Origin: N/A ning Capacities	ear to open C date 96, 1997, 1998 L WASTES ACC tons 477 0 1998 State of C s: Jan. 1, 1998	e/year to close EPTED tons/day 24 0 0 origin: N/A , and Jan. 1, 1 cu. yds. (tons)	1979 - 1-20-96 OUT OF gate cu/yds. 0 0 0	tons 0 0 0 0	% of total 0 0 0
996 997 998 997 Star Remain	Pate/yes Received: 19 TOTAL gate cu. yds 1,575 0 0 te of Origin: N/A ning Capacities	ear to open C date 96, 1997, 1998 L WASTES ACC tons 477 0 0 1998 State of C s: Jan. 1, 1998 998 certified gate	e/year to close EPTED tons/day 24 0 0 origin: N/A , and Jan. 1, 1 cu. yds. (tons)	1979 - 1-20-96 OUT OF gate cu/yds. 0 0 0	tons 0 0 0 0	% of total 0 0 0 (0)
996 997 998 997 Star Remain	Pate/yes Received: 19 TOTAL gate cu. yds 1,575 0 0 te of Origin: N/A ning Capacities 19 and Inspections	ear to open C date 96, 1997, 1998 L WASTES ACC tons 477 0 0 1998 State of C s: Jan. 1, 1998 998 certified gate	tons/day 24 0 0 Origin: N/A 3, and Jan. 1, 1 cu. yds. (tons) cu. yds. (tons)	1979 - 1-20-96 OUT OF gate cu/yds. 0 0 0	tons 0 0 0 0	% of total 0 0 0 (0)
996 997 998 997 Star Remain	Pate/yes Received: 19 TOTAL gate cu. yds 1,575 0 0 te of Origin: N/A ning Capacities 19 and Inspections	ear to open C date 96, 1997, 1998 L WASTES ACC tons 477 0 1998 State of C s: Jan. 1, 1998 998 certified gate 999 certified gate	tons/day 24 0 0 Origin: N/A 3, and Jan. 1, 1 cu. yds. (tons) cu. yds. (tons)	0UT OF gate cu/yds. 0 0 0 9999	tons 0 0 0 0	% of total 0 0 0 (0)
996 997 998 997 Star Remain	Pate/yes Received: 19 TOTAL gate cu. yds 1,575 0 0 te of Origin: N/A ning Capacities 19 and Inspections	ear to open C date 96, 1997, 1998 L WASTES ACC tons 477 0 1998 State of C s: Jan. 1, 1998 998 certified gate 999 certified gate dd Waste Mgt. Fee Last audited	tons/day 24 0 0 0 0 0 0 0 0 0 0 0 0 0	OUT OF gate cu/yds. 0 0 9999	tons 0 0 0 0	% of total 0 0 0 (0) (0)
996 997 998 997 Star Remain	Pate/yes Received: 19 TOTAL gate cu. yds 1,575 0 0 te of Origin: N/A ning Capacities 19 and Inspections	ear to open C date 96, 1997, 1998 L WASTES ACC tons 477 0 1998 State of C s: Jan. 1, 1998 998 certified gate 999 certified gate dd Waste Mgt. Fee Last audited	tons/day 24 0 0 0rigin: N/A 3, and Jan. 1, 1 cu. yds. (tons) cu. yds. (tons) es paid in 1998 by Illinois EPA	OUT OF gate cu/yds. 0 0 9999	tons 0 0 0 0 0 0	% of total 0 0 0 (0) (0)
996 997 998 997 Star Remain	Pate/yes Received: 19 TOTAl gate cu. yds 1,575 0 0 te of Origin: N/A ning Capacities and Inspections Soli	ear to open C date 96, 1997, 1998 L WASTES ACC tons 477 0 1998 State of C s: Jan. 1, 1998 998 certified gate 999 certified gate dd Waste Mgt. Fee Last audited	tons/day 24 0 0 0rigin: N/A 3, and Jan. 1, 1 cu. yds. (tons) cu. yds. (tons) es paid in 1998 by Illinois EPA	OUT OF gate cu/yds. 0 0 9999	tons 0 0 0 0 0 0	% of total 0 0 0 (0) (0)
996 997 998 997 Stat Remain	Pate/yes Received: 19 TOTAl gate cu. yds 1,575 0 0 te of Origin: N/A ning Capacities and Inspections Soli	ear to open C date 96, 1997, 1998 L WASTES ACC tons 477 0 1998 State of C s: Jan. 1, 1998 998 certified gate 999 certified gate dd Waste Mgt. Fee Last audited	tons/day 24 0 0 0rigin: N/A 3, and Jan. 1, 1 cu. yds. (tons) cu. yds. (tons) es paid in 1998 by Illinois EPA	OUT OF gate cu/yds. 0 0 9999	tons 0 0 0 0 0 0	% of total 0 0 0 (0) (0)
996 997 998 997 Star Remain	Received: 19 TOTAI gate cu. yds 1,575 0 te of Origin: N/A ning Capacities and Inspections Soli	ear to open C date 96, 1997, 1998 L WASTES ACC tons 477 0 1998 State of C s: Jan. 1, 1998 998 certified gate 999 certified gate dd Waste Mgt. Fee Last audited	tons/day 24 0 0 0rigin: N/A 3, and Jan. 1, 1 cu. yds. (tons) cu. yds. (tons) es paid in 1998 by Illinois EPA	OUT OF gate cu/yds. 0 0 0 0 1999 \$0 12-6-94 Illinois EPA, Cham	tons 0 0 0 0 0 0	% of total 0 0 0 (0) (0)
996 997 998 997 Star Remain	Pate/yes Received: 19 TOTAl gate cu. yds 1,575 0 0 te of Origin: N/A ning Capacities and Inspections Soli	ear to open C date 96, 1997, 1998 L WASTES ACC tons 477 0 1998 State of C s: Jan. 1, 1998 998 certified gate 999 certified gate dd Waste Mgt. Fee Last audited	tons/day 24 0 0 0rigin: N/A 3, and Jan. 1, 1 cu. yds. (tons) cu. yds. (tons) es paid in 1998 by Illinois EPA	OUT OF gate cu/yds. 0 0 0 999 \$0 12-6-94 Illinois EPA, Cham Operator Western Lion Ltd.	tons 0 0 0 0 0 0	% of total 0 0 0 (0) (0)
996 997 998 997 Star Remain Audits a	Received: 19 TOTAI gate cu. yds 1,575 0 te of Origin: N/A ning Capacities and Inspections Soli	ear to open C date 96, 1997, 1998 L WASTES ACC tons 477 0 1998 State of C s: Jan. 1, 1998 998 certified gate 999 certified gate dd Waste Mgt. Fee Last audited	tons/day 24 0 0 0rigin: N/A 3, and Jan. 1, 1 cu. yds. (tons) cu. yds. (tons) es paid in 1998 by Illinois EPA	OUT OF gate cu/yds. 0 0 0 0 1999 \$0 12-6-94 Illinois EPA, Cham	tons 0 0 0 0 0 0 paign Regional Offi	% of total 0 0 0 (0) (0)

American Disposal Services of Bloomington Transfer Stn.*

County	McLean
Municipality	Bloomington
Location	Rural Route 9 West
Location 🖀	309-828-4214
Hours of operation	Mon Fri.: 7:30 a.m 3:30 p.m.; Sat.: 7:30 a.m 11:30 p.m.
Wastes accepted	Municipal, recyclables, medical waste
Tipping fee	\$8.60/cu. yd.
Owner	American Disposal Services of Illinois Inc.**
Operator	American Disposal Services of Illinois Inc.

^{*}Formerly Bloomington Transfer Station; name change effective December 1997.

Facility Facts

Identification number	1138040002
Opened, year	1978
Facility acreage	7

Wastes Received: 1996, 1997, 1998

	Tons per year	Tons per day (average)
1996	117,450	452
1997	107,198	412
1998	124,373	478

Inspections

Facility inspected by Illinois EPA, Champaign Regional Office

Contacts

Owner

Operator

American Disposal Services of Illinois Inc.**

3837 W. 137th St. Alsip, Ill. 60803

American Disposal Services of Illinois Inc.

Rural Route #3, Box 145 Bloomington, Ill. 61704 309-828-4214

^{**}Permit transferred from John Sexton Contractors Co.; approval effective December 1997.

Bloomington	Bulk	Transfer	Station	(new)

County	McLean
Municipality	Bloomington
Location	401 S. East St.
Location 🖀	309-823-4220
Hours of operation	Mon Fri.: 7 a.m 3 p.m.
Wastes accepted	White goods, scrap metal, furniture and C & D debris
Tipping fee	\$0
Owner	City of Bloomington, Public Services
Operator	City of Bloomington, Public Services

Facility Facts

Identification number	1130200073
Opened, year	1997*
Facility acreage	<1

^{*}Permit to operate granted Jan. 13, 1997.

Wastes Received: 1996, 1997, 1998

	Tons per year	Tons per day (average)
1996	N/A	N/A
1997	N/A	N/A
1998	N/A	N/A

Inspections

Facility inspected by Illinois EPA, Champaign Regional Office

Contacts

Owner

City of Bloomington, Public Services 109 E. Olive St., P.O. Box 3157 Bloomington, Ill. 61701 309-823-4220

Operator

City of Bloomington, Public Services 109 E. Olive St., P.O. Box 3157 Bloomington, Ill. 61701 309-823-4220

Monticello Transfer Station

County	Piatt
Municipality	Monticello
Location	Allerton Road near William Street (at Monticello Landfill)
Location 🕿	N/A
Hours of operation	Limited*
Wastes accepted	Municipal
Tipping fee	\$0
Owner	City of Monticello
Operator	City of Monticello

^{*}Open one week each year for clean-up days.

Facility Facts

Identification number	1478040003
Opened, year	1984
Facility acreage	1.8

Wastes Received: 1996, 1997, 1998

	Tons per year	Tons per day (average)
1996	1,320	N/A
1997	1,320	N/A
1998	1,320	N/A

Inspections

Facility inspected by Illinois EPA, Champaign Regional Office

Contacts

Owner

City of Monticello 210 N. Hamilton, P.O. Box 437 Monticello, Ill. 61856 217-762-2583

Operator

City of Monticello 210 N. Hamilton, P.O. Box 437 Monticello, Ill. 61856 217-762-2583

Paris Transfer Station		
County	Edgar	
Municipality	Paris	
Location	2 miles west on Springfield Road	
Location 🖀	N/A	
Hours of operation	Mon Fri.: 9 a.m 4 p.m.	
Wastes accepted	Municipal	
Tipping fee	\$28/ton	
Owner	City of Paris	
Operator	Ingrum Waste Disposal	

Facility Facts	
Identification n	umber 0458080003
Opened	d, year 1979
Facility a	creage N/A

Wastes Received: 1996, 1997, 1998		
	Tons per year	Tons per day (average)
1996	11,745	45
1997	11,745	45
1998	12,500	46

Inspections

Facility inspected by Illinois EPA, Champaign Regional Office

Owner	Operator	
City of Paris	Ingrum Waste Disposal	
City Building	501 Grandview Ave.	
Paris, Ill. 61944	Paris, Ill. 61944	
2 17-465-7601	2 17-465-3335	

Shelbyville Disposal Service Transfer Station		
Coun	ntv Shelby	

County	Shelby
Municipality	Shelbyville
Location	West Route 16
Location 2	217-744-5625
Hours of operation	Mon Fri.: 5:30 a.m 3 p.m.; Sat.: 5:30 a.m noon
Wastes accepted	Municipal
Tipping fee	N/A
Owner	Shelbyville Disposal Service Inc.
Operator	Shelbyville Disposal Service Inc.

Facility Facts Identification number 1738170003 Opened, year 1984 Facility acreage 1

Wastes Received: 1996, 1997, 1998		
	Tons per year	Tons per day (average)
1996	3,915	15
1997	4,605	15
1998	4,605	15

Inspections

Facility inspected by Illinois EPA, Champaign Regional Office

Contacts

Owner

Shelbyville Disposal Service Inc. West Route 16, P.O. Box 143 Shelbyville, Ill. 62565

217-774-5625

Operator

Shelbyville Disposal Service Inc. West Route 16, P.O. Box 143 Shelbyville, Ill. 62565

217-774-5625

Waste	Transfer	· & Material	Recovery	Facility
				,

County	Champaign
Municipality	Champaign
Location	10 E. St. Mary's Road
Location 🖀	217-333-2780
Hours of operation	Mon Fri.: 7 a.m 3:30 p.m.
Wastes accepted	Recyclables & waste from University only
Tipping fee	N/A
Owner	University of Illinois; Physical Plant Service Bldg.
Operator University of Illinois; Waste Transfer & MRF	

Facility Facts

Identification number	0190105219
Opened, year	1996*
Facility acreage	2.24

^{*}Permitted to operate 6-20-96.

Wastes Received: 1996, 1997, 1998

	Tons per year	Tons per day (average)
1996	7,800 (projected)	30
1997	7,800 (projected)	30
1998	9,300	37

Inspections

Facility inspected by Illinois EPA, Champaign Regional Office

Contacts

Owner

 $\label{thm:continuous} \mbox{University of Illinois; Physical Plant Service Bldg.}$

1501 S. Oak St. Champaign, Ill. 61820

217-333-2500

Operator

University of Illinois; Waste Transfer & MRF

10 E. St. Mary's Road Champaign, Ill. 61820 **2** 217-333-2780

Brickyard	Disposal	&	Recycling	Compost Facility	
-----------	----------	---	-----------	-------------------------	--

County	Vermilion
Municipality	Danville
Location	601 E. Brickyard Road
Location 2	217-431-3242
Hours of operation	N/A
Wastes Accepted	Grass, Leaves, Brush
Owner	Brickyard Disposal & Recycling Inc.
Operator	City of Danville

Facility Facts		
	Identification number	1838040029
	Date/Year Open - Date/Year Closed	6-1-90 -
	Permit Expires	7-01-01
	Facility Inspected By	Vermilion County Health Dept. & Illinois EPA, Champaign
		Regional Office

Landscape Waste Received (cu. yds): 1997 & 1998				
Grass Leaves Brush				
	cu. yds.	cu. yds.	cu. yds.	
1997	3,327	1,981	3,833	
1998	3,717	1,861	3,248	

Total Landscape Waste Received (tons): 1997 & 1998

 1997 tons per year
 2,302

 1998 tons per year
 2,346

1998 Amounts Used/Sold (cubic yards)		
	Composted	Chipped/Shredded
Land Reclamation	0	0
Daily Landfill Cover	0	0
Final Landfill Cover	0	0
Landscaping	603	0
Land Application at Agronomic Rates	0	0
Other	0	0
TOTAL	603	0

Contacts

Owner Operator

Brickyard Disposal & Recycling Inc.

601 E. Brickyard Road, Box 985

17 W. Main

Danville, Ill. 61834-3242

Danville, Ill. 61832

☎ 217-442-8139 **☎** N/A

Coles County Landfill Compost Facility			
County	Coles		
Municipality	Charleston		
Location	West Route 316		
Location 🖀	217-345-7414		
Hours of operation	N/A		
Wastes Accepted	Grass, Leaves, Brush		
Owner	Allied Waste Industries Inc.		
Operator	Allied Waste Industries Inc		

Facility Facts		
	Identification number	0298050007
	Date/Year Open - Date/Year Closed	8-25-89 -
	Permit Expires	10-31-02
	Facility Inspected By	Illinois EPA, Champaign Regional Office

Landscap	Landscape Waste Received (cu. yds): 1997 & 1998				
	Grass Leaves Brush				
	cu. yds.	cu. yds.	cu. yds.		
1997	6	618	6,627.44		
1998	20	527	7,394		

Total Landscape Waste Received (tons): 1997 & 1998		
1997 tons per year	1,357	
1998 tons per year	1,222	

1998 Amounts Used/Sold (cubic yards)		
	Composted	Chipped/Shredded
Land Reclamation	N/A	N/A
Daily Landfill Cover	N/A	N/A
Final Landfill Cover	N/A	N/A
Landscaping	N/A	N/A
Land Application at Agronomic Rates	N/A	N/A
Other	N/A	N/A
TOTAL	N/A	N/A

Contacts Owner Operator Allied Waste Industries Inc. West Route 316, Box 137 Charleston, Ill. 61920 Charleston, Ill. 61920

217-345-7414

217-345-7414

County	Champaign
Municipality	Urbana
Location	706 S. Glover
Location 2	217-384-2393
Hours of operation	N/A
Wastes Accepted	Grass, Leaves, Brush
Owner	City of Urbana, Public Works
Operator	Landscape Recycling Center

Facility Facts

racine, races	
Identification number	0191050019
Date/Year Open - Date/Year Closed	6-22-90 -
Permit Expires	Permit Renewal Expected
Facility Inspected By	Illinois EPA, Champaign Regional Office

Landscape Waste Received (cu. yds): 1997 & 1998			
Grass		Leaves	Brush cu. yds.
cu. yds.	cu. yds.		
1997	700	27,243	2,766
1998	654	30.554	2.989

Other 50% of incoming compacted mix was converted to cubic yards at a 5:1 ratio for leaves & mixed material and 2:1conversion for grass.

Total Landscape Waste Received (tons): 1997 & 1998

1997 tons per year	8,329	
1998 tons per year	9,649	

1998 Amounts Used/Sold (cubic yards)		
	Composted	Chipped/Shredded
Land Reclamation	0	0
Daily Landfill Cover	0	0
Final Landfill Cover	800	600
Landscaping	863	2,439
Land Application at Agronomic Rates	0	0
Other	0	0
TOTAL	1,663	3,039

Contacts

Owner	Operator

City of Urbana, Public Works
706 S. Glover
Urbana, Ill. 61801

217-384-2393

Landscape Recycling Center 1210 E. University Urbana, Ill. 61801

217-384-2393

Macon County Composting Facility		
County	Macon	
Municipality	Decatur	
Location	S. Bearsdale Road	
Location 🖀	N/A	
Hours of operation	Mon Fri. 7:30 a.m 4:30 p.m.; Sat.: 8 a.m noon	
Wastes Accepted	Grass, Leaves, Brush, Logs, Stumps	
Owner	Edward Larry Garver Jr.	
Operator	Romer Brothers	

Facility Facts		
	Identification number	1150150066
	Date/Year Open - Date/Year Closed	6-15-90 -
	Permit Expires	2-1-03
	Facility Inspected By	Macon County Solid Waste Mgt. Dept. & Illinois EPA,
		Champaign Regional Office

Landsca	pe Waste Received (cu. yds): 1997	8 1998	
	Grass	Leaves	Brush
	cu. yds.	cu. yds.	cu. yds.
1997	393	4,045	26
1998	6,000	7,000	9,000

Total Landscape Waste Received (tons): 1997 & 1998	
1997 tons per year	1,170
1998 tons per year	5,100

1998 Amounts Used/Sold (cubic yards)		
	Composted	Chipped/Shredded
Land Reclamation	0	0
Daily Landfill Cover	0	0
Final Landfill Cover	0	0
Landscaping	3,000	8,900
Land Application at Agronomic Rates	0	0
Other	0	0
TOTAL	3.000	8,900

Contacts Owner Edward Larry Garver Jr. Rural Route 3, Box 168 Decatur, Ill. 62526 N/A N/A Operator Romer Brothers Rural Route 1, Box 147 Decatur, Ill. 62526

County	Macon	
Municipality	Decatur	
Location	Bear & Hill Road	
Location 🖀	217-963-2976	
Hours of operation	Mon Fri. 8 a.m 3 p.m.; Sat.: 8 a.m 1:30 p.m.	
Wastes Accepted	Landscape waste	
Owner	ner Macon County Landfill Corp.	
Operator	Macon County Landfill Corp.	

Facility Facts		
	Identification number	1158040008
	Date/Year Open - Date/Year Closed	3-26-90 -
	Permit Expires	3-26-03
	Facility Inspected By	Macon County Solid Waste Mgt. Dept. & Illinois EPA,

Landscape Waste Received (cu. yds): 1997 & 1998				
	Grass	Leaves	Brush	
	cu. yds.	cu. yds.	cu. yds.	
1997	N/A	N/A	N/A	
1998	N/A	N/A	N/A	

Amount of each component was unavailable; Weighed in bulk.

Total Landscape Waste Received (tons): 1997 & 1998

1997 tons per year	4,151
1998 tons per year	3,814

Champaign Regional Office

1998 Amounts Used/Sold (cubic yards)		
	Composted	Chipped/Shredded
Land Reclamation	0	0
Daily Landfill Cover	11,608	0
Final Landfill Cover	2,509	0
Landscaping	0	0
Land Application at Agronomic Rates	0	0
Other	0	0
TOTAL	14,117	0

Contacts

Owner Operator

Macon County Landfill Corp.

Rural Route 8, Box 115-Hill Road

Decatur, Ill. 62522

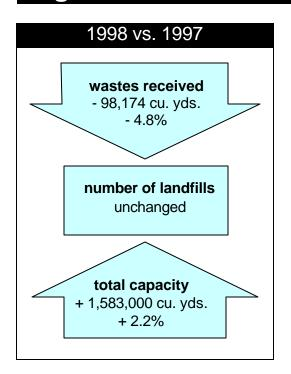
Macon County Landfill Corp.

Rural Route 8, Box 115-Hill Road

Decatur, Ill. 62522

217-963-2976 217-963-2976 217-963-2976 217-963-2976 217-963-2976 217-963-2976 217-963-2976 217-963-2976 217-963-2976 217-963-2976

Landfills Transfer Stations Compost Facilities

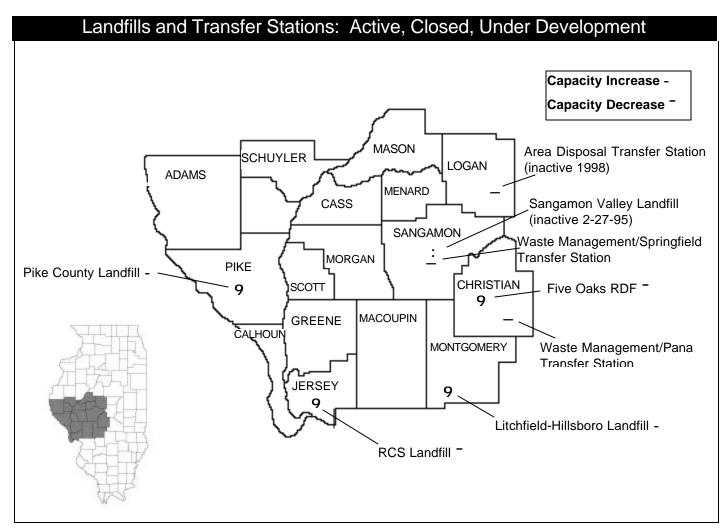


ASTES LANDFILLED IN REGION FIVE DURING 1998 amounted to only 4.3 percent of the state's total. Only Region Seven in Southern Illinois, with 4.0 percent of the state's total, was lower.

Region Five's four active landfills accepted less than two million gate cubic yards of wastes during 1998. This volume decreased 1997's total wastes landfilled by 4.8 percent, or just less than 100,000 gate cubic yards.

Landfill life exceeds statewide average

As a region, West Central Illinois has the second most landfill life remaining; (37.5 years); tied for first place is Region 1 (Northwestern Illinois) and Region 3 (Peoria/Quad Cities) with 38.5 each. On the low end, Metropolitan East St. Louis (Region 6) and Chicago Metropolitan Area (Region 2) have 7.9 and 6.8 years remaining respectively.



Court-ordered closed landfill distorts capacity figures

As of Jan. 1, 1999, the region's landfills reported a total capacity of 72.3 million gate cubic yards, a 2.2 percent increase from the year before. However, about a quarter of this capacity has been frozen since Sangamon Valley Landfill, in Springfield, was closed by court order on Feb. 27, 1995. Nevertheless, the facility continues to report having 18.9 million gate cubic yards of certified capacity.

The facility is not formally closed and is regarded as inactive. It could re-open, providing it successfully completes a number of remedies that would satisfy the court. But until then, its capacity, which is 14th highest of 56 landfills reporting available space, remains inaccessible.

On the positive side, Five Oaks Recycling and Disposal Facility, Taylorville, ranked fifth in the state in available capacity. Five Oaks, along with 28th place Pike County Landfill, in Baylis, and Litchfield-Hillsboro Landfill (29th) have the potential to provide Region Five more than 40 years of landfill capacity.

Three counties have delegation agreements

The Illinois EPA has delegated inspection authority to the Christian County Solid Waste Management Department, Montgomery County Health Department and Sangamon County Department of Public Health.

Delegation agreements authorize these agencies to conduct many of the duties that would otherwise have to be performed by the Illinois EPA field office: investigating and enforcing suspected violations of land pollution laws and reports of open dumping, and inspecting landfills, transfer stations and compost facilities permitted through the Agency's Bureau of Land. (Inspections also include industrial landfills, or monofills, and landfills that closed prior to 1996; these facilities are not included in this report.)

Counties	17
Area (square miles)	9,408
Population (est.)	560,890
Landfill life expectancy	
Years remaining	37.5 -
Landfills	
Active in 1998	4
Inactive since 1995	1
Open past 2001	5
Transfer Stations	
Active in 1998	2
Compost facilities	
Active in 1998	3

Total remaining capacity (from table below) divided by total wastes accepted. Tells how long the region may be served by local landfills at current disposal rates, barring capacity adjustments, until capacity is depleted.

Landfills: Wastes Accepted 1998; Remaining Capacities Jan. 1, 1999								
			Was	tes	Capa	city	Disp. Area	Close
	Municipality	County	Cu. Yds.	Rank ¹	Cu. Yds.	Rank ²	Acres	Year
Five Oaks RDF -	Taylorville	Christian	1,107,761	11	36,029,000	5	175	2031
Litchfield-Hillsboro Landfill -	Litchfield	Montgomery	439,899	27	7,173,000	28	62	2014
Pike County Landfill -	Baylis	Pike	305,745	34	6,787,000	29	69	2021
RCS Landfill	Jerseyville	Jersey	76,568	52	3,422,000	34	24	2043
NACTIVE Sangamon Valley LF 3	Springfield	Sangamon	0	N/A	18,928,000	14	95	2036
Totals			1,929,973		72,339,000			

Three landfills accepted out-of-state wastes during 1998 totaling 70,069 cubic yards, or 4% of the region's total.

¹ Standing among 58 landfills that accepted wastes during 1998.

² Standing among 56 landfills that reported capacity as of Jan. 1, 1999.

³ Court order issued Feb. 27, 1995, prohibits facility from taking wastes; facility continues to report available capacity.

Questions and Complaints

Illinois EPA Region Five field office personnel investigate reports of suspected illegal waste disposal, and inspect the region's landfills, transfer stations and compost facilities, except in **Christian, Montgomery and Sangamon counties**, where joint responsibility has been delegated to local authorities.

Questions or complaints concerning pollution control facilities, open dumping or other incidents should be directed to the office having jurisdiction over the site:

Illinois EPA 4500 S. Sixth St. Springfield, III. 62706 Phone: 217-786-6892 Fax: 217-786-6357

Christian County Solid Waste Management Department 305 S. Webster Taylorville, III. 62568

Phone: 217-287-2334 Fax: 217-287-7755

Montgomery County Health Dept.

Box 128

Hillsboro, III. 62049 Phone: 217-532-2241 Fax: 217-532-2241

Sangamon County Department of

Public Health

2501 N. Dirksen Parkway Springfield, Ill. 62702 Phone: 217-535-3100

Fax: 217-535-3104

Christian and Montgomery counties each have an active landfill, whereas Sangamon County's sole landfill is currently inactive.

Christian and Sangamon counties each have an active transfer station; Montgomery County does not. Of the three, only Sangamon County has compost facilities.

Transfer station's activity reflects loss of landfill

Only one of Region Five's transfer stations reported accepting municipal waste during 1998, an amount equivalent to about less than one percent of the wastes landfilled in the region.

Although in 1997, nearly 95 percent of these transfers took place at Waste Management's facility in Springfield reflecting the inability of Sangamon Valley Landfill to take Springfield's wastes; this facility did not voluntarily report in 1998; so this total does not reflect the transference of waste accurately in the region.

Transfer Stations: Wastes Handled 1998				
	Municipality	County	Tons	
Area Disposal	Lincoln	Logan	0	
Waste Mgt./Pana	Pana	Christian	6,684	
Waste Mgt./Springfield	Springfield	Sangamon	N/A	
Total			6,684	

Compost facilities

More than 7,700 tons of landscape wastes (an amount less than one percent of regional wastes landfilled) were processed through the three facilities that were active in Region Five in 1998.

Compost Facilities: Wastes Accepted 1998				
	Municipality	County	Tons	
Dirksen Parkway Compost	Springfield	Sangamon	11	
Quincy Compost Facility	Quincy	Adams	3,230	
Sangamon One	Springfield	Sangamon	4,500	
Total			7,741	

Recycling rates range from one to 28 percent

The Illinois EPA encourages but does not regulate recycling, and is not obligated to collect and report recycling data; it does, however, as a public service, seek this information from county recycling coordinators.

.

Region Five: West Central Illinois

Only five recycling coordinators (out of 17 counties) in Region Five provided data for 1998. Recycling rates in these five counties — Christian, Logan, Montgomery, Morgan, and Sangamon — ranged from 4 percent to a high of 29 percent, yielding an average 23 percent for 1998's recycling efforts.

The multi-year average for the full region, which includes recycling data reaching back to 1992, is 26 percent. —

Municipal Wastes Recycled						
County	Estimated Population as of 7-1-98	Waste Ge Tons	Waste Tons	Recycled Percent		
Adams	67,851	69,573	6	18,274	26	
Brown ¹	6,345	2,965	2.7	90	3	
Calhoun	4,960	2,879	3.2	36	1	
Cass ¹	13,223	7,245	3	117	2	
Christian	34,608	30,360	4.8	9,399	24	
Greene	15,639	11,572	4.1	634	6	
Jersey	19,355	19,355	5	1,009	5	
Logan ^{1&2}	31,317	22,998	4	4,140	18	
Macoupin	49,214	18,307	2.1	1,338	7	
Mason ¹	16,885	9,193	3	242	3	
Menard	12,345	6,485	3.2	103	2	
Montgomery	30,992	17,436	3.1	2,977	17	
Morgan	36,056	28,295	4.3	6,547	23	
Pike ¹	17,287	9,709	3.1	293	3	
Sangamon ¹	191,597	116,047	3.3	55,193	32	
Schuyler ¹	7,625	4,217	3.1	112	3	
Scott ¹	5,591	3,192	3.1	85	3	
Totals	560,890	379,828	3.7	100,589	26% ³	

¹ Has residential recycling ordinance.

Municipal Waste Management Plans

The Solid Waste Planning and Recycling Act required all Illinois counties and the city of Chicago to develop, adopt and implement 20-year municipal waste management plans.

Plans include programs and recommendations to achieve solid waste management goals, which typically include waste reduction, recycling, incineration and landfilling as program options.

The law requires each plan to include a program designed to recycle 15 percent of municipal wastes by the end of the third year of the program and 25 percent of municipal wastes by the end of the fifth year, depending upon the availability of markets.

Every five years each plan must identify changes in planning areas, evaluate progress in plan implementation and, if necessary, revise plan recommendations and goals. The county also has the option of updating its solid waste generation rate. The plan is then submitted to the Illinois EPA for review and comment.

A five year plan update has been adopted by Sangamon County.

Questions concerning these plans and their availability should be directed to the appropriate local administrators listed in Appendix K.

Details concerning Region Five landfills, transfer stations, and compost facilities follow on pages R5.6 through R5.16.

² Has commercial recycling ordinance.

³ Regional average.

Five Oaks Recyclin	g and Disposal Facility
--------------------	-------------------------

County	Christian			
Municipality	Taylorville			
Location	890 E. 1500 North Road			
Location 🖀	217-824-3942			
Hours of operation	n MonFri.: 7 a.m 3 p.m.; Sat.: 7 a.m 11 a.m.			
Wastes accepted	Municipal, nonhazardous special, liquids for solidification			
Tipping fee	\$20 per ton			
Owner	Waste Management of Illinois Inc.*			
Operator	Waste Management of Illinois Inc.			

^{*}A subsidiary of USA Waste Services Inc./Waste Management Inc. Midwest

Facility Facts	
Identification number	0218160006
Design capacity, airspace cu.yds.	N/A
Total permitted landfill area, acres	213
Permitted disposal area, acres	175
Highest permitted elevation, feet (msl)	685
Leachate monitoring stations	2
Groundwater monitoring wells	17
Methane collection system	Active extraction with flares
Years remaining, estimated by landfill	32
Date/year to open C date/year to close	12-31-78 - 2031

Wastes Received: 1996, 1997, 1998

	TOTAL WASTES ACCEPTED		TED	OUT OF STATE WASTES ACCEPTED		
	gate cu. yds	tons	tons/day	gate cu/yds.	tons	% of total
1996	1,210,315	366,762	1,411	2,332	707	<1
1997	1,291,385	391,329	1,505	588	178	<1
1998	1,107,761	335,758	1,291	6,618	2,005	1
1997 Sta	te of Origin: Indiana	a, Iowa, Kentucky	1998 State of O	rigin: Iowa, Missouri		

Remaining Capacities: Jan. 1, 1998, and Jan. 1, 1999

1998 certified gate cu. yds. (tons)	43,847,000	(13,287,000)	
1999 certified gate cu. yds. (tons)	36,029,000	(10,918,000)	

Audits and Inspections	
Solid Waste Mgt. Fees paid in 1998	\$224,333
Last audited by Illinois EPA	7-15-97
Facility inspected by	Christian County Solid Waste Management Department & Ill.
	EPA, Springfield Reg. Office

Contacts

Owner Operator

Waste Management of Illinois Inc.*Waste Management of Illinois Inc.890 E. 1500 N. Road890 E. 1500 N. RoadTaylorville, Ill. 62568Taylorville, Ill. 62568☎ 217-824-3942☎ 217-824-3942

^{*}A subsidiary of USA Waste Services Inc./Waste Management Inc. Midwest, 1001 Fannin, Suite 4000, Houston, Tex. 77002 * 713-512-6200

Litchfield-Hillsboro Landfill **County** Montgomery Municipality Litchfield Location Route 16 East **Location** 217-324-2811 Hours of operation Mon.-Fri.: 7 a.m. - 4 p.m. Wastes accepted Municipal, nonhazardous special Tipping fee \$18.34 per ton Litchfield-Hillsboro Landfill Owner Operator Litchfield-Hillsboro Landfill *A subsidiary of Liberty Waste Services Ltd.

Facility Facts	
Identification number	1358150007
Design capacity, airspace cu.yds.	N/A
Total permitted landfill area, acres	148
Permitted disposal area, acres	62
Highest permitted elevation, feet (msl)	723
Leachate monitoring stations	3
Groundwater monitoring wells	13
Methane collection system	None
Years remaining, estimated by landfill	16
Date/year to open C date/year to close	1976 - 2014

Wastes Received: 1996, 1997, 1998

	TOTAL	TOTAL WASTES ACCEPTED			OUT OF STATE WASTES ACCEPTED		
	gate cu. yds	tons	tons/day	gate cu/yds.	tons	% of total	
1996	316,000	95,758	368	23,320	7,067	7	
1997	390,790	118,421	455	28,194	8,544	7	
1998	439,899	133,303	513	21,997	6,666	5	

1997 State of Origin: Missou	Π.	1998	s State	oi Origin:	IOW	a, Missouri
Domoining Consoition	Ion	1	1000	and Ia	. 1	1000

Remaining Capacities. Jan. 1, 1996, and Jan. 1, 1999						
1998 certified gate cu. vds. (tons)	6,274,000	(1,901,00				

1998 certified gate cu. yds. (tons)	6,274,000	(1,901,000)
1999 certified gate cu. yds. (tons)	7,173,000	(2,174,000)

Audits and Inspections	
Solid Waste Mgt. Fees paid in 1998	\$109,359
Last audited by Illinois EPA	10-28-98
Facility inspected by	Montgomery County Health Department & Ill. EPA,
	Springfield Reg. Office

Contacts

Owner Operator Litchfield-Hillsboro Landfill Litchfield-Hillsboro Landfill

2782 Landfill Trail 2782 Landfill Trail Litchfield, Ill. 62056 Litchfield, Ill. 62056 **2**17-324-2811 **2**17-324-2811

^{*}A subsidiary of Liberty Waste Services Ltd., 625 Liberty Ave., Pittsburgh, Pa. 15222 * 412-562-1000

Pike County Landfill County Pike Municipality **Baylis** Location Rural Route 1 **Location** 309-676-4893 Hours of operation Mon.-Fri.: 7 a.m. - 3 p.m. Wastes accepted Municipal, nonhazardous special Tipping fee \$8.75 per cubic yard Owner Pike County Landfill Inc.* Operator Pike County Landfill Inc.

^{*}A subsidiary of Peoria Disposal Co.

Facility Facts	
Identification number	1498160001
Design capacity, airspace cu.yds.	5,200,000
Total permitted landfill area, acres	77
Permitted disposal area, acres	69
Highest permitted elevation, feet (msl)	836
Leachate monitoring stations	6
Groundwater monitoring wells	11
Methane collection system	None
Years remaining, estimated by landfill	22
Date/year to open C date/year to close	12-31-75 - 2021

	TOTAL WASTES ACCEPTED		ED	OUT OF STATE WASTES ACCEPTED		ACCEPTED_
	gate cu. yds	tons	tons/day	gate cu/yds.	tons	% of total
1996	290,771	88,112	339	27,925	8,462	10
1997	278,769	84,475	325	20,187	6,117	7
1998	305,745	92,650	356	41,454	12,562	14
1997 Sta	te of Origin: Iowa, I	Missouri, Nebraska	1998 State of C	Origin: Iowa, Missouri	i, Nebraska	

Remaining Capacities: Jan. 1, 1998, and Jan. 1, 1999

1998 certified gate cu. yds. (tons)	5,202,000	(1,576,000)	
1999 certified gate cu. yds. (tons)	6,787,000	(2,057,000)	

Audits and Inspections	
Solid Waste Mgt. Fees paid in 1998	\$103,414
Last audited by Illinois EPA	6-16-98
Facility inspected by	Illinois EPA, Springfield Regional Office

Contacts

Owner Operator

Pike County Landfill Inc.* 4700 North Sterling Avenue Peoria, Ill. 61612

2 309-676-4893 **2 3 3 3 9 -** 676-4893

Pike County Landfill Inc. 4700 N. Sterling Avenue Peoria, Ill. 61612 ☎ 309-676-4893

^{*}A subsidiary of Peoria Disposal Co., 4700 N. Sterling Ave., Peoria, Ill. 61614 * 309-676-4893

RCS Landfill County Jersey Municipality Jerseyville Location 1336 W. Crystal Lake Road Location 🖀 618-656-6912 Hours of operation Mon.-Fri.: 7 a.m. - 5 p.m. Wastes accepted Municipal, nonhazardous special Tipping fee \$24 per ton RCS Inc.* Owner Operator RCS Inc.

^{*}A subsidiary of Allied Waste Industries Inc.

Facility Facts	
Identification number	0830250012
Design capacity, airspace cu.yds.	N/A
Total permitted landfill area, acres	190
Permitted disposal area, acres	24
Highest permitted elevation, feet (msl)	662
Leachate monitoring stations	2
Groundwater monitoring wells	9
Methane collection system	None
Years remaining, estimated by landfill	45
Date/year to open C date/year to close	1-31-95 - 2043
<u> </u>	

	TOTAL WASTES ACCEPTED		OUT OF STATE WASTES ACCEPTED		ACCEPTED_	
	gate cu. yds	tons	tons/day	gate cu/yds.	tons	% of total
1996	635,072	192,446	740	423,327	128,281	67
1997	67,203	20,365	78	678	205	1
1998	76,568	23,202	89	0	0	0
1997 Sta	te of Origin: Missouri	1998 State o	of Origin: Illinois only			

Remaining Capacities: Jan. 1, 1998, and Jan. 1, 1999

1998 certified gate cu. yds. (tons)	3,891,000	(1,179,000)
1999 certified gate cu. yds. (tons)	3,422,000	(1,037,000)

Audits and Inspections	
Solid Waste Mgt. Fees paid in 1998	\$11,300
Last audited by Illinois EPA	6-16-98
Facility inspected by	Illinois EPA, Springfield Regional Office

Contacts

Owner Operator

RCS Inc.*

RCS Inc.

1336 Crystal Lake Road

Ierseyville III 62052

Ierseyville III 62052

1336 Crystal Lake Road

Jerseyville, Ill. 62052

2 618-656-6912

2 618-656-6912

3 618-656-6912

^{*}A subsidiary of Allied Waste Industries Inc., 15880 N. Greenway Hayden Loop, Suite 100, Scottsdale, Ariz. 85260 * 602-423-2946. Regional office: 13570 St. Charles Rock Road, Bridgeton, Mo. 63044 * 314-739-1919

County	Sangamon
Municipality	Springfield
Location	2565 Sandhill Road
Location 🖀	217-525-4030
Hours of operation	N/A
Wastes accepted	Municipal, nonhazardous special
Tipping fee	N/A
Owner	E.S.G. Watts Inc.
Operator	E.S.G. Watts Inc.

^{*}Court order issued 2-27-95 prohibits facility from taking waste.

Facility Facts	
Identification number	1678220037
Design capacity, airspace cu.yds.	N/A
Total permitted landfill area, acres	136
Permitted disposal area, acres	95
Highest permitted elevation, feet (msl)	667
Leachate monitoring stations	4
Groundwater monitoring wells	21
Methane collection system	Gas-to-energy
Years remaining, estimated by landfill	37
Date/year to open C date/year to close	3-12-81 - 2036*

^{*}Facility estimates remaining lifetime based on available capacity at time it ceased taking wastes.

Wastes Received: 1996, 1997, 1998

	TOTAL WASTES ACCEPTED		OUT OF STATE WASTES ACCEPTED		ACCEPTED	
	gate cu. yds	tons	tons/day	gate cu/yds.	tons	% of total
1996	0	0	0	0	0	0
1997	0	0	0	0	0	0
1998	0	0	0	0	0	0
1997 Sta	ate of Origin: N/A	1998 State of C	Origin: N/A			

Remaining Capacities: Jan. 1, 1998, and Jan. 1, 1999

1998 certified gate cu. yds. (tons)	11,542,000	(3,498,000)
1999 certified gate cu. yds. (tons)	18,928,000*	(5,736,000*)

^{*}Facility has ceased taking wastes but continues to report capacity.

Audits and Inspections

Solid Waste Mgt. Fees paid in 1998	0
Last audited by Illinois EPA	2-7-95
Facility inspected by	Sangamon County Department of Public Health & Ill. EPA,
	Springfield Reg. Office

Contacts

Owner Operator

E.S.G. Watts Inc.
8400 77th St. West

Taylor Ridge, Ill. 61284

■ 309-798-2266

E.S.G. Watts Inc.
8400 77th St. West

Taylor Ridge, Ill. 61284

■ 309-798-2266

Area Disposal	Transfer	Station
---------------	-----------------	---------

County	Logan
Municipality	Lincoln
Location	835 1575th St.
Location 🖀	217-732-9869
Hours of operation	Mon Fri.: 4 a.m 6 p.m.; Sat.: 4 a.m 2 p.m.
Wastes accepted	Municipal
Tipping fee	\$12/cu.yd.
Owner	Peoria Disposal Co.
Operator	Area Disposal Co.

Facility Facts

Identification number	1078160001
Opened, year	1982
Facility acreage	15-20

Wastes Received: 1996, 1997, 1998

	Tons per year	Tons per day (average)
1996	2,000	8
1997	2,000	8
1998	0	0

Inspections

Facility inspected by Illinois EPA, Springfield Regional Office

Operator

Contacts Owner

 Peoria Disposal Co.
 Area Disposal Co.

 4700 N. Sterling Ave.
 3 Country Club

 Peoria, Ill. 62656
 Lincoln, Ill. 62656

 ☎ 309-688-0760
 ☎ 217-735-5881

Waste Management/Pana Transfer Station

County	Christian
Municipality	Pana
Location	412 N. Garfield
Location 🖀	N/A
Hours of operation	Mon Sat.: 1 p.m 3 p.m.
Wastes accepted	Municipal
Tipping fee	\$35/ton
Owner	Waste Management of Illinois Inc.*
Operator	Waste Management of Illinois Inc.

^{*}A subsidiary of USA Waste Services Inc./Waste Management Inc. Midwest

Facility Facts

Identification number	0218100002
Opened, year	1978
Facility acreage	2

Wastes Received: 1996, 1997, 1998

	Tons per year	Tons per day (average)
1996	6,264	24
1997	6,264	24
1998	6,684	25

Inspections

Facility inspected by	Illinois EPA, Springfield Regional Office & Christian County
	Solid Waste Management Department

Contacts Owner

	-
Waste Management of Illinois Inc.*	Waste Management of Illinois Inc.
890 E. 1500 N. Road	890 E. 1500 N. Road
Taylorville, Ill. 62568	Taylorville, Ill. 62658
2 17-824-3942	2 17-824-3942

^{*}A subsidiary of USA Waste Services Inc./Waste Management Inc. Midwest, 1001 Fannin, Suite 4000, Houston, Tex. 77002 * 713-512-6200

Operator

Waste Management/Springfield Transfer Station

County	Sangamon
Municipality	Springfield
Location	3000 E. Ash St.
Location 🕿	217-523-5497
Hours of operation	Mon Sat.: 5 a.m 6 p.m.
Wastes accepted	Municipal, recyclables, landscape waste
Tipping fee	N/A
Owner	Waste Management of Illinois Inc.*
Operator	Waste Management of Illinois Inc.

^{*}A subsidiary of USA Waste Services Inc./Waste Management Inc. Midwest

Facility Facts

Identification number	1671200127
Opened, year	1980
Facility acreage	3.58

Wastes Received: 1996, 1997, 1998

	Tons per year	Tons per day (average)
1996	156,600	602
1997	182,093	700
1998	N/A	N/A

Inspections

Facility inspected by	Illinois EPA, Springfield Regional Office & Sangamon County
	Department of Public Health

Contacts

Owner	Operator

Waste Management of Illinois Inc.*Waste Management of Illinois Inc.3000 E. Ash St.3000 E. Ash St.Springfield, Ill. 62703Springfield, Ill. 62703☎ 217-523-5497☎ 217-523-5497

^{*}A subsidiary of USA Waste Services Inc./Waste Management Inc. Midwest, 1001 Fannin, Suite 4000, Houston, Tex. 77002 * 713-512-6200

Dirksen Parkway Compost Facility		
County	Sangamon	
Municipality	Springfield	
Location	2901 S. Dirksen Parkway	
Location 🖀	N/A	
Hours of operation	N/A	
Wastes Accepted	Grass, Leaves, Brush	
Owner	Secretary of State, Physical Services	
Operator	Secretary of State. Physical Services	

Facility Facts		
	Identification number	1671200110
	Date/Year Open - Date/Year Closed	6-22-90 -
	Permit Expires	1-11-04
Facility Inspected By		Sangamon County Dept. of Public Health & Illinois EPA,
		Springfield Regional Office

Landsca	Landscape Waste Received (cu. yds): 1997 & 1998		
	Grass	Leaves	Brush
	cu. yds.	cu. yds.	cu. yds.
1997	16	17	7
1998	15	18	6

Total Landscape Waste Received (tons): 1997 & 1998		
1997 tons per year	11	
1998 tons per year	11	

1998 Amounts Used/Sold (cubic yards)		
	Composted	Chipped/Shredded
Land Reclamation	0	0
Daily Landfill Cover	0	0
Final Landfill Cover	0	0
Landscaping	35	0
Land Application at Agronomic Rates	0	0
Other	0	0
TOTAL	35	0

Contacts

Owner Operator

Secretary of State, Physical Services Room 189, Howlett Building Springfield, Ill. 62756

≅ N/A

2901 S. Dirksen Parkway

Secretary of State, Physical Services

Springfield, Ill. 62702

☎ N/A

Quincy Compost Facility	
County	Adams
Municipality	Quincy
Location	730 Maine St.
Location 2	217-228-4557
Hours of operation	N/A
Wastes Accepted	Grass, Leaves, Brush
Owner	Quincy Compost Facility

Facility Facts		
	Identification number	0010650038
	Date/Year Open - Date/Year Closed	2-27-90 -
	Permit Expires	9-24-03
	Facility Inspected By	llinois EPA, Springfield Regional Office

Operator

Landscape Waste Received (cu. yds): 1997 & 1998				
	Grass	Leaves	Brush	
	cu. yds.	cu. yds.	cu. yds.	
1997	2,980	6,265	Unknown	
1998	2,850	6,965	Unknown	

Estimated volumes; No weight scale.

Total Landscape Waste Received (tons): 1997 & 1998

1997 tons per year	2,445
1998 tons per year	3,230

Quincy Compost Facility

1998 Amounts Used/Sold (cubic yards)		
	Composted	Chipped/Shredded
Land Reclamation	0	0
Daily Landfill Cover	0	0
Final Landfill Cover	0	0
Landscaping	~1,000	~2,000
Land Application at Agronomic Rates	0	0
Other	0	0
TOTAL	~1,000	~2,000

Contacts Owner Operator

Quincy Compost FacilityQuincy Compost Facility730 Maine St., Suite 215200 E. Lock & Dam RoadQuincy, Ill. 62301Quincy, Ill. 62301☎ 217-228-4557☎ 217-228-4557

Sangamon
Springfield
Rural Route 4, Recreation Drive
N/A
N/A
Brush

City of Springfield

City of Springfield

Owner

Operator

Facility Facts		
	Identification number	1671200134
	Date/Year Open - Date/Year Closed	8-7-91 -
	Permit Expires	8-6-01
	Facility Inspected By	Sangamon County Dept. of Public Health & Illinois EPA,
		Springfield Regional Office

Landscape Waste Received (cu. yds): 1997 & 1998					
	Grass	Leaves	Brush		
	cu. yds.	cu. yds.	cu. yds.		
1997	0	0	25,000		
1998	0	0	30,000		

No composting is done on-site. All brush will be chipped and removed from site.

Total Landscape Waste Received (tons): 1997 & 1998

1997 tons per year	3,750
1998 tons per year	4,500

1998 Amounts Used/Sold (cubic yards)		
	Composted	Chipped/Shredded
Land Reclamation	0	0
Daily Landfill Cover	0	0
Final Landfill Cover	0	0
Landscaping	0	30,000
Land Application at Agronomic Rates	0	0
Other	0	0
TOTAL	0	30,000

Contacts

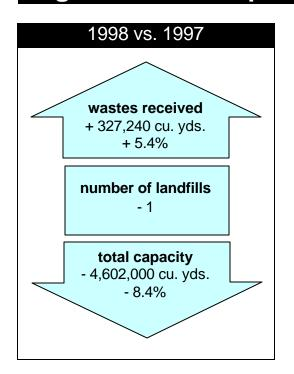
Owner Operator

City of Springfield Rm. 100, Municipal Building Springfield, Ill. 62701

217-789-2327

City of Springfield Rm. 100, Municipal Building Springfield, Ill. 62701 217-789-2327

Landfills Transfer Stations Compost Facilities



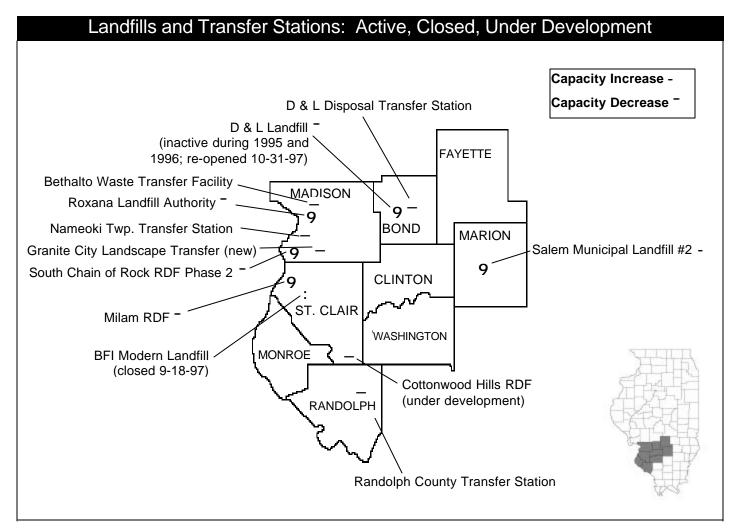
s of Jan. 1, 1999, the region's five Landfills reported a total capacity decline of 8.4 percent. The available capacity of 50.4 million gate cubic yards recorded for that date was 4.6 million gate cubic yards short of the volume reported one year earlier. This was one of those region(s) in the state to report a decline in capacity.

Included in these capacity figures is almost nine million gate cubic yards reported by D & L Landfill, in Greenville, a facility that reopened in October 1997.

Sharper focus

Other percentages help bring this snapshot into sharper focus: Region Six, as of Jan. 1, 1999, contributed 6.7 percent of the state's available landfill capacity; and during 1998, these facilities absorbed 14.2 percent of solid wastes landfilled statewide.

The more than six million gate cubic yards of wastes landfilled in the Region in 1998 were more than 325,000 million gate cubic yards, or 5.4 percent more than the previous year. As might be expected,



Metropolitan East St. Louis and Chicago Metropolitan areas have less landfill life than other parts of the state; (7.9 and 6.8 years remaining respectively).

New landfill being developed in St. Clair County

The region's capacity is expected to receive an enormous boost in the near future when Cottonwood Hills Recycling and Disposal Facility (RDF), near Marissa, begins accepting wastes. The facility occupies a total area of 437 acres and is seeking, initially, a permitted disposal area of 206 acres, and a design airspace capacity of 42 million cubic yards.

Airspace is the bubble that will be filled by wastes, by daily cover (soil or alternative materials spread atop the wastes at the end of each working day) and, finally, by the landfill's final clay and topsoil cap.

Cottonwood Hills will be some 3 1/2 times larger than BFI Modern Landfill, in Belleville, which closed in 1997, but only about half the size of the proposed Spoon Ridge Landfill expansion in Region Three.

Having gained a development permit in late 1997, Spoon Ridge recently announced plans to close temporarily, opening the door for Cottonwood Hills to possibly become the state's largest landfill in terms of available capacity.

Greater than half of wastes came from out of state

Salem Municipal Landfill #2 was the only facility in the region that did not accept out-of-state wastes. Other landfills thrived on them. Of total wastes accepted in the Region Six, 3.5 million cubic yards, or 55.4 percent, originated elsewhere.

Counties	9
Area (square miles)	5,061
Population (est.)	712,317
Landfill life expectancy	
Years remaining	7.9 –
Landfills	
Active in 1998	6
Closed in 1997	1
Reopened in 1997	1
Open past 2001	6
Under Development	1
Transfer Stations	
Active in 1998	5
Compost facilities	
Active in 1998	8

Total remaining capacity (from table below) divided by total wastes accepted. Tells how long the region may be served by local landfills at current disposal rates, barring capacity adjustments, until capacity is depleted.

Landfills: Wastes Accepted 1998; Remaining Capacities Jan. 1, 1999								
			Was	Wastes		Capacity		Close
	Municipality	County	Cu. Yds.	Rank 1	Cu. Yds.	Rank ²	Acres	Year
closed 9-18-97 BFI Modern Landfill	Belleville	St. Clair	0	N/A	0	N/A	105	1997
Cottonwood Hills RDF ³	Marissa	St. Clair	N/A	N/A	N/A	N/A	206	2028
re-opened 10-31-97 D & L Landfill 4	Greenville	Bond	72,446	53	8,993,000	25	62	2027
Milam RDF	East St. Louis	St. Clair	4,804,632	2	24,050,000	8	176	2005
Roxana Landfill Authority ^{5,—}	Roxana	Madison	925,832	16	12,391,000	18	72	2012
Salem Municipal Landfill #2	Salem	Marion	11,140	57	1,102,000	46	22	2012
South Chain of Rocks RDF	Granite City	Madison	540,779	24	3,840,000	33	102	2002
Totals			6,354,829		50,376,000			

Three landfills accepted out-of-state wastes during 1998 totaling 3,519,925 cubic yards, or 55.4% of the region's total.

Standing among 58 landfills that accepted wastes during 1998.

² Standing among 56 landfills that reported capacity as of Jan. 1, 1999.

³ Cottonwood Hills RDF is seeking an Agency permit to operate at press time.

Development permit issued 2-7-95; facility re-opened 10-31-97.

^{5.} Formerly known as Cahokia Road Sanitary Landfill.

Questions and Complaints

Illinois EPA region Six field office personnel investigate reports of suspected illegal waste disposal, and inspect the region's landfills, transfer stations and compost facilities, except in **Madison and St. Clair counties**, where joint responsibility has been delegated to local authorities.

Questions or complaints concerning pollution control facilities, open dumping or other incidents should be directed to the office having jurisdiction over the site:

Illinois EPA 2009 Mall St. Collinsville, III. 62234

Phone: 618-346-5120 Fax: 618-346-5155

Madison County Environmental Dept.

157 N. Main, Suite 254 Edwardsville, III. 62025

Phone: 618-692-7040 Ext. 4663

Fax: 618-692-8982

St. Clair County Health Department

19 Public Square, Suite 150 Belleville, III. 62220

Phone: 618-233-7769 Fax: 618-236-0676 Fully 68 percent of wastes interred in 1998 at Milam RDF, East St. Louis came from out-of-state; and at South Chain of Rocks RDF, Granite City it was 45 percent.

Milam RDF had the distinction of ranking second in the state in quantities of wastes disposed during 1998, and eighth in available capacity as of Jan. 1, 1999.

Madison and St. Clair counties conduct inspections

The Illinois EPA has delegated inspection authority to the Madison County Environmental Department and the St. Clair County Health Department.

Delegation agreements authorize these agencies to conduct many of the duties that would otherwise be performed by the Illinois EPA field office: investigating and enforcing suspected violations of land pollution laws and reports of open dumping, and inspecting landfills, transfer stations and compost facilities permitted through the Agency's Bureau of Land.

(Inspections also include industrial landfills, or monofills, and landfills that closed prior to 1996; these facilities are not included in this report.)

Madison County has two landfills, and St. Clair has three — one active, one that closed in 1997, and one that plans to open in the near future. Both counties have two compost facilities each, but only Madison County has transfer stations (three).

Two transfer stations vied for business

Two transfer stations in Region Six reported handling almost 94,000 tons of wastes during 1998, an amount equivalent to 1.5 percent of the wastes landfilled in the region. Three other transfer stations didn't voluntarily report the amount accepted.

Transfer Stations: Wastes Handled 1998					
	Municipality	County	Tons		
Bethalto Waste Transfer	Bethalto	Madison	N/A		
D & L Disposal	Greenville	Bond	52,800		
Granite City Landscape	Granite City	Madison	N/A		
Nameoki Township	Granite City	Madison	N/A		
Randolph County	Sparta	Randolph	41,046		
Total			93,846		

Composting followed familiar pattern

Eight compost facilities processed almost 64,000 tons of landscape wastes, an amount equal to about one percent of all wastes disposed in Region Six.

Typically, one facility tends to dominate composting activities. In this case, BFI Modern Landfill's site in Belleville composted 54 percent of the region's landscape wastes.

Compost Facilities: Wastes Accepted 1998				
	Municipality	County	Tons	
BFI Modern Landfill	Belleville	St. Clair	34,334	
Centralia Landscape	Centralia	Marion	60	
D & L Landfill 1	Greenville	Bond	N/A	
Milam RDF	Madison	St. Clair	20,392	
Nashville Municipal	Nashville	Washington	486	
Red Bud Composting	Red Bud	Randolph	155	
Roxana Landfill Authority	Roxana	Madison	5,306	
Salem Municipal LF #2	Salem	Marion	1,380	
South Chain of Rocks	Madison	Madison	1,681	
Total 1 Inactive in 1998			63,794	

Recycling rates varied from one to 58 percent

The Illinois EPA encourages but does not regulate recycling, and is not obligated to collect and report recycling data; it does, however, as a public service, seek this information from county recycling coordinators.

Recycling rates in Region Six ranged from a low of one percent to a high of 58 percent. Nearly half of this data was for 1990 and 1994, resulting in a regional average recycling rate of 32 percent. —

Municipal Wastes Recycled					
County	Estimated Population as of 7-1-98	Waste Ge Tons	nerated PCD	Waste Tons	Recycled Percent
Bond	17,070	6,577	2.4	1,289	20
Clinton	34,777	17,215	2.7	3,000	18
Fayette	21,604	19,657	5.1	4,158	21
Madison ¹	258,641	290,967	6.2	79,289	30
Marion	42,035	41,561	4.5	5,282	15
Monroe	25,931	14,670	3.1	1,365	10
Randolph	34,082	26,236	4.2	940	4
St. Clair	262,852	143,431	3	86,612	58
Washington	15,325	6,944	2.5	60	1
Totals	712,317	567,258	4.4	181,995	32% ²

¹ Has residential recycling ordinance.

Municipal Waste Management Plans

The Solid Waste Planning and Recycling Act required all Illinois counties and the city of Chicago to develop, adopt and implement 20-year municipal waste management plans.

Plans include programs and recommendations to achieve solid waste management goals, which typically include waste reduction, recycling, incineration and landfilling as program options.

The law requires each plan to include a program designed to recycle 15 percent of municipal wastes by the end of the third year of the program and 25 percent of municipal wastes by the end of the fifth year, depending upon the availability of markets.

Every five years each plan must identify changes in planning areas, evaluate progress in plan implementation and, if necessary, revise plan recommendations and goals. The county also has the option of updating its solid waste generation rate. The plan is then submitted to the Illinois EPA for review and comment.

Five year plan updates have been adopted by Madison, Monroe, and St. Clair Counties.

Questions concerning these plans and their availability should be directed to the appropriate local administrators listed in Appendix K.

Details concerning Region Six landfills, transfer stations, and compost facilities follow on pages R6.6 through R6.27.

² Regional average.

BFI Modern Landfill (closed) County St. Clair Municipality Belleville Location 3521 Centreville Ave. Location 2 618-235-9625 Hours of operation N/A Wastes accepted Municipal, nonhazardous special Tipping fee N/A Owner BFI Waste Systems of North America Inc.* BFI Waste Systems of North America Inc. Operator *A subsidiary of Browning-Ferris Industries, Inc. **Facility Facts Identification number** 1630100022 Design capacity, airspace cu.yds. 12,300,000 Total permitted landfill area, acres 123 Permitted disposal area, acres 105 Highest permitted elevation, feet (msl) 585 **Leachate monitoring stations** 4 **Groundwater monitoring wells** 19 Methane collection system Flares Years remaining, estimated by landfill Date/year to open C date/year to close 6-30-77 - 9-18-97 Wastes Received: 1996, 1997, 1998 TOTAL WASTES ACCEPTED OUT OF STATE WASTES ACCEPTED gate cu. yds tons tons/day gate cu/yds. tons % of total 1996 39,689 477,061 144,564 556 12,027 10 1997 602 89,434 516,833 156,616 27,101 17 1998 0 0 0 0 0 0 1997 State of Origin: Missouri 1998 State of Origin: N/A Remaining Capacities: Jan. 1, 1998, and Jan. 1, 1999 0 (0)1998 certified gate cu. yds. (tons) 1999 certified gate cu. yds. (tons) 0 (0)Audits and Inspections Solid Waste Mgt. Fees paid in 1998 Last audited by Illinois EPA 4-29-97 Facility inspected by St. Clair County Health Department & Ill. EPA, Collinsville Reg. Office Contacts Operator BFI Waste Systems of North America Inc.* BFI Waste Systems of North America Inc.

3521 Centreville Ave.

3521 Centreville Ave.

Belleville, Ill. 62223

■ 618-235-9625

■ 618-235-9625

^{*}A subsidiary of Browning-Ferris Industries Inc., 757 N. Eldridge, Houston, Texas 77079 * 281-870-8100

			County	St. Clair		
			Municipality	Marissa		
Location				1 mile Northwest of M	Iarissa	
			Location 🕿	708-409-3548		
		Hou	rs of operation	MonFri.: 6 a.m 5 p	.m.; Sat.: 7 a.m	- noon
		W	astes accepted	Municipal, nonhazardo	ous special	
			Tipping fee	N/A		
			Owner	Village of Marissa*		
			Operator	Waste Management of	Illinois Inc.*	
*Co-owr	ned by Village of Ma	arissa & Waste N	lanagement of Illin	nois Inc.		
Facility	y Facts					
		Identifi	cation number	1630755017		
	De	sign capacity, a	irspace cu.vds.	42,000,000		
		permitted land		437*		
		Permitted dispo		206		
		permitted eleva		575		
		Leachate moni		10		
		Froundwater me		10		
			lection system	67 extraction wells		
	Years rer	naining, estima	ted by landfill	30		
Years remaining, estimated by landfill Date/year to open C date/year to close						
Wastes	Date/yeas Received: 199	_	e/year to close	1999 - 2028		
Wastes	s Received: 199	6, 1997, 1998 WASTES ACC	ce/year to close	OUT OF ST.	ATE WASTES	
	s Received: 199 TOTAL gate cu. yds	6, 1997, 1998 WASTES ACC tons	ee/year to close EPTED tons/day	OUT OF ST.	tons	% of total
1996	s Received: 199 TOTAL gate cu. yds N/A	6, 1997, 1998 WASTES ACC tons N/A	EPTED tons/day N/A	OUT OF ST gate cu/yds. N/A	tons N/A	% of total N/A
1996 1997	S Received: 199 TOTAL gate cu. yds N/A N/A	6, 1997, 1998 WASTES ACC tons N/A N/A	EPTED tons/day N/A N/A	OUT OF ST. gate cu/yds. N/A N/A	tons N/A N/A	% of total N/A N/A
1996 1997 1998	S Received: 199 TOTAL gate cu. yds N/A N/A N/A	6, 1997, 1998 WASTES ACC tons N/A N/A N/A	EPTED tons/day N/A N/A N/A	OUT OF ST gate cu/yds. N/A	tons N/A	% of total N/A
1996 1997 1998 1997 Sta	S Received: 199 TOTAL gate cu. yds N/A N/A N/A N/A te of Origin: N/A	6, 1997, 1998 WASTES ACC tons N/A N/A N/A 1998 State of C	EPTED tons/day N/A N/A N/A Origin: N/A	OUT OF ST. gate cu/yds. N/A N/A N/A	tons N/A N/A	% of total N/A N/A
1996 1997 1998 1997 Sta	S Received: 199 TOTAL gate cu. yds N/A N/A N/A	6, 1997, 1998 WASTES ACC tons N/A N/A N/A 1998 State of C	EPTED tons/day N/A N/A N/A Origin: N/A	OUT OF ST. gate cu/yds. N/A N/A N/A	tons N/A N/A	% of total N/A N/A
1996 1997 1998 1997 Sta	TOTAL gate cu. yds N/A N/A N/A te of Origin: N/A ning Capacities:	6, 1997, 1998 WASTES ACC tons N/A N/A N/A 1998 State of C	EPTED tons/day N/A N/A N/A Origin: N/A 3, and Jan. 1, 1	OUT OF ST. gate cu/yds. N/A N/A N/A	tons N/A N/A	% of total N/A N/A
1996 1997 1998 1997 Sta	TOTAL gate cu. yds N/A N/A N/A tte of Origin: N/A ning Capacities:	6, 1997, 1998 WASTES ACC tons N/A N/A N/A 1998 State of C	EPTED tons/day N/A N/A N/A N/A Origin: N/A B, and Jan. 1, 1	OUT OF ST. gate cu/yds. N/A N/A N/A N/A	tons N/A N/A	% of total N/A N/A N/A
1996 1997 1998 1997 Sta Remai	TOTAL gate cu. yds N/A N/A N/A atte of Origin: N/A ning Capacities:	6, 1997, 1998 WASTES ACC tons N/A N/A N/A 1998 State of C Jan. 1, 1998 98 certified gate	EPTED tons/day N/A N/A N/A N/A Origin: N/A B, and Jan. 1, 1	OUT OF ST. gate cu/yds. N/A N/A N/A N/A N/A N/A	tons N/A N/A	% of total N/A N/A N/A N/A (N/A)
1996 1997 1998 1997 Sta Remai	TOTAL gate cu. yds N/A N/A N/A tte of Origin: N/A ning Capacities:	6, 1997, 1998 WASTES ACC tons N/A N/A N/A 1998 State of C Jan. 1, 1998 98 certified gate	EPTED tons/day N/A N/A N/A N/A Origin: N/A B, and Jan. 1, 1	OUT OF ST. gate cu/yds. N/A N/A N/A N/A N/A N/A	tons N/A N/A	% of total N/A N/A N/A N/A (N/A)
1996 1997 1998 1997 Sta Remail	TOTAL gate cu. yds N/A N/A N/A tte of Origin: N/A ning Capacities: 199 199	6, 1997, 1998 WASTES ACC tons N/A N/A N/A 1998 State of C Jan. 1, 1998 98 certified gate 99 certified gate Waste Mgt. Fe	tons/day N/A N/A N/A Origin: N/A B, and Jan. 1, 1 Cu. yds. (tons) cu. yds. (tons)	OUT OF ST. gate cu/yds. N/A N/A N/A N/A N/A N/A	tons N/A N/A	% of total N/A N/A N/A N/A (N/A)
1996 1997 1998 1997 Sta Remai	TOTAL gate cu. yds N/A N/A N/A tte of Origin: N/A ning Capacities: 199 199	6, 1997, 1998 WASTES ACC tons N/A N/A N/A 1998 State of C Jan. 1, 1998 98 certified gate 99 certified gate Waste Mgt. Fe	EPTED tons/day N/A N/A N/A Origin: N/A B, and Jan. 1, 1 cu. yds. (tons) cu. yds. (tons)	OUT OF ST. gate cu/yds. N/A N/A N/A N/A N/A N/A N/A	tons N/A N/A	% of total N/A N/A N/A N/A (N/A)
1996 1997 1998 1997 Sta Remai	TOTAL gate cu. yds N/A N/A N/A tte of Origin: N/A ning Capacities: 199 199	6, 1997, 1998 WASTES ACC tons N/A N/A N/A 1998 State of C Jan. 1, 1998 8 certified gate 99 certified gate Waste Mgt. Fe Last audited	tons/day N/A N/A N/A Origin: N/A B, and Jan. 1, 1 Cu. yds. (tons) cu. yds. (tons)	999 N/A N/A N/A N/A N/A N/A N/A N/A	tons N/A N/A N/A N/A	% of total N/A N/A N/A (N/A) (N/A)
1996 1997 1998 1997 Sta Remai	TOTAL gate cu. yds N/A N/A N/A tte of Origin: N/A ning Capacities: 199 199	6, 1997, 1998 WASTES ACC tons N/A N/A N/A 1998 State of C Jan. 1, 1998 8 certified gate 99 certified gate Waste Mgt. Fe Last audited	tons/day N/A N/A N/A Origin: N/A B, and Jan. 1, 1 cu. yds. (tons) cu. yds. (tons) es paid in 1998 by Illinois EPA	OUT OF ST. gate cu/yds. N/A N/A N/A 9999 N/A N/A N/A N/	tons N/A N/A N/A N/A	% of total N/A N/A N/A (N/A) (N/A)
1996 1997 1998 1997 Sta Remain	TOTAL gate cu. yds N/A N/A N/A atte of Origin: N/A ning Capacities: 199 199 and Inspections Solid	6, 1997, 1998 WASTES ACC tons N/A N/A N/A 1998 State of C Jan. 1, 1998 8 certified gate 99 certified gate Waste Mgt. Fe Last audited	tons/day N/A N/A N/A Origin: N/A B, and Jan. 1, 1 cu. yds. (tons) cu. yds. (tons) es paid in 1998 by Illinois EPA	999 N/A N/A N/A N/A N/A N/A N/A N/A	tons N/A N/A N/A N/A	% of total N/A N/A N/A (N/A) (N/A)
1996 1997 1998 1997 Sta Remai	TOTAL gate cu. yds N/A N/A N/A atte of Origin: N/A ning Capacities: 199 199 and Inspections Solid	6, 1997, 1998 WASTES ACC tons N/A N/A N/A 1998 State of C Jan. 1, 1998 8 certified gate 99 certified gate Waste Mgt. Fe Last audited	tons/day N/A N/A N/A Origin: N/A B, and Jan. 1, 1 cu. yds. (tons) cu. yds. (tons) es paid in 1998 by Illinois EPA	999 N/A N/A N/A N/A N/A N/A N/A N/A	tons N/A N/A N/A N/A	% of total N/A N/A N/A (N/A) (N/A)
1996 1997 1998 1997 Sta Remain Audits Contact Owner	TOTAL gate cu. yds N/A N/A N/A atte of Origin: N/A ning Capacities: 199 199 and Inspections Solid	6, 1997, 1998 WASTES ACC tons N/A N/A N/A 1998 State of C Jan. 1, 1998 8 certified gate 99 certified gate Waste Mgt. Fe Last audited	tons/day N/A N/A N/A Origin: N/A B, and Jan. 1, 1 cu. yds. (tons) cu. yds. (tons) es paid in 1998 by Illinois EPA	OUT OF ST. gate cu/yds. N/A N/A N/A 9999 N/A N/A N/A St. Clair County Health Reg. Office	tons N/A N/A N/A N/A h Department &	% of total N/A N/A N/A (N/A) (N/A)
1996 1997 1998 1997 Sta Remain Audits Contact Owner	TOTAL gate cu. yds N/A N/A N/A ate of Origin: N/A ning Capacities: 199 199 and Inspections Solid	6, 1997, 1998 WASTES ACC tons N/A N/A N/A 1998 State of C Jan. 1, 1998 8 certified gate 99 certified gate Waste Mgt. Fe Last audited	tons/day N/A N/A N/A Origin: N/A B, and Jan. 1, 1 cu. yds. (tons) cu. yds. (tons) es paid in 1998 by Illinois EPA	OUT OF ST. gate cu/yds. N/A N/A N/A 999 N/A N/A N/A St. Clair County Healti Reg. Office Operator	tons N/A N/A N/A N/A h Department &	% of total N/A N/A N/A (N/A) (N/A)
1996 1997 1998 1997 Sta Remain Audits Contact Owner Village of 212 N. M.	TOTAL gate cu. yds N/A N/A N/A ate of Origin: N/A ning Capacities: 199 199 and Inspections Solid	6, 1997, 1998 WASTES ACC tons N/A N/A N/A 1998 State of C Jan. 1, 1998 8 certified gate 99 certified gate Waste Mgt. Fe Last audited	tons/day N/A N/A N/A Origin: N/A B, and Jan. 1, 1 cu. yds. (tons) cu. yds. (tons) es paid in 1998 by Illinois EPA	OUT OF ST. gate cu/yds. N/A N/A N/A 999 N/A N/A N/A \$N/A St. Clair County Health Reg. Office Operator Waste Management of I	tons N/A N/A N/A N/A h Department &	% of total N/A N/A N/A (N/A) (N/A)

*Co-owned by Village of Marissa & Waste Management of Illinois Inc., a subsidiary of USA Waste Services Inc./Waste Management Inc. Midwest, 1001 Fannin, Suite 4000, Houston, Tex. 77002 * 713-512-6200

D & L Landfill		
	County	Bond
	Municipality	Greenville
	Location	900 Willard St.
	Location 🕿	618-664-2819
	Hours of operation	MonFri.: 7 a.m 4 p.m.
	Wastes accepted	Municipal, nonhazardous special

\$18 per ton

D & L Landfill Inc.

D & L Landfill Inc.

Tipping fee

Owner

Operator

Facility Facts	
Identification number	0050050001
Design capacity, airspace cu.yds.	N/A
Total permitted landfill area, acres	N/A
Permitted disposal area, acres	62
Highest permitted elevation, feet (msl)	600
Leachate monitoring stations	1
Groundwater monitoring wells	26
Methane collection system	None
Years remaining, estimated by landfill	29
Date/year to open C date/year to close	1974 - 2027

^{*}Development permit issued 2-7-95. Facility reopened 10-31-97.

Wastes Received: 1996, 1997, 1998

	TOTAL WASTES ACCEPTED			OUT OF ST.	ATE WASTES	ACCEPTED_
	gate cu. yds	tons	tons/day	gate cu/yds.	tons	% of total
1996	0	0	0	0	0	0
1997	2,517	763	<1	11	3	<1
1998	72,446	21,953	84	8,846	2,681	12

1997 State of Origin: Missouri 1998 State of Origin: Alabama, Missouri

Remaining Capacities: Jan. 1, 1998, and Jan. 1, 1999

1998 certified gate cu. yds. (tons)	9,088,000	(2,754,000)
1999 certified gate cu. yds. (tons)	8,993,000	(2,725,000)

Audits and Inspections	
Solid Waste Mgt. Fees paid in 1998	\$11,300
Last audited by Illinois EPA	12-4-95
Facility inspected by	Illinois EPA, Collinsville Regional Office

Contacts

Owner Operator

D & L Landfill Inc. D & L Landfill Inc.

Rural Route 3, Box 59, 900 Willard St.

Rural Route 3, Box 59, 900 Willard St.

Greenville, Ill. 62246 Greenville, Ill. 62246 **☎** 618-664-2587 **☎** 618-664-2587

Milam Recycling and Disposal Facility County St. Clair Municipality East St. Louis Location 601 Madison Road **Location** 618-271-6788 Ext. 122 Hours of operation Mon.-Fri.: 4 a.m. - 4 p.m.; Sat.: 5 a.m. - 2 p.m. Wastes accepted Municipal, nonhazardous special Tipping fee \$30.33 per ton Owner Waste Management of Illinois Inc.* Waste Management of Illinois Inc.* Operator *A subsidiary of USA Waste Services Inc./Waste Management Inc. Midwest

Facility Facts	
Identification number	1630450001
Design capacity, airspace cu.yds.	15,163,000
Total permitted landfill area, acres	176
Permitted disposal area, acres	176
Highest permitted elevation, feet (msl)	567
Leachate monitoring stations	1
Groundwater monitoring wells	26
Methane collection system	Gas-to-energy
Years remaining, estimated by landfill	5
Date/year to open C date/year to close	1974 - 2005

Wastes	s Received: 199	6, 1997, 1998					
TOTAL WASTES ACCEPTED			TED	OUT OF ST.	ATE WASTES A	CCEPTED	
	gate cu. yds	tons	tons/day	gate cu/yds.	tons	% of total	
1996	2,614,527	792,281	3,047	1,649,533	499,859	63	
1997	3,396,286	1,029,000	3,958	2,240,661	678,988	66	
1998	4,804,632	1,455,949	5,600	3,253,849	986,015	68	

1997 State of Origin: Missouri 1998 State of Origin: Missouri

Remaining Capacities: Jan. 1, 1998, and Jan. 1, 1999 1998 certified gate cu. yds. (tons) 27,478,000 (8,327,000)1999 certified gate cu. yds. (tons) 24,050,000 (7,288,000)

Audits and Inspections	
Solid Waste Mgt. Fees paid in 1998	\$1,147,189
Last audited by Illinois EPA	11-4-97
Facility inspected by	St. Clair County Health Department & Ill. EPA, Collinsville
	Reg. Office

Contacts

Owner Operator

Waste Management of Illinois Inc.* Waste Management of Illinois Inc.* 601 Madison Road 601 Madison Road East St. Louis, Ill. 62201 East St. Louis, Ill. 62201 ☎ 618-271-6788 Ext. 122 ☎ 618-271-6788 Ext. 122

^{*}A subsidiary of USA Waste Services Inc./Waste Management Inc. Midwest, 1001 Fannin, Suite 4000, Houston, Tex. 77002 * 713-512-6200

County	Madison
Municipality	Roxana
Location	4600 Cahokia Creek Road
Location 🕿	618-656-6912
Hours of operation	MonFri.: 5 a.m 4 p.m.; Sat.: 7 a.m noon
Wastes accepted	Municipal, nonhazardous special
Tipping fee	\$22.50 per ton
Owner	Roxana Landfill Authority Inc.*
Operator	Roxana Landfill Authority Inc.*

Facility Facts	
Identification number	1190900002
Design capacity, airspace cu.yds.	N/A
Total permitted landfill area, acres	104
Permitted disposal area, acres	72
Highest permitted elevation, feet (msl)	592
Leachate monitoring stations	1
Groundwater monitoring wells	14
Methane collection system	Flares
Years remaining, estimated by landfill	13
Date/year to open C date/year to close	1975 - 2012

Wastes Received: 1996, 1997, 1998

	TOTAL WASTES ACCEPTED		OUT OF STATE WASTES ACCEPTED			
	gate cu. yds	tons	tons/day	gate cu/yds.	tons	% of total
1996	690,714	209,307	805	72,569	21,991	11
1997	897,211	271,882	1,046	17,776	5,387	<1
1998	925,832	280,555	1,079	12,522	3,795	1

199 / State of Origin:	Missouri	1998 St	tate of Origin:	Missouri
Remaining Capac	cities: Jan	. 1, 19	98, and Ja	n. 1, 1999

8			
1998 certified gate cu. yds. (tons)	13,220,000	(4,006,000)	
1999 certified gate cu. yds. (tons)	12,391,000	(3,755,000)	

Audits and Inspections	
Solid Waste Mgt. Fees paid in 1998	\$182,402
Last audited by Illinois EPA	6-2-98
Facility inspected by	Madison County Environmental Department & Ill. EPA,
	Collinsville Reg. Office

Contacts

OwnerOperatorRoxana Landfill Authority Inc.*Roxana Landfill Authority Inc.*4600 Cahokia Creek Road4600 Cahokia Creek RoadRoxana, Ill. 62025Roxana, Ill. 62084☎ 618-656-6912☎ 618-656-6912

^{*}A subsidiary of Allied Waste Industries Inc., 15880 N. Greenway Hayden Loop, Suite 100, Scottsdale, Ariz. 85260 * 602-423-2946. Regional office: 13570 St. Charles Rock Road, Bridgeton, Mo. 63044 * 314-739-1919

[unicipal]		County Municipality Location Location Tocation Location Try of operation Vastes accepted Tipping fee Owner	Marion Salem East Lake St. 618-548-2222 MonFri.: 8 a.m 3 p Municipal, nonhazardo \$7.50 per cubic yard	m	
	Hour	County Municipality Location Location Tocation Location Try of operation Vastes accepted Tipping fee Owner	Salem East Lake St. 618-548-2222 MonFri.: 8 a.m 3 p Municipal, nonhazardo	m	
ets		Municipality Location Location Trs of operation Vastes accepted Tipping fee Owner	Salem East Lake St. 618-548-2222 MonFri.: 8 a.m 3 p Municipal, nonhazardo	m	
rts		Location Location rs of operation Vastes accepted Tipping fee Owner	East Lake St. 618-548-2222 MonFri.: 8 a.m 3 p Municipal, nonhazardo	m	
ets		Location Trs of operation Vastes accepted Tipping fee Owner	618-548-2222 MonFri.: 8 a.m 3 p Municipal, nonhazardo	m	
ets		rs of operation Vastes accepted Tipping fee Owner	MonFri.: 8 a.m 3 p Municipal, nonhazardo		
ets		Vastes accepted Tipping fee Owner	Municipal, nonhazardo	/.III.	
ets		Tipping fee Owner	* -		
ets		Owner		-F	
ets			City of Salem		
ets		Operator	City of Salem		
ets					
		cation number	1218130007		
	sign capacity, ai		457,000		
	_		49		
Date/yea	r to open 🕒 aai	e/year to close	1977 - 2012		
ceived: 199	6, 1997, 1998				
TOTAL	WASTES ACC	EPTED	OUT OF ST	ATE WASTE	S ACCEPTED_
ate cu. yds	tons	tons/day	gate cu/yds.	tons	% of total
,763	2,352	9	0	0	0
4,153	4,289	16	0	0	0
1,140	3,376	13	0	0	0
Origin: N/A	1998 State of C	Origin: Illinois only	у		
Capacities:	Jan. 1, 1998	s, and Jan. 1, 1	999		
199)8 certified gate	cu. yds. (tons)	785,000*		(238,000)
199	9 certified gate	cu. yds. (tons)	1,102,000		(334,000)
	on approved 6-2-	-97 added 404,000	in-place cu. yds. and 10 y	ears to landfi	ll lifetime.
	Wat Es		#2.450		
Soliu		-			
		•		10	001
	Facilit	y inspected by	Illinois EPA, Collinsvii	le Regional O	ffice
			Operator		
			City of Salem		
vay			101 S. Broadway		
•			Salem, Ill. 62881		
2881			Natem III nzast		
7	Years ren Date/yea ceived: 199 TOTAL ate cu. yds ,763 4,153 1,140 Origin: N/A Capacities: 199 vertical expansi Inspections Solid	Permitted dispo Highest permitted elevat Leachate monit Groundwater mo Methane coll Years remaining, estima Date/year to open C dat ceived: 1996, 1997, 1998 TOTAL WASTES ACCI ate cu. yds tons 763 2,352 4,153 4,289 1,140 3,376 Origin: N/A 1998 State of O Capacities: Jan. 1, 1998 1998 certified gate 1999 certified gate vertical expansion approved 6-2- Inspections Solid Waste Mgt. Fee Last audited I Facilit	ate cu. yds tons tons/day 7,763 2,352 9 4,153 4,289 16 1,140 3,376 13 Origin: N/A 1998 State of Origin: Illinois only Capacities: Jan. 1, 1998, and Jan. 1, 1 1998 certified gate cu. yds. (tons) 1999 certified gate cu. yds. (tons) rertical expansion approved 6-2-97 added 404,000 Inspections Solid Waste Mgt. Fees paid in 1998 Last audited by Illinois EPA Facility inspected by	Highest permitted elevation, feet (msl) 574 Leachate monitoring stations N/A Groundwater monitoring wells 12 Methane collection system None Years remaining, estimated by landfill 14 Date/year to open C date/year to close 1977 - 2012 Serived: 1996, 1997, 1998 TOTAL WASTES ACCEPTED OUT OF STATE ate cu. yds tons tons/day gate cu/yds. 763 2,352 9 0 4,153 4,289 16 0 Origin: N/A 1998 State of Origin: Illinois only Capacities: Jan. 1, 1998, and Jan. 1, 1999 1998 certified gate cu. yds. (tons) 785,000* 1999 certified gate cu. yds. (tons) 785,000* 2010 rerical expansion approved 6-2-97 added 404,000 in-place cu. yds. and 10 yds. Solid Waste Mgt. Fees paid in 1998 \$3,450 Last audited by Illinois EPA 8-11-98 Facility inspected by Illinois EPA, Collinsvil	Permitted disposal area, acres Highest permitted elevation, feet (msl) Leachate monitoring stations N/A Groundwater monitoring wells Methane collection system None Years remaining, estimated by landfill Date/year to open C date/year to close TOTAL WASTES ACCEPTED ate cu. yds tons 763 2,352 9 0 0 4,153 4,289 16 0 0 0 1,140 3,376 13 0 0 Origin: N/A 1998 State of Origin: Illinois only Capacities: Jan. 1, 1998, and Jan. 1, 1999 1998 certified gate cu. yds. (tons) 1999 certified gate cu. yds. (tons) 1999 certified gate cu. yds. (tons) 1999 certified gate cu. yds. (tons) Solid Waste Mgt. Fees paid in 1998 Facility inspected by Illinois EPA Facility inspected by Operator

South Chain of Rocks RDF-Phase 2						
County	Madison					
Municipality	Granite City					
Location	3399 W. Chain of Rocks Road					
Location 2	618-797-0405					
Hours of operation	MonFri.: 5 a.m 3 p.m.					
Wastes accepted	Municipal, nonhazardous special					

\$30.33 per ton

Waste Management of Illinois Inc.*

Waste Management of Illinois Inc.*

*A subsidiary of USA Waste Services Inc./Waste Management Inc. Midwest

Facility Facts	
Identification number	1198010002
Design capacity, airspace cu.yds.	6,200,000
Total permitted landfill area, acres	102
Permitted disposal area, acres	102
Highest permitted elevation, feet (msl)	482
Leachate monitoring stations	2
Groundwater monitoring wells	16
Methane collection system	None
Years remaining, estimated by landfill	7
Date/year to open C date/year to close	1978 - 2002

ı	Wastes Received: 19	96, 1997, 199	8			
	TOTA	L WASTES AC	CEPTED	OUT OF STA	ATE WASTE	S ACCEPTED_
	gate cu. yds	tons	tons/day	gate cu/yds.	tons	% of total

Tipping fee

Owner

Operator

	gate cu. yds	tons	tons/day	gate cu/yds.	tons	% of total	
1996	1,036,928	314,221	1,209	683,393	207,089	66	
1997	1,200,589	363,815	1,399	673,897	204,211	56	
1998	540,779	163,872	630	244,708	74,154	45	

1997 State of Origin: Missouri 1998 State of Origin: Missouri

Remaining Capacities: Jan. 1, 1998, and Jan. 1, 1999

1998 certified gate cu. yds. (tons)	4,407,000	(1,335,000)
1999 certified gate cu. yds. (tons)	3,840,000	(1,164,000)

Audits and Inspections		
Solid Waste Mgt. Fees paid in 1998	\$106,940	
Last audited by Illinois EPA	3-3-98	
Facility inspected by	Madison County Environmental Department & Ill. EPA,	
	Collinsville Reg. Office	

Contacts

Owner Operator

Waste Management of Illinois Inc.*Waste Management of Illinois Inc.*3399 W. Chain of Rocks Road3399 W. Chain of Rocks RoadGranite City, Ill. 62040Granite City, Ill. 62040☎ 618-271-6788 Ext. 122☎ 618-271-6788 Ext. 122

^{*}A subsidiary of USA Waste Services Inc./Waste Management Inc. Midwest, 1001 Fannin, Suite 4000, Houston, Tex. 77002 * 713-512-6200

Bethalto Waste Transfer Facility		
County	Madison	
Municipality	Bethalto	
Location	Albers Lane & Culp Lane	
Location 🖀	608-377-8013	
Hours of operation	By appointment	
Wastes accepted	Bulk municipal	
Tipping fee	N/A	

Facility Facts		
	Identification number	1190150006
	Opened, year	1991
	Facility acreage	16

Owner Operator

Wastes Received: 1996, 1997, 1998		
	Tons per year	Tons per day (average)
1996	N/A	N/A
1997	N/A	N/A
1998	N/A	N/A

Inspections

Facility inspected by Illinois EPA, Collinsville Regional Office & Madison County Environmental Department

Village of Bethalto, Public Works

Village of Bethalto, Public Works

Contacts

Owner Operator

Village of Bethalto, Public WorksVillage of Bethalto, Public Works213 N. Prairie213 N. PrairieBethalto, Ill. 62010Bethalto, Ill. 62010☎ 618-377-8013☎ 618-377-8013

D & L Disposal Transfer Station

County	Bond
Municipality	Greenville
Location	900 Willard St.
Location 🖀	618-664-3185
Hours of operation	Mon Sat.: 5 a.m 8 p.m.
Wastes accepted	Municipal
Tipping fee	\$30/ton
Owner	D & L Disposal LLC*
Operator	D & L Disposal LLC*

^{*}A subsidiary of Allied Waste Industries Inc.

Facility Facts

Identification number	0050055049
Opened, year	1994
Facility acreage	<1

Wastes Received: 1996, 1997, 1998

	Tons per year	Tons per day (average)
1996	66,555	256
1997	46,800	180
1998	52,800	200

Inspections

Facility inspected by Illinois EPA, Collinsville Regional Office

Contacts Owner

D & L Disposal LLC*

815 Willard St. Greenville, Ill. 62246 ☎ 618-664-3185

Operator

D & L Disposal LLC*
815 Willard St.
Greenville, Ill. 62246

☎ 618-664-3185

*A subsidiary of Allied Waste Industries Inc., 15880 N. Greenway Hayden Loop, Suite 100, Scottsdale, Ariz. 85260 * 602-423-2946. Regional office: 3837 W. 127th St., Alsip, Ill. 60803 * 708-824-3060

		County	Madison
		Municipality	Granite City
		Location	800 25th Street
		Location 2	618-452-6222
		Hours of operation	Spring & Fall, M - F: 8 a.m 4 p.m.
		-	Summer, M - F 8 a.m 8 p.m.
		Wastes accepted	Landscape waste
		Tipping fee	N/A
		Owner	Granite City, City of
		Operator	Granite City Street Department
acility Fac	ets		
		Identification number	1190405136
		Opened, year	1997*
		Facility acreage	5.19
Permitted to	operate 2-18-97.		
Vastes Rec	ceived: 1996,	1997, 1998	
_	Tons per ye	ar	Tons per day (average)
004	N/A		N/A
990	1 V / / A		N/A
997	N/A N/A		N/A N/A N/A
997 998	N/A N/A	Facility inspected by	N/A
997 998	N/A N/A	Facility inspected by	N/A N/A
997 998 nspections	N/A N/A	Facility inspected by	N/A N/A Illinois EPA, Collinsville Regional Office & Madison County Environmental Department
997 998 nspections	N/A N/A	Facility inspected by	N/A N/A Illinois EPA, Collinsville Regional Office & Madison County
997 998 Inspections Contacts	N/A N/A	Facility inspected by	N/A N/A Illinois EPA, Collinsville Regional Office & Madison County Environmental Department
997 998 Inspections Contacts Owner Granite City,	N/A N/A	Facility inspected by	N/A N/A Illinois EPA, Collinsville Regional Office & Madison County Environmental Department Operator
996 997 998 Inspections Contacts Owner Granite City, 000 Edison Granite City, 618-452-66	N/A N/A	Facility inspected by	N/A N/A Illinois EPA, Collinsville Regional Office & Madison County Environmental Department Operator Granite City Street Department

Norman I	: Tarmahin	Transfer Station	
Nameor	1 1 ownsnip	Transfer Station	
		County	Madison
		Municipality	Granite City
		Location	4250 Highway 162
		Location 🖀	618-931-1230
		Hours of operation	First Monday of the month
		Wastes accepted	Bulk Municipal
		Tipping fee	N/A
		Owner	Nameoki Township
		Operator	Loren Madison
Facility Fa	acts		
·		T1 (*0* /* 1	1100120022
		Identification number	1198130023
		Opened, year	1992
		Facility acreage	N/A
			N/A
Wastes Ro	eceived: 1996,		N/A
Wastes Ro	eceived: 1996, Tons per yea	1997, 1998	N/A Tons per day (average)
Wastes Ro	·	1997, 1998	
	·	1997, 1998	
1996	Tons per yea	1997, 1998	Tons per day (average)
1996 1997	Tons per yea	1997, 1998	Tons per day (average) N/A
1996 1997	N/A N/A	1997, 1998	Tons per day (average) N/A N/A
1996 1997 1998	N/A N/A N/A	1997, 1998	Tons per day (average) N/A N/A
1996 1997 1998	N/A N/A N/A	1997, 1998	Tons per day (average) N/A N/A
1996 1997 1998	N/A N/A N/A	1997, 1998 ar	Tons per day (average) N/A N/A N/A
1996 1997 1998	N/A N/A N/A	1997, 1998	N/A N/A N/A N/A N/A Illinois EPA, Collinsville Regional Office & Madison County
1996 1997 1998	N/A N/A N/A	1997, 1998 ar	Tons per day (average) N/A N/A N/A
1996 1997 1998 Inspection	N/A N/A N/A	1997, 1998 ar	N/A N/A N/A N/A N/A Illinois EPA, Collinsville Regional Office & Madison County
1996 1997 1998 Inspection Contacts	N/A N/A N/A	1997, 1998 ar	N/A N/A N/A N/A N/A Illinois EPA, Collinsville Regional Office & Madison County
1996 1997 1998 Inspection Contacts	N/A N/A N/A	1997, 1998 ar	N/A N/A N/A N/A Illinois EPA, Collinsville Regional Office & Madison County Environmental Department
1996 1997 1998 Inspection Contacts Owner	N/A N/A N/A N/A wnship	1997, 1998 ar	N/A N/A N/A N/A N/A Illinois EPA, Collinsville Regional Office & Madison County Environmental Department Operator Loren Madison
Wastes Ro 1996 1997 1998 Inspection Contacts Owner Nameoki To 4250 Highw Granite City	N/A N/A N/A N/A wnship ay 162	1997, 1998 ar	N/A N/A N/A N/A N/A Illinois EPA, Collinsville Regional Office & Madison County Environmental Department Operator

Randolph County Transfer Station

County	Randolph
Municipality	Sparta
Location	8384 Valley Steel Road
Location 🕿	618-433-2030
Hours of operation	Mon Fri.: 7 a.m 4 p.m.; Sat.: 7 a.m noon
Wastes accepted	Municipal, recyclables
Tipping fee	\$28.50/ton
Owner	Continental Waste Industries of Illinois Inc.*
Operator	Republic Industries Inc.

^{*}A subsidiary of Republic Industries Inc.

Facility Facts

Identification number	1570600020
Opened, year	1994
Facility acreage	26.5

Wastes Received: 1996, 1997, 1998

	Tons per year	Tons per day (average)
1996	20,880	80
1997	29,982	98
1998	41,046	139

Inspections

Facility inspected by Illinois EPA, Collinsville Regional Office

Contacts

Owner

Operator

Continental Waste Industries of Illinois Inc.* Rural Route 1, P.O. Box 750

DeSoto, Ill. 62924

2 618-867-2356

Republic Industries Inc. 110 SE 6th St., 28th Floor. Ft. Lauderdale, Fla. 33301

2 954-713-5200

^{*}A subsidiary of Republic Industries Inc., 1105 E. 6th St., 28th Floor, Fort Lauderdale, Fla. 33301 * 954-713-5200

		County	Madison
		Municipality	Wood River
		Location	15 Enviroway Parkway,
			Lewis & Clark Envirotech Business Park
		Location 🖀	N/A
		Hours of operation	Mon Fri.: 6:30 a.m 4:30 p.m.; Sat.: 6:30 a.m 2 p.m.
		Wastes accepted	Municipal waste, landscape waste, recyclables
		Tipping fee	N/A
		Owner	City of Wood River
		Operator	Norton Construction Co. dba Norton Environmental
Facility Fa	acts		
		Identification number	1191155069
		Opened, year	No operating permit has been issued
		Facility acreage	20
Woster D	200 trode 1006	1007 1009	
Wastes Re	eceived: 1996, 1 Tons per yea	•	Tons per day (average)
<u>-</u>	Tons per year		
1996	N/A		N/A
1997	N/A		N/A
1998	N/A		N/A
Inspection	ıs		
Inspection	IS	Facility inspected by	Illinois EPA, Collinsville Regional Office & Madison County Environmental Department
	as —	Facility inspected by	
Inspection Contacts Owner	ıs	Facility inspected by	Illinois EPA, Collinsville Regional Office & Madison County Environmental Department Operator
Contacts Owner		Facility inspected by	Environmental Department Operator
Contacts Owner City of Wood	d River	Facility inspected by	Operator Norton Construction Co. dba Norton Environmental
Contacts	d River 1 River Ave.	Facility inspected by	Environmental Department Operator

BFI Modern Landfill Compost Facility		
County	St. Clair	
Municipality	Belleville	
Location	3521 Centerville Ave.	
Location 2	618-235-9625	
Hours of operation	N/A	
Wastes Accepted	Grass, Leaves, Brush	
Owner	BFI Waste Systems of N. America Inc.	
Operator	BFI Waste Systems of N. America Inc.	

Facility Facts		
	Identification number	1630100022
	Date/Year Open - Date/Year Closed	5-2-96 -
	Permit Expires	12-19-02
	Facility Inspected By	St. Clair County Health Dept. & Illinois EPA, Collinsville
		Regional Office

Landscape Waste Received (cu. yds): 1997 & 1998			
	Grass	Leaves	Brush
	cu. yds.	cu. yds.	cu. yds.
1997	53,361	50,820	22,869
1998	44,507	42,388	19,075

Total Landscape Waste Received (tons): 1997 & 1998		
1997 tons per year	41,165	
1998 tons per year	34,334	
	,	

1998 Amounts Used/Sold (cubic yards)		
	Composted	Chipped/Shredded
Land Reclamation	0	0
Daily Landfill Cover	0	0
Final Landfill Cover	0	0
Landscaping	22,431	0
Land Application at Agronomic Rates	0	0
Other	0	0
TOTAL	22,431	0

Contacts Owner Operator BFI Waste Systems of N. America Inc. 3521 Centreville Ave. BFI Waste Systems of N. America Inc. 3521 Centreville Ave.

Belleville, Ill. 62223

1 618-235-9625

Belleville, Ill. 62223

2 618-235-9625

Centralia Landscape & Waste Recycling		
County	Marion	
Municipality	Centralia	
Location	N/A	
Location 2	N/A	
Hours of operation	N/A	
Wastes Accepted	Grass, Leaves	
Owner	City of Centralia, Public Works	
Operator	City of Centralia, Public Works	

Facility Facts		
	Identification number	1218020012
	Date/Year Open - Date/Year Closed	2-28-90 -
	Permit Expires	7-14-03
	Facility Inspected By	Illinois EPA, Collinsville Regional Office

Landsc	Landscape Waste Received (cu. yds): 1997 & 1998		
	Grass	Leaves	Brush
	cu. yds.	cu. yds.	cu. yds.
1997	130	45	0
1998	130	40	0

Total Landscape Waste Received (tons): 1997 & 1998		
1997 tons per year	61	
1998 tons per year	60	

1998 Amounts Used/Sold (cubic yards)		
	Composted	Chipped/Shredded
Land Reclamation	0	0
Daily Landfill Cover	0	0
Final Landfill Cover	0	0
Landscaping	17	0
Land Application at Agronomic Rates	0	0
Other	0	90
TOTAL	17	90

2 618-533-7644

Contacts Owner City of Centralia, Public Works 222 S. Poplar St. Centralia, Ill. 62801 Contacts Operator City of Centralia, Public Works 222 S. Poplar St. Centralia, Ill. 62801

2 618-533-7644

D & L Landfill Compost Facility (Inactive)

County	Bond
Municipality	Greenville
Location	Rural Route 3, Box 58
Location 🖀	618-664-2587
Hours of operation	N/A
Wastes Accepted	N/A
Owner	D & L Landfill Inc.
Operator	D & L Landfill Inc.

Facility Facts Identification number 0050050007 Date/Year Open - Date/Year Closed N/A Permit Expires 6-23-03* Facility Inspected By Illinois EPA, Collinsville Regional Office

Inactive 1996-1998, permit has not expired.

Landscape Waste Received (cu. yds): 1997 & 1998 Grass Leaves Brush cu. yds. cu. yds. cu. yds. 1997 N/A N/A N/A 1998 N/A N/A N/A

Total Landscape Waste Received (tons): 1997 & 1998

 1997 tons per year
 N/A

 1998 tons per year
 N/A

998 Amounts Used/Sold (cubic yards)		
	Composted	Chipped/Shredded
Land Reclamation	N/A	N/A
Daily Landfill Cover	N/A	N/A
Final Landfill Cover	N/A	N/A
Landscaping	N/A	N/A
Land Application at Agronomic Rates	N/A	N/A
Other	N/A	N/A
TOTAL	N/A	N/A

Contacts Owner Operator

 D & L Landfill Inc.
 D & L Landfill Inc.

 Rural Route 3, Box 58
 Rural Route 3, Box 58

 Greenville, Ill. 62246
 Greenville, Ill. 62246

 ☎ 618-663-2587
 ☎ 618-664-2587

County	St. Clair
Municipality	Madison
Location	601 Madison Road
Location 🖀	618-271-6788 Ext. 122
Hours of operation	Mon Fri.: 4 a.m 4 p.m.; Sat.: 5 a.m 2 p.m.
Wastes Accepted	Grass, Leaves, Brush
Owner	Waste Management of Illinois Inc.
Operator	Waste Management of Illinois Inc.

Facility Facts		
	Identification number	1630450001
	Date/Year Open - Date/Year Closed	4-16-90 -
	Permit Expires	4-1-01
	Facility Inspected By	St. Clair County Health Dept. & Illinois EPA, Collinsville
		Regional Office

Landscap	e Waste Received (cu. yds): 199	7 & 1998	
	Grass	Leaves	Brush
	cu. yds.	cu. yds.	cu. yds.
1997	23,620	11,812	23,620
1998	31,372	15,686	31,372

Amounts accepted were estimated to be 40% grass, 40% brush, and 20% leaves by volume.

Total Landscape Waste Received (tons): 1997 & 1998

1997 tons per year	14,763
1998 tons per year	20,392

1998 Amounts Used/Sold (cubic yards)

•	Composted	Chipped/Shredded
Land Reclamation	0	0
Daily Landfill Cover	78,430	0
Final Landfill Cover	0	0
Landscaping	0	0
Land Application at Agronomic Rates	0	0
Other	0	0
TOTAL	78,430	0

Contacts

Owner Operator

Waste Management of Illinois Inc.Waste Management of Illinois Inc.601 Madison Road601 Madison RoadEast St. Louis, Ill. 62201East St. Louis, Ill. 62201☎ 618-271-6788 x 122☎ 618-271-6788 x 122

Nashville Municipal Compost Facility	
County	Washington
Municipality	Nashville
Location	9384 N. Washington Road
Location 🖀	N/A
Hours of operation	N/A
Wastes Accepted	Grass, Leaves
Owner	City of Nashville
Operator	City of Nashville

Facility Facts		
	Identification number	1890300009
	Date/Year Open - Date/Year Closed	6-11-90 -
	Permit Expires	09-30-02
	Facility Inspected By	Illinois EPA, Collinsville Regional Office

Landsca	Landscape Waste Received (cu. yds): 1997 & 1998		
	Grass	Leaves	Brush
	cu. yds.	cu. yds.	cu. yds.
1997	933	1,932	0
1998	608	1,216	0

Total Landscape Waste Received (tons): 1997 & 1998 1997 tons per year 759 1998 tons per year 486

1998 Amounts Used/Sold (cubic yards)		
	Composted	Chipped/Shredded
Land Reclamation	0	0
Daily Landfill Cover	0	0
Final Landfill Cover	243	0
Landscaping	45	0
Land Application at Agronomic Rates	0	0
Other	89	0
TOTAL	377	0

Some compost given away to city residents.

Owner	Operator
Contact	S

 City of Nashville
 City of Nashville

 190 N. East Court St.
 190 N. East Court St.

 Nashville, Ill. 62263
 Nashville, Ill. 62263

 ☎ 618-327-8918
 ☎ 618-327-8918

Red Bud Composting Facility (Inactive)				
County	Randolph			
Municipality	Red Bud			
Location	N/A			
Location 🖀	N/A			
Hours of operation	N/A			
Wastes Accepted	Grass, Brush			
Owner	City of Red Bud, City Superintendent			
Operator	City of Red Bud, City Superintendent			

Facility Facts		
	Identification number	1570450002
Date/Year Open - Date/Year Closed		9-27-90 -
Permit Expires Permit application under review.		Permit application under review.
	Facility Inspected By	Illinois EPA, Collinsville Regional Office

Landscape Waste Received (cu. yds): 1997 & 1998				
	Grass	Leaves	Brush	
	cu. yds.	cu. yds.	cu. yds.	
1997	29	0	172	
1998	172	0	859	

Total Landscape Waste Received (tons): 1997 & 1998			
1997 tons per year	201		
1998 tons per year	155		

1998 Amounts Used/Sold (cubic yards)		
	Composted	Chipped/Shredded
Land Reclamation	0	0
Daily Landfill Cover	0	0
Final Landfill Cover	0	0
Landscaping	172	859
Land Application at Agronomic Rates	0	0
Other	0	0
TOTAL	172	859

Contacts Owner City of Red Bud, City Superintendent 200 E. Market City of Red Bud, City Superintendent 200 E. Market

 Red Bud, Ill. 62278
 Red Bud, Ill. 62278

 ☎ 618-282-3339 or 618-282-2315
 ☎ 618-282-3389 or 618-282-2315

Roxana Landfill Authority Compost Facility		
County Madison		
Municipality	Roxana	
Location	4600 Cahokia Creek Road	
Location 🖀	618-656-6912	
Hours of operation	Mon Fri.: 5 a.m 4 p.m.; Sat.: 7 a.m noon	
Wastes Accepted	Grass, Leaves, Brush	
Owner	Roxana Landfill Authority Inc.	
Operator	Roxana Landfill Authority Inc.	

Facility Facts		
	Identification number	1190250011
	Date/Year Open - Date/Year Closed	5-1-90 -
	Permit Expires	5-1-03
	Facility Inspected By	Madison County Environmental Dept. & Illinois EPA,
		Collinsville Regional Office

Landsca	Landscape Waste Received (cu. yds): 1997 & 1998		
	Grass	Leaves	Brush
	cu. yds.	cu. yds.	cu. yds.
1997	4,420	4,420	8,840
1998	6,200	4,741	7,295

Total Landscape Waste Received (tons): 1997 & 1998		
1997 tons per year	5,402	
1998 tons per year	5,306	

1998 Amounts Used/Sold (cubic yards)		
	Composted	Chipped/Shredded
Land Reclamation	0	0
Daily Landfill Cover	0	0
Final Landfill Cover	4,700	0
Landscaping	0	6,500
Land Application at Agronomic Rates	0	0
Other	5,100	0
TOTAL	9,800	6,500

Some composted landscape waste was mixed with intermediate cover.

Contacts

Owner Operator

Roxana Landfill Authority Inc. 4600 Cahokia Creek Road Roxana, Ill. 62084 618-656-6912 Roxana Landfill Authority Inc. 4600 Cahokia Creek Road Roxana, Ill. 62084 618-656-6912

Salem Municipal Landfill #2 Compost Facility		
County	Marion	
Municipality	Salem	
Location	East Lake Street	
Location 🖀	618-548-2222	
Hours of operation	Mon Fri.: 8 a.m 3 p.m.	
Wastes Accepted	Grass, Leaves, Brush	

City of Salem, Public Works

City of Salem, Public Works

Owner

Operator

Facility Facts		
	Identification number	1218130007
	Date/Year Open - Date/Year Closed	5-16-90 -
	Permit Expires	6-1-02
	Facility Inspected By	Illinois EPA, Collinsville Regional Office

Landsca	Landscape Waste Received (cu. yds): 1997 & 1998		
	Grass	Leaves	Brush
	cu. yds.	cu. yds.	cu. yds.
1997	296	591	99
1998	414	690	276

Total Landscape Waste Received (tons): 1997 & 1998 1997 tons per year 251 1998 tons per year 1,380

1998 Amounts Used/Sold (cubic yards)		
	Composted	Chipped/Shredded
Land Reclamation	0	0
Daily Landfill Cover	0	0
Final Landfill Cover	0	0
Landscaping	0	5
Land Application at Agronomic Rates	0	0
Other	0	0
TOTAL	0	0

2 618-548-2222

Contacts Owner City of Salem, Public Works 101 S. Broadway Salem, Ill. 62881 City of Salem, Public Works 101 S. Broadway Salem, Ill. 62881

2 618-548-2222

County	Madison
Municipality	Madison
Location	3399 W. Chain of Rocks Road
Location 🖀	618-797-0405
Hours of operation	Mon Fri.: 5 a.m 3 p.m.
Wastes Accepted	Grass, Leaves, Brush
Owner	Waste Management of Illinois Inc.
Operator	Waste Management of Illinois Inc.

Facility Facts		
	Identification number	1198010002
Da	te/Year Open - Date/Year Closed	4-17-90 -
	Permit Expires	6-30-00
	Facility Inspected By	Madison County Environmental Dept. & Illinois EPA,
		Collinsville Regional Office

Landscape Waste Received (cu. yds): 1997 & 1998						
	Grass	Leaves	Brush			
	cu. yds.	cu. yds.	cu. yds.			
1997	12,440	6,213	12,440			
1998	3,278	3,278	1,638			

Amounts accepted was estimated to be 40% grass, 40% brush, and 20% leaves by volume.

Total Landscape Waste Received (tons): 1997 & 1998

1997 tons per year	7,533
1998 tons per year	1,681

1998 Amounts Used/Sold (cubic yards)

•	Composted	Chipped/Shredded
Land Reclamation	0	0
Daily Landfill Cover	8,194	0
Final Landfill Cover	0	0
Landscaping	0	0
Land Application at Agronomic Rates	0	0
Other	0	0
TOTAL	8,194	0

Contacts

Owner Operator

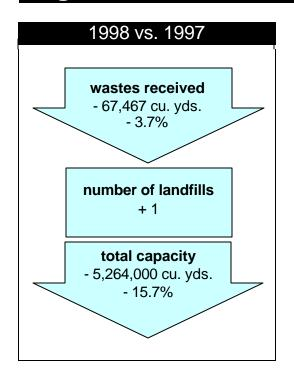
Waste Management of Illinois Inc. 3399 W. Chain of Rocks Road Granite City, Ill. 62040

2 618-797-0405

Waste Management of Illinois Inc. 3399 W. Chain of Rocks Road Granite City, Ill. 62040

2 618-797-0405

Landfills Transfer Stations Compost Facilities



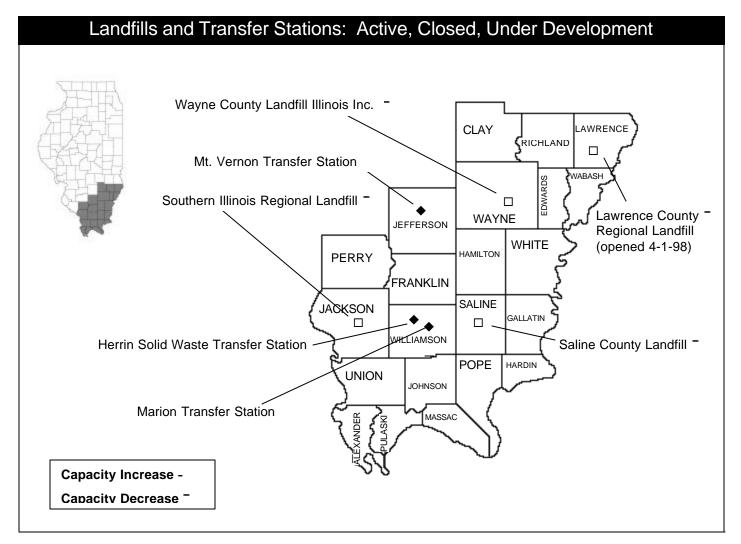
Region Seven's four active Landfills accepted almost 1.8 million gate cubic yards of wastes during 1998. This volume was 3.7 percent, or 67,467 gate cubic yards, less than 1997s total.

In terms of municipal wastes landfilled statewide, Region Seven received the least: four percent of 1998's total volume. Region Two (Chicago Metropolitan) took in the most: 35.7 percent.

Southern Illinois Regional Landfill, near DeSoto, dropped from tenth ranking in wastes received in 1997 to 19th in 1998, and accounted for nearly 50 percent of the wastes landfilled in the region during the year.

Of the more than 836,000 gate cubic yards of wastes received by Southern Illinois Regional in 1998, some 257,000 gate cubic yards, or 31 percent, came from Kentucky and Missouri.

Lawrence County Regional Landfill, Bridgeport the region's newest landfill, accepted about twenty percent of out-of-state wastes in 1998, from Indiana and Kentucky. The regional percentage of such wastes



is 17 percent, considerably less than Region Six (Metropolitan East St. Louis), where out-of-state wastes comprised 55 percent of total wastes landfilled.

Capacity dropped almost 16 percent

As of Jan. 1, 1999 the region's landfills reported a total capacity of 28.2 million gate cubic yards, for a 15.7 percent decrease in regional capacity, some 5.3 million gate cubic yards less than what was reported on Jan. 1, 1998.

New landfill opens in Lawrence County

Lawrence County Regional Landfill, in Bridgeport, opened its gates on April 1, 1998. The facility expects to operate for at least 20 years. The new landfill has an initial design capacity of 5.7 million airspace cubic yards, which is 1.1 million cubic yards less than Southern Illinois Regional Landfill's design capacity.

An inspector at Ambraw Valley Solid Waste Agency is responsible for scheduling check-up inspections to monitor adherence to state law. Their delegation agreement with the Agency was signed in August 1999.

No near-term landfill closings

No landfills are expected to close in Region Seven by the end of 2000. Southern Illinois Regional Landfill indicated it may close in 2007 however, the facility has since begun building a new area that could extend the landfill's life by 10 years.

Counties	22
Area (square miles)	8,421
Population (est.)	439,965
Landfill life expectancy	
Years remaining	16.0 •
Landfills	
Active in 1998	4
Opened in 1998	1
Open past 2001	4
Transfer Stations	
Active in 1998	3
Compost facilities	
Active in 1998	2

Total remaining capacity (from table below) divided by total wastes accepted. Tells how long the region may be served by local landfills at current disposal rates, barring capacity adjustments, until capacity is depleted.

Landfills: Wastes Accepted 1998; Remaining Capacities Jan. 1, 1999								
			Was	tes	Capa	city	Disp. Area	Close
	Municipality	County	Cu. Yds.	Rank ¹	Cu. Yds.	Rank 2	Acres	Year
new Lawrence County Regional	³ Bridgeport	Lawrence	226,320	40	9,350,000	23	42	2036
Saline County Landfill 4	Harrisburg	Saline	334,587	33	737,000	52	21	2001
Southern Illinois Regional Landfill *	DeSoto	Jackson	836,430	19	7,431,000	27	113	2007
Wayne County Landfill *	Fairfield	Wayne	365,560	32	10,644,000	20	83	2021
Totals			1,762,897		28,162,000			

Three landfills accepted out-of-state wastes during 1998, totaling 303,001 cubic yards, or 17% of the region's total.

¹ Standing among 58 landfills that accepted wastes during 1998.

² Standing among 56 landfills that reported capacity as of Jan. 1, 1999.

³ Site opened 4-1-98.

⁴ Local siting granted in 1997 for a 4.6 million cubic yard expansion that could extend landfill life by 21 years.

Questions and Complaints

Illinois EPA Region Seven field office personnel investigate reports of suspected illegal waste disposal, and inspect the region's landfills, transfer stations and compost facilities, except in Jackson, Perry, Lawrence, Richland and Wayne counties, where joint responsibility has been delegated to local authorities.

Questions or complaints concerning pollution control facilities, open dumping or other incidents should be directed to the office having jurisdiction over the site:

Illinois EPA 2309 W. Main St., Suite 116 Marion, III. 62959

Phone: 618-993-7200 Fax: 618-997-1281

Ambraw Valley Solid Waste Agency for Lawrence & Richland counties 777 State St., P.O. Box 62

Bridgeport, III. 62417 Phone: 618-945-7707 Fax: 618-945-7118

Jackson County Health Department

Box 307

Murphysboro, III. 62966

Phone: 618-684-3143, Ext. 138

Fax: 618-687-1255

Perry County Health Department 907 S. Main St., Box 49 Pickneyville, III. 62274

Phone: 618-357-5371, Ext. 124

Fax: 618-357-3190

Wayne County Health Department

Box 445

Fairfield, III. 62837 Phone: 618-842-5166 Fax: 618-842-3305 Saline County Landfill had estimated only five years of life remaining. In 1997, though, the facility received local siting approval for a 4.6 million cubic yard expansion, which could add 21 years of service life.

Three counties inspect facilities; investigate dumping

The Illinois EPA has delegated inspection authority to health departments in Jackson, Perry and Wayne counties. A new delegated agent is Ambraw Valley Solid Waste Agency on board in August 1999, inspecting the new Lawrence County Regional Landfill and several closed sites in Lawrence and Richland counties.

Delegation agreements authorize these agencies to conduct many of the duties that would otherwise have to be performed by the Illinois EPA field office: investigating and enforcing suspected violations of land pollution laws and reports of open dumping, and inspecting landfills, transfer stations and compost facilities permitted through the Agency's Bureau of Land. (Inspections also include industrial landfills, or monofills, and landfills that closed prior to 1996; these facilities are not included in this report.)

Transfer stations move nearly 80,000 more tons of wastes...

Even though transfer stations number only three, they nevertheless play an important role in such a large region having so few landfills. During 1998, these three facilities handled nearly 80,000 tons of municipal wastes, an amount equal to about five percent of wastes landfilled in Region Seven that year.

Transfer Stations: Wastes Handled 1998							
Municipality County Tons							
Herrin Solid Waste ¹	Herrin	Williamson	40,823				
Marion Transfer Station	Marion	Williamson	20,360				
Mt. Vernon Transfer Stn.	Mt. Vernon	Jefferson	17,450				
Total			78,633				
¹ Inactive since Dec. 1998.							

... and compost facilities also handled more waste

Two of the region's compost facilities reported handling a little less than 2000 tons of landscape waste, which translates to less than one percent of municipal wastes that entered Region Seven's landfills in 1997, a 500 ton increase from 1996.

Compost Facilities: Wastes Accepted 1998						
	Municipality	County	Tons			
Mt. Carmel ¹	Mt. Carmel	Wabash	928			
New Earth	Carterville	Williamson	891			
Total			1,819			
¹ Site inactive; permit applica	tion under review	٧.				

Average recycling rate is 11 percent

The Agency does not regulate recycling nor does it possess any mechanism to compel county recycling coordinators to respond to Agency surveys seeking seeking current recycling rates, or otherwise attest to the viability of local recycling programs.

Recycling rates in Southern Illinois were the lowest of all seven regions. Rates ranged from one percent to a high of 23 percent, yielding a multiyear average of 11 percent. Recycling rates in all other regions were in the 20 to 30 percent range, with the highest of these being 32 percent and the lowest 23 percent.

Thirteen of 22 counties in the region offered data prior to 1998. The average recycling rate for counties reporting 1998 data was above the region's multi-year average.◆

N	lunicipal V	Vastes	Recyc	led	
County	Estimated Population as of 7-1-98	Waste Ge	enerated PCD	<u>Waste</u> Tons	Recycled Percent
Alexander	10,585	10,585	5.8	463	4
Clay	14,450	12,778	4.7	2.989	23
Edwards	6,950	5,819	4.7	1,260	23
Franklin ¹	40,679	,	4.8	4,063	11
!	,	35,739	_	,	
Gallatin	6,909	3,783	3	3	1
Hamilton	8,621	N/A	N/A	N/A	N/A
Hardin	5,189	5,487	5.8	226	4
Jackson ^{1&2}	61,154	60,642	5.4	10,029	17
Jefferson	38,966	41,465	5.8	3,380	8
Johnson	13,074	13,153	5.8	484	4
Lawrence	15,622	13,114	4.6	1,698	13
Massac	15,420	15,428	5.8	642	4
Perry	21,368	16,430	4.2	1,847	11
Pope	4,681	6,826	5.8	191	4
Pulaski	7,209	7,492	5.8	328	4
Richland	16,843	14,111	4.6	1,793	13
Saline	26,551	14,536	3	2,441	17
Union	18,037	18,182	5.8	766	4
Wabash	12,731	14,518	6.1	2,955	20
Wayne	17,241	12,271	3.9	1,020	8
White	16,522	9,950	3.3	143	2
Williamson	61,163	47,595	4.4	4,965	9
Totals	439,965	379,904	4.7	41,686	11% ³

¹ Has residential recycling ordinance.

Municipal Waste Management Plans

The Solid Waste Planning and Recycling Act required all Illinois counties and the city of Chicago to develop, adopt and implement 20-year municipal waste management plans.

Plans include programs and recommendations to achieve solid waste management goals, which typically include waste reduction, recycling, incineration and landfilling as program options.

The law requires each plan to include a program designed to recycle 15 percent of municipal wastes by the end of the third year of the program and 25 percent of municipal wastes by the end of the fifth year, depending upon the availability of markets.

Every five years each plan must identify changes in planning areas, evaluate progress in plan implementation and, if necessary, revise plan recommendations and goals. The county also has the option of updating its solid waste generation rate. The plan is then submitted to the Illinois EPA for review and comment.

No five year plan updates have been adopted.

Questions concerning these plans and their availability should be directed to the appropriate local administrators listed in Appendix K.

Details concerning Region Seven landfills, transfer stations, and compost facilities follow on pages R7.6 through R7.14

² Has commercial recycling ordinance.

³ Regional average

Lawrence County Regional Landfill (new)

County	Lawrence
Municipality	Bridgeport
Location	Illinois Route 250, Road 550E
Location 🖀	888-936-9400
Hours of operation	MonFri.: 7 a.m 4 p.m.; Sat.: 7 a.m noon
Wastes accepted	Municipal, nonhazardous special
Tipping fee	\$30 per ton
Owner	Lawrence County Disposal Centre Inc.
Operator	S & S Grading of Illinois Inc.*

^{*}A subsidiary of Eastern Environmental Services Inc.

Facility Facts	
Identification number	1010100002
Design capacity, airspace cu.yds.	5,700,000
Total permitted landfill area, acres	75
Permitted disposal area, acres	42
Highest permitted elevation, feet (msl)	620
Leachate monitoring stations	1
Groundwater monitoring wells	23
Methane collection system	None
Years remaining, estimated by landfill	37
Date/year to open C date/year to close	4-1-98 - 2036

Wastes Received: 1996, 1997, 1998

	TOTAL WASTES ACCEPTED		OUT OF ST	OUT OF STATE WASTES ACCEPTED		
	gate cu. yds	tons	tons/day	gate cu/yds.	tons	% of total
1996	0	0	0	0	0	0
1997	0	0	0	0	0	0
1998	226,320	68,582	264	45,398	13,757	20
1997 State of Origin: N/A 1998 State of Origin: Indiana, Kentucky						

Remaining Capacities: Jan. 1, 1998, and Jan. 1, 1999

1998 certified gate cu. yds. (tons)	9,576,000*	(2,902,000)
1999 certified gate cu. yds. (tons)	9,350,000	(2,833,000)

^{*}Landfill certification form submitted 5-12-98, after landfill opened.

Audits and Inspections	
Solid Waste Mgt. Fees paid in 1998	\$69,286
Last audited by Illinois EPA	N/A
Facility inspected by	Illinois EPA, Marion Regional Office

Contacts

Owner Operator

Lawrence County Disposal Centre Inc.S & S Grading of Illinois Inc.*2628 Linwood DriveRural Route 3, Box 892, P.O. Box 147Vincennes, Ind. 47591Sumner, Ill. 62466☎ 812-886-5581☎ 888-936-9400

^{*}A subsidiary of Eastern Evironmental Services Inc., 110 Lee St. West, Charleston, W.Va. 25302 * 304-345-6911

Saline County Landfill

County	Saline
Municipality	Harrisburg
Location	5000 Whitesville Road
Location 🖀	N/A
Hours of operation	MonFri.: 7 a.m 4 p.m.; Sat.: 8 a.m 11 a.m.
Wastes accepted	Municipal, nonhazardous special
Tipping fee	\$32.02 per ton
Owner	Saline County Landfill Inc.*
Operator	Saline County Landfill Inc.

^{*}A subsidiary of USA Waste Services Inc./Waste Management Inc. Midwest

Facility Facts	
Identification number	1658080001
Design capacity, airspace cu.yds.	946,000
Total permitted landfill area, acres	30
Permitted disposal area, acres	21
Highest permitted elevation, feet (msl)	478
Leachate monitoring stations	7
Groundwater monitoring wells	35
Methane collection system	None
Years remaining, estimated by landfill	2
Date/year to open C date/year to close	9-16-83 - 2001

^{*}Local siting granted in 1997 for a 4.6-million-cubic- yard expansion that could extend landfill life by 21 years.

Wastes Received: 1996, 1997, 1998

	TOTAL WASTES ACCEPTED		OUT OF STATE WASTES ACCEPTED		ACCEPTED	
	gate cu. yds	tons	tons/day	gate cu/yds.	tons	% of total
1996	292,216	88,550	341	292	89	<1
1997	422,000	127,879	492	23	7	<1
1998	334,587	101,390	390	0	0	0

1997 State of Origin: Missouri 1998 State of Origin: Illinois only

Remaining Capacities: Jan. 1, 1998, and Jan. 1, 1999

1998 certified gate cu. yds. (tons)	946,000	(287,000)
1999 certified gate cu. yds. (tons)	737,000	(223,000)

Audits and Inspections	
Solid Waste Mgt. Fees paid in 1998	\$94,454
Last audited by Illinois EPA	2-10-98
Facility inspected by	Illinois EPA, Marion Regional Office

Contacts

Owner Operator

Saline County Landfill Inc.*Saline County Landfill Inc.5000 Whitesville Road5000 Whitesville RoadHarrisburg, Ill. 62946Harrisburg, Ill. 62946☎ 618-252-0237☎ 618-252-0237

^{*}A subsidiary of USA Waste Services Inc./Waste Management Inc. Midwest, 1001 Fannin, Suite 4000, Houston, Texas 77002 * 713-512-6200

Southern Illinois Regional Landfill

County	Jackson
Municipality	DeSoto
Location	1540 Landfill Road
Location 🖀	618-867-2356
Hours of operation	MonFri.: 6:30 a.m 4 p.m.; Sat.: 6:30 a.m noon
Wastes accepted	Municipal, nonhazardous special
Tipping fee	\$7.50 per cubic yard
Owner	Southern Illinois Regional Landfill Inc.*
Operator	Southern Illinois Regional Landfill Inc.

^{*}A subsidiary of Republic Industries Inc.

Facility Facts	
Identification number	0770200002
Design capacity, airspace cu.yds.	6,800,000*
Total permitted landfill area, acres	147
Permitted disposal area, acres	113
Highest permitted elevation, feet (msl)	525
Leachate monitoring stations	6
Groundwater monitoring wells	51
Methane collection system	Gas-to-energy (planned)
Years remaining, estimated by landfill	9
Date/year to open C date/year to close	1975 - 2007

^{*}Includes 4.4-million-cubic-yard area under construction, which is expected to extend landfill life by 10 years.

Wastes Received: 1996, 1997, 1998

TOTAL WASTES ACCEPTED		OUT OF STATE WASTES ACCEPTED		ACCEPTED_		
	gate cu. yds	tons	tons/day	gate cu/yds.	tons	% of total
1996	845,462	256,201	985	541,319	164,036	64
1997	1,076,890	326,330	1,255	272,012	82,428	25
1998	836,430	253,464	975	257,002	77,879	31

1997 State of Origin: Kentucky and Missouri 1998 State of Origin: Kentucky, Missouri

Remaining Capacities: Jan. 1, 1998, and Jan. 1, 1999

1998 certified gate cu. yds. (tons)	11,833,000	(3,586,000)
1999 certified gate cu. yds. (tons)	7,431,000	(2,252,000)

Audits and Inspections	
Solid Waste Mgt. Fees paid in 1998	\$238,383
Last audited by Illinois EPA	8-25-98
Facility inspected by	Jackson County Health Department & Ill. EPA, Marion Reg.
	Office

Contacts

Owner Operator

Southern Illinois Regional Landfill Inc.*

Southern Illinois Regional Landfill Inc.

1540 Landfill Road

DeSoto, Ill. 62924

618-867-2356

Southern Illinois Regional Landfill Inc.

1540 Landfill Road

DeSoto, Ill. 62924

618-867-2356

^{*}A subsidiary of Republic Industries Inc., 1105 E. 6th St., 28th Floor, Fort Lauderdale, Fla. 33301 * 954-713-5200

Wayne County Landfill, Ill. Inc.

County	Wayne
Municipality	Fairfield
Location	Illinois State Route 15 W, Rural Route 1
Location 🖀	N/A
Hours of operation	MonFri.: 7 a.m 3 p.m.; Sat.: 7 a.m 11 a.m.
Wastes accepted	Municipal, nonhazardous special
Tipping fee	\$26 per ton
Owner	Wayne County Landfill, Ill. Inc.*
Operator	Wayne County Landfill, Ill. Inc.*

^{*}A subsidiary of Allied Waste Industries Inc.

Facility Facts	
Identification number	1918040003
Design capacity, airspace cu.yds.	N/A
Total permitted landfill area, acres	183
Permitted disposal area, acres	83
Highest permitted elevation, feet (msl)	530
Leachate monitoring stations	4
Groundwater monitoring wells	32
Methane collection system	Flares (planned)
Years remaining, estimated by landfill	29
Date/year to open C date/year to close	1989 - 2021

Wastes Received: 1996, 1997, 1998

	TOTAL WASTES ACCEPTED		OUT OF STATE WASTES ACCEPTED_		ACCEPTED_	
	gate cu. yds	tons	tons/day	gate cu/yds.	tons	% of total
1996	348,345	105,559	295	696	211	<1
1997	331,474	100,447	386	1,684	510	1
1998	365,560	110,776	426	601	182	<1

1997 State of Origin:	Indiana, Missouri	1998 State of Origin:	Indiana

Remaining Capacities: Jan. 1, 1998, and Jan. 1, 1999

1998 certified gate cu. yds. (tons)	11,071,000	(3,355,000)
1999 certified gate cu. yds. (tons)	10,644,000	(3,225,000)

Audits and Inspections	
Solid Waste Mgt. Fees paid in 1998	\$98,937
Last audited by Illinois EPA	8-28-97
Facility inspected by	Wayne County Health Department & Ill. EPA, Marion Reg.
	Office

Contacts

Owner Operator

 Wayne County Landfill, Ill. Inc.*
 Wayne County Landfill, Ill. Inc.*

 P.O. Box 391
 P.O. Box 391

 Fairfield, Ill. 62837
 Fairfield, Ill. 62837

 ☎ 618-842-4294
 ☎ 618-842-4294

^{*}A subsidiary of Allied Waste Industries Inc., 15880 N. Greenway Hayden Loop, Suite 100, Scottsdale, Ariz. 85260 * 602-423-2946. Regional office: 13570 St. Charles Rock Road, Bridgeton, Mo. 63044 * 314-739-1919

County	Williamson
Municipality	Herrin
Location	Cemetery Road & College Street
Location 2	N/A
Hours of operation	Mon Fri.: 6 a.m 3 p.m.; Sat.: 8 a.m 11:30 a.m.
Wastes accepted	Municipal
Tipping fee	\$36.30/ton
Owner	City of Herrin
Operator	Southern Illinois Transfer Stations Inc.

*Inactive since Dec. 1998.

Facility Facts

Identification number	1990400014
Opened, year	1994
Facility acreage	3.4

Wastes Received: 1996, 1997, 1998

	Tons per year	Tons per day (average)
1996	54,810	211
1997	54,810	211
1998	40,823	145

Inspections

Facility inspected by Illinois EPA, Marion Regional Office

Contacts

OwnerOperatorCity of HerrinSouthern Illinois Transfer Stations Inc.300 N. Park Ave.716 Skyline Dr.Herrin, Ill. 62948Marion, Ill. 62959☎ 618-942-6166☎ 618-997-9561

Marion Transfer Station

County	Williamson
Municipality	Marion
Location	1410 W. Longstreet Road
Location 2	618-549-0422
Hours of operation	Mon Fri.: 8 a.m 4 p.m.; Sat.: 8 a.m noon
Wastes accepted	Municipal
Tipping fee	\$28.50/ton
Owner	City of Marion
Operator	Continental Waste Industries of Illinois Inc.*

^{*}A subsidiary of Republic Industries Inc.

Facility Facts

Identification number	1998560011
Opened, year	1987
Facility acreage	2.9

Wastes Received: 1996, 1997, 1998

	Tons per year	Tons per day (average)
1996	5,220	20
1997	10,923	36
1998	20,360	69

Inspections

Facility inspected by Illinois EPA, Marion Regional Office

Contacts

OwnerOperatorCity of MarionContinental Waste Industries of Illinois Inc.*100 Tower Square Plaza1540 Landfill RoadMarion, Ill. 62959DeSoto, Ill. 62954☎ 618-997-2592☎ 618-867-2356

^{*}A subsidiary of Republic Industries Inc., 450 E. Las Olas Blvd., Ft. Lauderdale, Fla. 33301 * 954-713-5200

Mt. Vernon Transfer Station

County	Jefferson
Municipality	Mt. Vernon
Location	1106 Rackaway
Location 🖀	618-242-3654
Hours of operation	Mon Fri.: 6 a.m 10 p.m.; Sat.: 7 a.m 1 p.m.
Wastes accepted	Municipal
Tipping fee	\$28.50/ton
Owner	Republic Services*
Operator	Continental Waste Industries of Illinois Inc.

^{*}A subsidiary of Republic Industries Inc.

Facility Facts

Identification number	0818100011
Opened, year	1985
Facility acreage	7.81

^{*}Restricted to wastes generated within Mt. Vernon's city limits.

Wastes Received: 1996, 1997, 1998

	Tons per year	Tons per day (average)
1996	20,880	80
1997	22,212	72
1998	17,450	59

Inspections

Facility inspected by Illinois EPA, Marion Regional Office

Contacts

Owner

Operator

Republic Services 110 S.E. 6th St., 28th Floor Ft. Lauderdale, Fla. 33301 \$\mathref{9}\$ 954-769-7200 Continental Waste Industries of Illinois Inc.

1540 Landfill Road DeSoto, Ill. 62954 ☎ 618-867-2356

^{*}A subsidiary of Republic Industries Inc., 110 S.E. 6th St., 28th Floor, Ft. Lauderdale, Fla. 33301 * 954-713-5200

Mt. Carmel Compost Facili	ty (Inactive)
---------------------------	---------------

County	Wabash
Municipality	Mt. Carmel
Location	220 S. Stadium Road
Location 🖀	618-262-4822
Hours of operation	N/A
Wastes Accepted	Grass, Leaves, Brush
Owner	City of Mt. Carmel
Operator	City of Mt. Carmel

Facility Facts		
	Identification number	1850200017
	Date/Year Open - Date/Year Closed	5-18-90 -
	Permit Expires	Permit application under review
	Facility Inspected By	Illinois FPA Marion Regional Office

Landscape Waste Received (cu. yds): 1997 & 1998			
	Grass	Leaves	Brush
	cu. yds.	cu. yds.	cu. yds.
1997	182	1,506	3,696
1998	184	1,300	4,083

Total Landscape Waste Received (tons): 1997 & 1998

1997 tons per year	910
1998 tons per year	928

1998 Amounts Used/Sold (cubic yards)		
	Composted	Chipped/Shredded
Land Reclamation	0	3,873
Daily Landfill Cover	0	0
Final Landfill Cover	0	0
Landscaping	157	176
Land Application at Agronomic Rates	1,183	0
Other	0	0
TOTAL	1,340	4,049

Contacts

Owner Operator

City of Mt. Carmel City of Mt. Carmel 219 Market St. 219 Market St. Mt. Carmel, Ill. 62863 Mt. Carmel, Ill. 62863 **2** 618-262-4822

2 618-262-4822

New Earth	
County	Williamson
Municipality	Carterville
Location	Route 3, Box 6A
Location T	618-985-5007
Hours of operation	N/A
Wastes Accepted	Grass, Leaves, Brush
Owner	New Earth
Operator	New Earth

Facility Facts		
	Identification number	1998520006
	Date/Year Open - Date/Year Closed	4-4-90 -
	Permit Expires	4-4-03
	Facility Inspected By	Illinois EPA, Marion Regional Office

Landscape Waste Received (cu. yds): 1997 & 1998					
	Grass	Leaves	Brush		
	cu. yds.	cu. yds.	cu. yds.		
1997	350	4,456	550		
1998	425	3,223	510		

Total Landscape Waste Received (tons): 1997 & 1998 1997 tons per year 1,114 891 1998 tons per year

1998 Amounts Used/Sold (cubic yards)		
	Composted	Chipped/Shredded
Land Reclamation	0	0
Daily Landfill Cover	0	0
Final Landfill Cover	0	0
Landscaping	320	0
Land Application at Agronomic Rates	0	0
Other	0	0
TOTAL	320	0

Contacts

Operator

New Earth New Earth Route 3, Box 6A Route 3, Box 6A Carterville, Ill. 62918 Carterville, Ill. 62918 **2** 618-985-5007 **2** 618-985-5007

Owner

Solid Waste Landfill Owners and Operators Alphabetic by Facility

Appendix A: Solid Wa	ste Landfi	II Owners and Operato	rs		
	Municipality	Owner	Operator	Status	Page
American Disp. Serv. Landfill	Bloomington	American Disposal Services of Illinois	American Disposal Services of Illinois		R4.6
Beecher Development Co. LF	Beecher	Beecher Development Co.	John Sexton Contractors Co.	IA	R2.9
BFI Modern Landfill	Belleville	BFI Wst. Stms. of North America Inc. ¹	BFI Wst. Stms. of North America Inc.	1 C	R6.6
Brickyard Disp. & Recyc.	Danville	Brickyard Disp. & Recyc. 3	Brickyard Disp. & Recyc. 3	A	R4.7
CDT Landfill	Joliet	CDT Landfill Corp.	CDT Landfill Corp.	A	R2.10
CID Recyc. & Disp. Facility #3	Chicago	Waste Management of Illinois Inc.	Waste Management of Illinois Inc.	A	R2.11
	Calumet City	-	-	A	R2.12
CID Recyc. & Disp. Facility #4 Clinton Landfill #2	Clinton	Waste Management of Illinois Inc. Clinton Landfill #2 Inc. 2	Waste Management of Illinois Inc. Clinton Landfill #2 Inc. 2	A	R4.8
		ERC/Coles County Landfill ³	ERC/Coles County Landfill ³		R4.9
Coles County Landfill	Charleston			A A	R4.9 R2.13
Community Landfill	Morris	City of Morris	Community Landfill Co.		
Congress Development Co. Landfill	Hillside	Congress Development Co.	John Sexton Sand & Gravel Corp.	A	R2.14
Cottonwood Hills RDF	Marissa	Village of Marissa	Waste Management of Illinois Inc.	UD	R6.7
Countryside Landfill	Grayslake	Countryside Landfill	Countryside Landfill	A	R2.15
D & L Landfill	Greenville	D & L Landfill Inc.	D & L Landfill Inc.	A	R6.8
DeKalb County Landfill	DeKalb	Waste Management of Illinois Inc.	Waste Management of Illinois Inc.	A 3	R1.6
Dixon/GROP Landfill #2	Dixon	City of Dixon	Allied Waste Industries of Illinois Inc.		R1.7
Envirofil of Illinois Landfill	Macomb	Envirofil of Illinois Inc.	Envirofil of Illinois Inc.	Α	R3.6
Environtech Landfill	Morris	Environtech Inc.	Environtech Inc.	Α	R2.16
Five Oaks Recyc. & Disp. Facility	Taylorville	Waste Management of Illinois Inc.	Waste Management of Illinois Inc.	Α	R5.6
Freeport Municipal Landfill #4	Freeport	City of Freeport	City of Freeport	Α	R1.8
Greene Valley Landfill	Naperville	Forest Preserve Dist. of DuPage Co.	Waste Management of Illinois Inc.	С	R2.17
Henry County Landfill #2	Atkinson	Atkinson Landfill Co.	Atkinson Landfill Co.	С	R3.7
Illinois Landfill	Hoopeston	Illinois Landfill Inc. 3	Illinois Landfill Inc. 3	Α	R4.10
Kankakee Recyc. & Disp. Facility	Chebanse	Waste Management of Illinois Inc.	Waste Management of Illinois Inc.	Α	R2.18
Knox County Landfill #3	Oneida	Knox County Landfill Committee	Knox County Landfill #3	Α	R3.8
Lake County Grading Co. LF	Libertyville	Lake County Grading Co.	Lake County Grading Co.	С	R2.19
Land & Lakes #3/Harbor View LF	Chicago	Stony Island Reclamation Co. 4	Land & Lakes Co.	С	R2.20
LandComp Landfill	Ottawa	LandComp Corp.	LandComp Corp.	N	R1.9
Landfill 33	Effingham	Landfill 33 Ltd.	Richard Deibel	Α	R4.11
Laraway Recyc. & Disp. Facility	Elwood	Waste Management of Illinois Inc.	Waste Management of Illinois Inc.	Α	R2.21
Lawrence County Regional LF	Bridgeport	Lawrence County Disposal Centre Inc.	S & S Grading of Illinois Inc. 5	Ν	R7.6
Lee County Landfill	Dixon	Lee County Landfill Inc. 3	Lee County Landfill Inc. 3	N	R1.10
Litchfield-Hillsboro Landfill	Litchfield	Litchfield-Hillsboro Landfill	Litchfield-Hillsboro Landfill	Α	R5.7
Livingston Landfill	Pontiac	American Disposal Services of Illinois	American Disposal Services of Illinois	Α	R4.12
Macon County Landfill	Decatur	Macon County Landfill Corp.	Macon County Landfill Corp.	Α	R4.13
Mallard Lake Landfill	Hanover Park	Forest Preserve Dist. of DuPage Co.	BFI Wst. Stms. of North America Inc.	¹ C	R2.22
Milam Recyc. & Disp. Facility	East St. Louis	Waste Management of Illinois Inc.	Waste Management of Illinois Inc.	Α	R6.9
Orchard Hills Landfill	Davis Junction	BFI Wst. Stms. of North America Inc. 1	BFI Wst. Stms. of North America Inc.	1 N	R1.11
Pekin Landfill	Pekin	Ron Boerema	Ron Boerema	С	R3.9
Peoria City/County Landfill #1	Edwards	City and County of Peoria	Peoria City/County Landfill Inc. 2	С	R3.10
Peoria City/County Landfill #2	Brimfield	City and County of Peoria	Waste Management of Illinois Inc.	N	R3.11
Peoria Disposal Co. #1	Peoria	Peoria Disposal Co.	Peoria Disposal Co.	Α	R3.12
Pike County Landfill	Baylis	Pike County Landfill Inc. ²	Pike County Landfill Inc. ²	A	R5.8
Prairie Hill Recycling and Disp. Facility	-	Whiteside County	Waste Management of Illinois Inc.	Α	R1.12
Quad Cities Landfill	Milan	BFI Wst. Stms. of North America Inc. ¹	BFI Wst. Stms. of North America Inc.		R3.13
RCS Landfill	Jerseyville	RCS Inc.	RCS Inc.	A	R5.9
River Bend Prairie Landfill	Dolton	Land & Lakes Co.	Land & Lakes Co.	A	R2.23
				_	
Rochelle Municipal Landfill #2	Dement Twp.	City of Rochelle	Rochelle Waste Disposal LLC	A	R1.13

	Municipality	Owner	Operator	Status	Page
Roxana Landfill Authority	Roxana	Roxana Landfill Authority Inc. 3	Roxana Landfill Authority Inc. 3	Α	R6.10
Salem Municipal Landfill #2	Salem	City of Salem	City of Salem	Α	R6.11
Saline County Landfill	Harrisburg	Saline County Landfill Inc. 7	Saline County Landfill Inc. 7	Α	R7.7
Sangamon Valley Landfill	Springfield	E.S.G. Watts Inc.	E.S.G. Watts Inc.	IA	R5.10
Settler's Hill Recyc. & Disp. Facility	Batavia	Kane County	Waste Management of Illinois Inc.	Α	R2.24
South Chain of Rocks RDF-Phase 2	Granite City	Waste Management of Illinois Inc.	Waste Management of Illinois Inc.	Α	R6.12
Southern Illinois Regional Landfill	DeSoto	Southern Illinois Regional Landfill Inc. 6	Southern Illinois Regional Landfill Inc.	6 A	R7.8
Spoon Ridge Landfill	Fairview	BFI Wst. Stms. of North America Inc. 1	BFI Wst. Stms. of North America Inc. 1	ΙΑ	R3.14
States Land Improvement #2	Ottawa	States Land Improvement Corp.	States Land Improvement Corp.	С	R1.14
Streator Area Landfill #3	Streator	Streator Area Landfill Inc. 3	Streator Area Landfill Inc. 3	Α	R4.14
Tazewell Recyc. & Disp. Facility	East Peoria	Waste Management of Illinois Inc.	Waste Management of Illinois Inc.	Α	R3.15
Upper Rock Island County Landfill	East Moline	Upper Rock Island County Landfill Inc.	Upper Rock Island County Landfill Inc.	³ A	R3.16
Watts Landfill	Taylor Ridge	E.S.G. Watts Inc.	E.S.G. Watts Inc.	ΙΑ	R3.17
Wayne County Landfill, Ill. Inc.	Fairfield	Wayne County Landfill, III. Inc. ³	Wayne County Landfill, Ill. Inc. 3	Α	R7.9
Western Lion Landfill	Charleston	Western Lion Ltd.	Western Lion Ltd.	С	R4.15
Wheatland Prairie RDF	Plainfield	Waste Management of Illinois Inc.	Waste Management of Illinois Inc.	Α	R2.25
Winnebago Reclamation Service	Rockford	Winnebago Reclamation Service Inc.	Winnebago Reclamation Service Inc.	Α	R1.15
Winthrop Harbor/BFI #1-Phase B	Zion	BFI Wst. Stms. of North America Inc. 1	BFI Wst. Stms. of North America Inc. 1	С	R2.26
Woodland Recyc. & Disp. Facility	South Elgin	Waste Management of Illinois Inc.	Waste Management of Illinois Inc.	Α	R2.27
Zion Landfill	Zion	BFI Wst. Stms. of North America Inc. ¹	BFI Wst. Stms. of North America Inc. ¹	N	R2.28

A = ActiveStatus:

C = Closed

IA = Inactive

N = New (opened in 1998)

UD = Under Development

⁴ An affiliate of Land & Lakes Co.

⁵ A subsidiary of Eastern Environmental Services Inc.

⁶ A subsidiary of Republic Industries Inc.

⁷ A subsidiary of USA Waste Services Inc./Waste Management Inc. Midwest

Solid Waste Landfill Owners and Operators Alphabetic by County

Appendix	B: Solid Waste La	andfill Owners and Operator	rs
County Municipality	Facility Identification No.	Owner	Operator
Bond Greenville	D & L Landfill 0050050001	D & L Landfill Inc. Rural Route 3, Box 59, 900 Willard St. Greenville, Ill. 62246 618-664-2587	D & L Landfill Inc. Rural Route 3, Box 59, 900 Willard St. Greenville, Ill. 62246 618-664-2587
Christian Taylorville	Five Oaks Recycling and Disposal Facility 0218160006	Waste Management of Illinois Inc. 890 E. 1500 N. Road Taylorville, Ill. 62568 217-824-3942	Waste Management of Illinois Inc. 890 E. 1500 N. Road Taylorville, Ill. 62568 217-824-3942
Coles Charleston	Coles County Landfill 0298050007	ERC/Coles County Landfill 601 E. Brickyard Road Danville, Ill. 61832 217-442-8139	ERC/Coles County Landfill West Illinois Route 316, P.O. Box 31 Charleston, Ill. 61920 217-354-7414
Coles Charleston	Western Lion Landfill 0298050006 (closed 1-20-96)	Western Lion Ltd. Box 682 Charleston, Ill. 61920 217-345-9505	Western Lion Ltd. Box 682 Charleston, Ill. 61920 217-345-9505
Cook Calumet City/ Chicago	CID Recycling and Disposal Facility #3 0316000030	Waste Management of Illinois Inc. P.O. Box 1309 Calumet City, Ill. 60409 773-646-3099	Waste Management of Illinois Inc. P.O. Box 1309 Calumet City, Ill. 60409 773-646-3099
Cook Calumet City/ Chicago	CID Recycling and Disposal Facility #4 0310390001	Waste Management of Illinois Inc. P.O. Box 1309 Calumet City, Ill. 60409 773-646-3099	Waste Management of Illinois Inc. P.O. Box 1309 Calumet City, Ill. 60409 773-646-3099
Cook Hillside	Congress Development Co. Landfill 0318170002	Congress Development Co. 1815 S. Wolf Road Hillside, Ill. 60162 708-547-3703	John Sexton Sand & Gravel Corp. 1815 S. Wolf Road Hillside, Ill. 60162 708-547-3703
Cook Chicago	Land & Lakes #3/ Harbor View Landfill 0316000034 (closed 10-16-98)	Stony Island Reclamation Co. 123 N. Northwest Highway, P.O. Box 778 Park Ridge, Ill. 60068 847-825-5000	Land & Lakes Co. 123 N. Northwest Highway, P.O. Box 778 Park Ridge, Ill. 60068 847-825-5000
Cook Dolton	River Bend Prairie Landfill 0310690003	Land & Lakes Co. 123 N. Northwest Highway, P.O. Box 778 Park Ridge, Ill. 60068 847-825-5000	Land & Lakes Co. 123 N. Northwest Highway, P.O. Box 778 Park Ridge, Ill. 60068 847-825-5000
DeKalb DeKalb	DeKalb County Landfill 0378020001	Waste Management of Illinois Inc. 18370 Somonauk Road DeKalb, Ill. 60115 815-758-6906	Waste Management of Illinois Inc. 18370 Somonauk Road DeKalb, Ill. 60115 815-758-6906
DeWitt Clinton	Clinton Landfill #2 0398080007	Clinton Landfill #2 Inc. P.O. Box 9071 Peoria, Ill. 61612 309-676-4893	Clinton Landfill #2 Inc. P.O. Box 9071 Peoria, Ill. 61612 309-676-4893
DuPage Naperville	Greene Valley Landfill 0438030001 (closed 8-31-96)	Forest Preserve Dist. of DuPage County 9 S. 610 Greene Road Naperville, III. 60565 630-904-1010	Waste Management of Illinois Inc. 9 S. 610 Greene Road Naperville, Ill. 60540 630-904-1010
DuPage Hanover Park	Mallard Lake Landfill 0438010004 (closed 3-9-99)	Forest Preserve Dist. of DuPage County 26 W. 580 Schick Road Hanover Park, III. 60103 630-894-9000	BFI Wst. Stms. of North America Inc. 26 W. 580 Schick Road Hanover Park, III. 60103 630-894-9000
Effingham Effingham	Landfill 33 0498100007	Landfill 33 Ltd. 715 S. First Effingham, III. 62401 217-342-2803	Richard Deibel 804 Glenwood Effingham, Ill. 62401 217-342-3747

Appendix B: Solid Waste Landfill Owners and Operators

0 1		Sperial B. Colla Waste Lan	dilli Owners and Operators
County Municipality	Facility Identification No.	Owner	Operator
Fulton Fairview	Spoon Ridge Landfill 0578080002 (inactive 6-30-98)	BFI Wst. Stms. of North America Inc. Route 1, Highway 97 North Fairview, Ill. 61432 309-778-2787	BFI Wst. Stms. of North America Inc. Route 1, Highway 97 North Fairview, III. 61432 309-778-2787
Grundy Morris	Community Landfill 0630600001	City of Morris 320 Wauponsee St. Morris, III. 60450 815-942-0103	Community Landfill Co. 13901 S. Ashland Ave. Riverdale, Ill. 60827 708-388-9910
Grundy Morris	Environtech Landfill 0638140002	Environtech Inc. 1800 N. Ashley Road Morris, Ill. 60450 815-942-1800	Environtech Inc. 1800 N. Ashley Road Morris, Ill. 60450 815-942-1800
Henry Atkinson	Henry County Landfill #2 0730200003 (closed since 6-16-97)	Atkinson Landfill Co. 200 N. Talman Ave. Chicago, Ill. 60612 773-638-7676	Atkinson Landfill Co. 200 N. Talman Ave. Chicago, Ill. 60612 773-638-7676
Jackson DeSoto	Southern Illinois Regional Landfill 0770200002	Southern Illinois Regional Landfill Inc. 1540 Landfill Road DeSoto, Ill. 62924 618-867-2356	Southern Illinois Regional Landfill Inc. 1540 Landfill Road DeSoto, Ill. 62924 618-867-2356
Jersey Jerseyville	RCS Landfill 0830250012	RCS Inc. 1336 Crystal Lake Road Jerseyville, Ill. 62052 618-656-6912	RCS Inc. 1336 W. Crystal Lake Road Jerseyville, Ill. 62052 618-656-6912
Kane Batavia	Settler's Hill Recycling and Disposal Facility 0890100009	Kane County 719 S. Batavia Ave. Geneva, III. 60134 630-208-5173	Waste Management of Illinois Inc. 1031 E. Fabyan Parkway Batavia, Ill. 60510 630-232-7664
Kane South Elgin	Woodland Recycling and Disposal Facility 0894830005	Waste Management of Illinois Inc. 7 N. 500 Route 25 South Elgin, Ill. 60177 630-232-7664	Waste Management of Illinois Inc. 7 N. 500 Route 25 South Elgin, Ill. 60177 630-232-7664
Kankakee Chebanse	Kankakee Recycling and Disposal Facility 0910550006	Waste Management of Illinois Inc. 6000 South Road Chebanse, Ill. 60922 815-937-5539	Waste Management of Illinois Inc. 6000 South Road Chebanse, Ill. 60922 815-937-5539
Knox Oneida	Knox County Landfill #3 0958160003	Knox County Landfill Committee Knox County Courthouse Galesburg, Ill. 61401 309-341-0901	Knox County Landfill #3 P.O. Box 407 Wataga, III. 61448 309-341-0901
Lake Grayslake	Countryside Landfill 0970250003	Countryside Landfill 31725 N. Route 83 Grayslake, Ill. 60030 847-223-2722	Countryside Landfill 31725 N. Route 83 Grayslake, Ill. 60030 847-223-2722
Lake Libertyville	Lake County Grading Co. Landfill 0970900001 (closed 8-22-96)	Lake County Grading Co. Routes 21 and 120, Box I Libertyville, III. 60048 847-362-2590	Lake County Grading Co. Routes 21 and 120, Box I Libertyville, Ill. 60048 847-362-2590
Lake Zion	Winthrop Harbor/ BFI #1 - Phase B 0978020001 (closed 7-18-97)	BFI Wst. Stms. of North America Inc. 701 Green Bay Road Zion, III. 60099 847-746-5777	BFI Wst. Stms. of North America Inc. 701 Green Bay Road Zion, III. 60099 847-746-5777
Lake Zion	Zion Landfill 0978020002 (opened 5-26-98)	BFI Wst. Stms. of North America Inc. 701 Green Bay Road Zion, III. 60099 847-731-5110	BFI Wst. Stms. of North America Inc. 701 Green Bay Road Zion, III. 60099 847-731-5110

Appendix	B: Solid Waste La	andfill Owners and Operator	S
County	Facility	•	
Municipality	Identification No.	Owner	Operator
LaSalle Ottawa	LandComp Landfill 0990808103	LandComp Corp. P.O. Box 520	LandComp Corp. P.O. Box 520
Ottawa	(new, opened 11-6-98)	Ottawa, III. 61350	Ottawa, Ill. 61350
		815-434-1808	815-434-1808
LaSalle	States Land	States Land Improvement Corp.	States Land Improvement Corp.
Ottawa	Improvement #2 0990800017	Box 520 Ottawa, III. 61350-0520	Box 520 Ottawa, III. 61350-0520
	(closed 9-18-97)	815-434-1808	815-434-1808
Lawrence	Lawrence County	Lawrence County Disposal Centre Inc.	S & S Grading of Illinois Inc.
Bridgeport	Regional Landfill	2628 Linwood Drive	Rural Route 3, Box 892, P.O. Box 147 Sumner, III. 62466
	1010100002 (opened 4-1-98)	Vincennes, Ind. 47591 812-886-5581	888-936-9400
Lee	Dixon/GROP Landfill #2	City of Dixon	Allied Waste Industries of Illinois Inc.
Dixon	1038010002	121 W. Second St.	1279 N. Bataan Road
	(closed, ceased accepting	Dixon, III. 61021	Dixon, III. 61021
	waste 12-23-98)	815-288-1485	815-288-4607
Lee Dixon	Lee County Landfill 1030205110	Lee County Landfill Inc. 1214 S. Bataan Road	Lee County Landfill Inc. 1214 S. Bataan Road
DIXOIT	(new, opened 11-11-98)	Dixon, III. 61021	Dixon, III. 61021
		815-288-4607	815-288-4607
Livingston	Livingston Landfill	American Disp. Services of Illinois Inc.	American Disp. Services of Illinois Inc.
Pontiac	1058210002	3837 West 127th St. Alsip, III. 60803	P.O. Box 646 Pontiac, III. 61764
		708-824-3060	815-844-3054
Livingston	Streator Area	Streator Area Landfill Inc.	Streator Area Landfill Inc.
Streator	Landfill #3 1054900003	211 Coalville Road Streator, Ill. 61364	211 Coalville Road Streator, Ill. 61364
	.00.00000	815-672-0097	815-672-0097
Macon	Macon County Landfill	Macon County Landfill Corp.	Macon County Landfill Corp.
Decatur	1158040008	Rural Route 8, Box 115, Hill Road Decatur, Ill. 62522	Rural Route 8, Box 115, Hill Road Decatur, Ill. 62522
		217-963-2976	217-963-2976
Madison	Roxana Landfill	Roxana Landfill Authority Inc.	Roxana Landfill Authority Inc.
Roxana	Authority 1190900002	4600 Cahokia Creek Road Roxana, III. 62025	4600 Cahokia Creek Road Roxana, Ill. 62084
	1130300002	618-656-6912	618-656-6912
Madison	South Chain of Rocks	Waste Management of Illinois Inc.	Waste Management of Illinois Inc.
Granite City	RDF-Phase 2	3399 W. Chain of Rocks Road	3399 W. Chain of Rocks Road
	1198010002	Granite City, Ill. 62040 618-271-6788 Ext. 122	Granite City, III. 62040 618-271-6788 Ext. 122
Marion	Salem Municipal Landfill	City of Salem	City of Salem
Salem	#2	101 S. Broadway	101 S. Broadway
	1218130007	Salem, III. 62881 618-548-2222	Salem, III. 62881 618-548-2222
McDonough	Envirofil of Illinois	Envirofil of Illinois Inc.	Envirofil of Illinois Inc.
Macomb	Landfill	13998 E. 1400th St., P.O. Box 375	13998 E. 1400th St., P.O. Box 375
	1098100003	Macomb, Ill. 61455 309-833-4779	Macomb, III. 61455 309-833-4779
McLean	American Disposal	American Disp. Services of Illinois Inc.	American Disp. Services of Illinois Inc.
Bloomington	Services of Bloomington	3837 West 127th St.	Rural Route 3
-	Landfill	Alsip, III. 60803	Bloomington, Ill. 61701
	1130200042	708-824-3060	309-828-3383
Montgomery Litchfield	Litchfield-Hillsboro Landfill	Litchfield-Hillsboro Landfill 2782 Landfill Trail	Litchfield-Hillsboro Landfill 2782 Landfill Trail
Littilleid	1358150007	Litchfield, III. 62056	Litchfield, III. 62056
		217-324-2811	217-324-2811

Appendix B: Solid Waste Landfill Owners and Operators

		ipperiuix B. Soliu vvaste Lai	ndfill Owners and Operators
County Municipality	Facility Identification No.	Owner	Operator
Ogle Davis Junction	Orchard Hills Landfill 1410175005 (new, opened 1-13-98)	BFI Wst. Stms. of North America Inc. 8290 Highway 251 Davis Junction, III. 61020 815-874-9000	BFI Wst. Stms. of North America Inc. 8290 Highway 251 Davis Junction, III. 61020 815-874-9000
Ogle Dement Twp.	Rochelle Municipal Landfill #2 1418030020	City of Rochelle Sixth Street & Fifth Avenue Rochelle, Ill. 61068 815-562-6772	Rochelle Waste Disposal LLC 1101 S. Seventh St. Rochelle, III. 61068 815-562-6718
Peoria Edwards	Peoria City/County Landfill #1 1438160002 (closed 4-10-98)	City and County of Peoria Joint Solid Waste Disposal Board 419 Fulton St., Room 307 Peoria, Ill. 61602 309-672-8537	Peoria City/County Landfill Inc. P.O. Box 9071 Peoria, Ill. 61612 309-676-4893
Peoria Brimfield	Peoria City/County Landfill #2 1438165003 (opened 3-9-98)	City and County of Peoria Joint Solid Waste Disposal Board 419 Fulton St., Room 307 Peoria, Ill. 61602 309-494-8800	Waste Management of Illinois Inc. 11501 W. Cottonwood Road Brimfield, Ill. 61517 309-694-0275
Peoria Peoria	Peoria Disposal Co. #1 1438120003	Peoria Disposal Co. 4700 N. Sterling Ave. Peoria, Ill. 61614 309-676-4893	Peoria Disposal Co. 4700 North Sterling Ave. Peoria, III. 61614 309-676-4893
Pike Baylis	Pike County Landfill 1498160001	Pike County Landfill Inc. 4700 North Sterling Avenue Peoria, Ill. 61612 309-676-4893	Pike County Landfill Inc. 4700 N. Sterling Avenue Peoria, Ill. 61612 309-676-4893
Rock Island Milan	Quad Cities Landfill 1610400007	BFI Wst. Stms. of North America Inc. 13606 Knoxville Road Milan, Ill. 61264 309-787-2303	BFI Wst. Stms. of North America Inc. 13606 Knoxville Road Milan, Ill. 61264 309-787-2303
Rock Island East Moline	Upper Rock Island County Landfill 1618100014	Upper Rock Island County Landfill Inc. 17201 20th Ave. North East Moline, Ill. 61244 309-496-2396	Upper Rock Island County Landfill Inc. 17201 20th Ave. North East Moline, Ill. 61244 309-496-2396
Rock Island Taylor Ridge	Watts Landfill 1618000001 (inactive 3-20-98)	E.S.G. Watts Inc. 8400 77th St. West Taylor Ridge, III. 61284 309-798-2266	E.S.G. Watts Inc. 8400 77th St. West Taylor Ridge, III. 61284 309-798-2266
Saline Harrisburg	Saline County Landfill 1658080001	Saline County Landfill Inc. 5000 Whitesville Road Harrisburg, Ill. 62946 618-252-0237	Saline County Landfill Inc. 5000 Whitesville Road Harrisburg, Ill. 62946 618-252-0237
Sangamon Springfield	Sangamon Valley Landfill 1678220037 (inactive since 2-27-95)	E.S.G. Watts Inc. 8400 77th St. West Taylor Ridge, III. 61284 309-798-2266	E.S.G. Watts Inc. 8400 77th St. West Taylor Ridge, III. 61284 309-798-2266
St. Clair Belleville	BFI Modern Landfill 1630100022 (closed 9-18-97)	BFI Wst. Stms. of North America Inc. 3521 Centreville Ave. Belleville, III. 62223 618-235-9625	BFI Wst. Stms. of North America Inc. 3521 Centreville Ave. Belleville, III. 62223 618-235-9625
St. Clair Marissa	Cottonwood Hills RDF 1630755017 (under development)	Village of Marissa 212 N. Main St. Marissa, III. 62257 618-295-9372	Waste Management of Illinois Inc. 3033 W. Butterfield Road Oak Brook, Ill. 60521 630-572-8800
St. Clair East St. Louis	Milam Recycling and Disposal Facility 1630450001	Waste Management of Illinois Inc. 601 Madison Road East St. Louis, Ill. 62201 618-271-6788 Ext. 122	Waste Management of Illinois Inc. 601 Madison Road East St. Louis, III. 62201 618-271-6788 Ext. 122

Appendix B: Solid Waste Landfill Owners and Operators **Facility** County Municipality Identification No. Owner Operator Stephenson Freeport Municipal City of Freeport City of Freeport Freeport Landfill #4 230 W. Stephenson St. 230 W. Stephenson St. 1770200015 Freeport, III. 61032 Freeport, III. 61032 815-235-8207 815-235-8207 **Tazewell Pekin Landfill** Ron Boerema Ron Boerema Pekin 1798050001 11916 Towerline Road 11916 Towerline Road (closed 11-18-98) Pekin, III. 61554 Pekin, III. 61554 309-348-3679 309-348-3679 **Tazewell** Tazewell Recycling and Waste Management of Illinois Inc. Waste Management of Illinois Inc. Fast Peoria 3550 E. Washington Street 3550 E. Washington Street **Disposal Facility** East Peoria, III. 61611 1798060004 East Peoria, III. 61611 309-694-0295 309-694-0295 **Brickyard Disposal and** Vermilion **Brickyard Disposal and Recycling Brickyard Disposal and Recycling** Danville Recycling P.O. Box 515 P.O. Box 515 1838040029 Danville, III. 61834 Danville, III. 61834 217-442-8139 217-431-3272 Illinois Landfill Illinois Landfill Inc. Illinois Landfill Inc. Vermilion 1830450009 P.O. Box 29 P.O. Box 29 Hoopeston Hoopeston, III. 60942 Hoopeston, III. 60942 217-283-6242 217-283-6242 Wayne Wayne County Landfill, Wayne County Landfill, III. Inc. Wayne County Landfill, III. Inc. Fairfield III. Inc. P.O. Box 391 P.O. Box 391 1918040003 Fairfield, III. 62837 Fairfield, III. 62837 618-842-4294 618-842-4294 Whiteside **Prairie Hill Recycling and Whiteside County** Waste Management of Illinois Inc. Morrison **Disposal Facility** 200 E. Knox St. 18762 Lincoln Road 1950350014 Morrison, III. 61270 Morrison, III. 61270 815-772-7654 630-232-7664 John Sexton Contractors Co. Will **Beecher Development** Beecher Development Co. Beecher Co. Landfill (inactive) 1815 S. Wolf Road 1815 S. Wolf Road 1978010001 Hillside, III. 60162 Hillside, III. 60162 708-449-1250 (closed 7-18-96; still 708-449-1250 reports capacity) Will **CDT Landfill** CDT Landfill Corp. **CDT Landfill Corp.** 2851 Mound Road 2851 Mound Road Joliet 1978170006 (to close May 1999) Joliet. III. 60436 Joliet, III. 60436 815-741-0736 815-741-0736 Will Laraway Recycling and Waste Management of Illinois Inc. Waste Management of Illinois Inc.

Disposal Facility Elwood 1970450002

21101 W. Laraway Road Elwood, III. 60421 815-727-6148

25244 W. 111th St.

Plainfield, III. 60544

Wheatland Prairie Plainfield **Recycling and Disposal**

Winnebago

Rockford

Facility 1978200004

Winnebago Reclamation

630-904-1010 Winnebago Reclamation Service Inc.

Waste Management of Illinois Inc.

Service 8403 Lindenwood Road 2018080001 Rockford, III. 61109 815-874-4806

21101 W. Laraway Road Elwood, III. 60421

815-727-6148

25244 W. 111th St.

630-904-1010

Plainfield, III. 60544

Winnebago Reclamation Service Inc.

Waste Management of Illinois Inc.

8403 Lindenwood Road Rockford, III. 61109 815-874-4806

Solid Waste Landfills Ranked by Wastes Received

1998

Appendix C: Solid Was	te Landfills	Ranked	by Was	tes Rece	ived:	1998	
	Municipality	County	Gate Cu. Yds.	Calculated Tons	Rank	Remarks	Page
Livingston Londfill							Page
Livingston Landfill Milam Recyc. & Disp. Facility	Pontiac East St. Louis	Livingston St. Clair	5,319,565 4,804,632	1,611,989 1,455,949	1 2	Expn. Granted 2-19-97 68% out-of-state waste	R4.12 R6.10
Mallard Lake Landfill	Hanover Park	DuPage	3,152,203	955,213	3	Closed 3-9-99	R2.22
Settler's Hill Recyc. & Disp. Facility	Batavia	Kane	3,050,916	924,520	4	C103eu 3-3-33	R2.24
Land & Lakes #3/Harbor View Landfill	Chicago	Cook	2,098,965	636,050	5	Closed 10-16-98	R2.20
Orchard Hills Landfill	Davis Junction	Ogle	1,412,146	427,923	6	New, opened 1-13-98	R1.11
Countryside Landfill	Grayslake	Lake	1,382,555	418,956	7		R2.15
Tazewell Recyc. & Disp. Facility	East Peoria	Tazewell	1,368,057	414,563	8		R3.15
Winnebago Reclamation Service	Rockford	Winnebago	1,283,676	388,993	9		R1.15
Woodland Recyc. & Disp. Facility	South Elgin	Kane	1,267,663	384,140	10		R2.27
Five Oaks Recyc. & Disp. Facility	Taylorville	Christian	1,107,761	335,758	11		R5.6
Macon County Landfill	Decatur	Macon	1,053,230	319,161	12	Expn. granted 6-1-98	R4.13
Wheatland Prairie RDF	Plainfield	VVill	1,008,693	305,665	13	Re-opened in June 1996	R2.25
Upper Rock Island County Landfill	East Moline	Rock Island	1,000,356	303,000	14		R3.16
Zion Landfill	Zion	Lake	964,685	292,329	15		R2.28
Roxana Landfill Authority	Roxana	Madison	925,832	280,555	16		R6.10
Quad Cities Landfill	Milan	Rock Island	863,650	261,712	17	50% out-of-state waste	R3.13
Congress Development Co. Landfill	Hillside	Cook	842,646	225,347	18	Nearing closure	R2.14
Southern Illinois Regional Landfill	DeSoto	Jackson	836,430	253,464	19	Class 440, 00, 00	R7.8
Dixon/GROP Landfill #2	Dixon	Lee	819,224	248,250	20	Closed 12-23-98	R1.7
Clinton Landfill #2	Clinton	DeWitt Vermilion	759,500	230,152	21 22		R4.8
Brickyard Disposal and Recycling Streator Area Landfill #3	Danville Streator		748,588 693,813	226,845 210,246	23		R4.7 R4.14
South Chain of Rocks RDF-Phase 2	Granite City	Livingston Madison	540,779	163,872	24		R6.12
CDT Landfill	Joliet	Will	507,000	153,636	25	Nearing closure	R2.10
Prairie Hill Recyc. & Disp. Facility	Morrison	Whiteside	467,307	141,608	26	Opened 8-26-96	R1.12
Litchfield-Hillsboro Landfill	Litchfield	Montgomery	439,899	133,303	27	Opened 0-20-90	R5.7
Environtech Landfill	Morris	Grundy	433,093	131,240	28	Expn. granted 11-26-97	R2.16
Peoria City/County Landfill #2	Brimfield	Peoria	387,154	117,319	29	New, opened 3-9-98	R3.11
Coles County Landfill	Charleston	Coles	381,136	115,496	30	Nearing closure	R4.9
Envirofil of Illinois Landfill	Macomb	McDonough	378,606	114,729	31		R3.6
Wayne County Landfill, III. Inc.	Fairfield	Wayne	365,560	110,776	32		R7.9
Saline County Landfill	Harrisburg	Saline	334,587	101,390	33		R7.7
Pike County Landfill	Baylis	Pike	305,745	92,650	34		R5.8
River Bend Prairie Landfill	Dolton	Cook	297,172	90,052	35	Expn. granted 10-21-98	R2.23
Kankakee Recyc. & Disp. Facility	Chebanse	Kankakee	288,212	87,337	36	County wastes only	R2.18
Knox County Landfill #3	Oneida	Knox	248,490	75,300	37		R3.8
Community Landfill	Morris	Grundy	248,125	75,189	38	Expn. under review	R2.13
DeKalb County Landfill	DeKalb	DeKalb	241,440	73,164	39	County wastes only	R1.6
Lawrence County Regional Landfill	Bridgeport	Lawrence	226,320	68,582	40		R7.6
Laraway Recyc. & Disp. Facility	Elwood	Will	221,879	67,236	41		R2.21
Illinois Landfill	Hoopeston	Vermilion	216,177	65,508	42	Expn. granted 2-24-98	R4.10
CID Recyc. & Disp. Facility #3	Chicago	Cook	194,718	59,005	43		R2.11
Rochelle Municipal Landfill #2	Dement Twp.	Ogle	181,500	55,000	44	Hannada	R1.13
Peoria Disposal Co. #1	Peoria	Peoria	160,008	48,487	45	Hazardous wastes only	R3.12
Landfill 33	Effingham	Effingham	138,555	41,986	46 47	Closed 4.10.00	R4.11
Peoria City/County Landfill #1 Lee County Landfill	Edwards Dixon	Peoria Lee	132,425 123,342	40,129 37,376	47 48	Closed 4-10-98 New, opened 11-11-98	R3.10 R1.10
Pekin Landfill	Pekin	Tazewell	100,682	30,510	49	Closed 11-18-98	R3.9
Watts Landfill	Taylor Ridge	Rock Island	99,704	30,213	50	Inactive since 3-20-98	R3.17
Freeport Municipal Landfill #4	Freeport	Stephenson	82,834	25,101	51		R1.8
RCS Landfill	Jerseyville	Jersey	76,568	23,202	52		R5.9
D & L Landfill	Greenville	Bond	72,446	21,953	53	Re-opened 10-31-97	R6.8
CID Recyc. & Disp. Facility #4	Chicago	Cook	49,946	15,135	54	Hazardous wastes only	R2.12
LandComp Landfill	Ottawa	LaSalle	48,611	14,185	55	New, opened 11-6-98	R1.9
Spoon Ridge Landfill	Fairview	Fulton	27,427	8,311	56	Inactive 6-30-98	R3.14
Salem Municipal Landfill #2	Salem	Marion	11,140	3,376	57	Expn. granted 6-2-97	R6.11
American Disp. Serv. Landfill	Bloomington	McLean	293	89	58		R4.6
Totals			44,793,666	13,543,225			
Averages							

Solid Waste Landfills Ranked by Remaining Capacities

Jan. 1, 1999

Appendix D: Solid Wast	e Landfills	Ranked	d by Ren		apaciti	es: Jan. 1, 199	99
	Municipality	County	Gate Cu. Yds.	Calculated Tons	Rank	Domarko	Dono
Spoon Ridge Landfill	Municipality Fairview	County Fulton	130,465,000	39,535,000	Rank 1	Remarks Inactive 6-30-98	Page R3.14
Livingston Landfill	Pontiac	Livingston	59,318,000	17,975,000	2	Expn. Granted 2-19-97	R4.12
Prairie Hill Recyc. & Disp. Facility	Morrison	Whiteside	55,735,000	16,889,000	3	Opened 8-26-96	R1.12
Orchard Hills Landfill	Davis Junction	Ogle	55,170,000	16,718,000	4	Oponiod 0 20 00	R1.11
Five Oaks Recyc. & Disp. Facility	Taylorville	Christian	36,029,000	10,918,000	5		R5.6
Lee County Landfill	Dixon	Lee	30,489,000	9,240,000	6	New, opened 11-11-98	R1.10
Countryside Landfill	Grayslake	Lake	24,062,000	7,292,000	7	rton, oponed i i i i oo	R2.15
Milam Recyc. & Disp. Facility	East St. Louis	St. Clair	24,050,000	7,288,000	8		R6.9
LandComp Landfill	Ottawa	LaSalle	23,031,000	6,979,000	9	New, opened 11-6-98	R1.9
Zion Landfill	Zion	Lake	22,732,000	6,888,000	10	New, opened 5-26-98	R2.28
Settler's Hill Recyc. & Disp. Facility	Batavia	Kane	22,517,000	6,823,000	11	11011, opolica o 20 00	R2.24
Illinois Landfill	Hoopeston	Vermilion	22,284,000	6,753,000	12	Expn. granted 2-24-98	R4.10
Brickyard Disposal and Recycling	Danville	Vermilion	21,753,000	6,592,000	13	Exprii grantou E E i oo	R4.7
Sangamon Valley Landfill	Springfield	Sangamon	18,928,000	5,736,000	14	Inactive 2-27-95	R5.10
Quad Cities Landfill	Milan	Rock Island	16,999,000	5,148,000	15	madivo 2 27 do	R3.13
Upper Rock Island County Landfill	East Moline	Rock Island	15,473,000	4,689,000	16		R3.16
River Bend Prairie Landfill	Dolton	Cook	12,851,000	3,894,000	17	Expn. granted 10-21-98	
Roxana Landfill Authority	Roxana	Madison	12,391,000	3,755,000	18	Expri. grantou 10 21 00	R6.10
Peoria City/County Landfill #2	Brimfield	Peoria	11,066,000	3,353,000	19		R3.11
Wayne County Landfill, Ill. Inc.	Fairfield	Wayne	10,644,000	3,225,000	20		R7.9
Macon County Landfill	Decatur	Macon	10,175,000	3,083,000	21	Expn. granted 6-1-98	R4.13
Environtech Landfill	Morris	Grundy	9,737,000	2,951,000	22	Expn. granted 11-26-97	
Lawrence County Regional Landfill	Bridgeport	Lawrence	9,350,000	2,833,000	23	New, opened 4-1-98	R7.6
Winnebago Reclamation Service	Rockford	Winnebago	9,285,000	2,814,000	24	New, opened 4-1-30	R1.15
D & L Landfill	Greenville	Bond	8,993,000	2,725,000	25	Re-opened 10-31-97	R6.8
Clinton Landfill #2	Clinton	DeWitt	7,624,000	2,310,000	26	ne opened to or or	R4.8
Southern Illinois Regional Landfill	DeSoto	Jackson	7,431,000	2,252,000	27	New area under const.	R7.8
Litchfield-Hillsboro Landfill	Litchfield	Montgomery	7,173,000	2,174,000	28	ivew area under const.	R5.7
Pike County Landfill	Baylis	Pike	6,787,000	2,057,000	29		R5.8
Woodland Recyc. & Disp. Facility	South Elgin	Kane	4,504,000	1,365,000	30		R2.27
Tazewell Recyc. & Disp. Facility	East Peoria	Tazewell	4,201,000	1,273,000	31		R3.15
DeKalb County Landfill	DeKalb	DeKalb	3,873,000	1,174,000	32	County wastes only	R1.6
South Chain of Rocks RDF-Phase 2	Granite City	Madison	3,840,000	1,164,000	33	County wastes only	R6.12
RCS Landfill	Jerseyville	Jersey	3,422,000	1,037,000	34		R5.9
Wheatland Prairie RDF	Plainfield	Will	2,808,000	851,000	35	Re-opened June 1996	R2.25
Kankakee Recyc. & Disp. Facility	Chebanse	Kankakee	2,702,000	819,000	36	County wastes only	R2.18
Rochelle Municipal Landfill #2	Dement Twp.	Ogle	1,862,000	564,000	37	County wastes only	R1.13
American Disp. Serv. Landfill	Bloomington	McLean	1,704,000	516,000	38		R4.6
Beecher Development Co. Landfill	Beecher	Will	1,611,000	488,000	39	Inactive 7-18-96	R2.9
Peoria Disposal Co. #1	Peoria	Peoria	1,566,000	475,000	40	Hazardous wastes only	R3.12
Envirofil of Illinois Landfill	Macomb	McDonough		447,000	41	riazardous wastes orily	R3.6
Streator Area Landfill #3	Streator	ŭ	1,474,000 1,384,000	419,000	42		R4.14
Community Landfill	Morris	Livingston Grundy	1,367,000	414,000	43	Expn. under review	R4.14
Landfill 33		-		413,000	43	Expri. under review	R4.11
	Effingham	Effingham	1,364,000				
Knox County Landfill #3	Oneida	Knox	1,271,000	385,000	45	Evan granted 0.007	R3.8
Salem Municipal Landfill #2	Salem	Marion	1,102,000	334,000	46 47	Expn. granted 6-2-97	R6.11
CID Recyc. & Disp. Facility #3	Chicago	Cook	1,066,000	323,000	47	Nooring closure	R2.11
Congress Development Co. Landfill	Hillside	Cook	1,052,000	319,000	48	Nearing closure	R2.14
CID Recyc. & Disp. Facility #4	Chicago	Cook	970,000	294,000	49	Hazardous wastes only	R2.12

Appendix D: Solid Wa	aste Land	fills Ranl	ked by R	Remainin	g Capa	cities: Jan. 1,	1999
	Municipality	County	Gate Cu. Yds.	Calculated Tons	Rank	Remarks	Page
Watts Landfill	Taylor Ridge	Rock Island	858,000	260,000	50	Inactive since 3-20-98	R3.17
Laraway Recyc. & Disp. Facility	Elwood	Will	740,000	224,000	51		R2.21
Saline County Landfill	Harrisburg	Saline	737,000	223,000	52		R7.7
Mallard Lake Landfill	Hanover Park	DuPage	536,000	162,000	53	Closed 3-9-99	R2.22
Coles County Landfill	Charleston	Coles	525,000	159,000	54	Nearing closure	R4.9
Freeport Municipal Landfill #4	Freeport	Stephenson	190,000	58,000	55		R1.8
CDT Landfill	Joliet	Will	86,000	26,000	56	Nearing closure	R2.10
Dixon/GROP Landfill #2	Dixon	Lee	0	0	N/A	Closed 12-23-98	R1.7
Land & Lakes #3/Harbor View LF	Chicago	Cook	0	0	N/A	Closed 10-16-98	R2.20
Pekin Landfill	Pekin	Tazewell	0	0	N/A	Closed 11-18-98	R3.9
Peoria City/County Landfill #1	Edwards	Peoria	0	0	N/A	Closed 4-10-98	R3.10
Totals			749,357,000	227,075,000			
Averages							

Solid Waste Transfer Station Owners and Operators

Alphabetic by Facility

Appendix E. Solid W	aste Trans	fer Station Owners and	l Operators		
	Municipality	Owner	Operator S	Status	Page
34th Street Mat'l. Recov. & Recyc.	Chicago	Chicago Department of Environment	Waste Management of Illinois Inc. ⁵	Α	R2.29
American Disp. Serv. TS	Bloomington	American Disposal Services of Illinois	American Disposal Services of Illinois	Α	R4.16
American Wood Recycling TS	Hoffman Estates	American Wood Recycling Inc.	American Wood Recycling Inc.	Α	R2.30
Apollo Disposal Service TS	Momence	Apollo Disposal Service 1	Apollo Disposal Service ¹	N	R2.31
Arc Disposal Co. Trans. Stn.	Mt. Prospect	Republic Services Inc.	Arc Disposal Co. Inc.	Α	R2.32
Area Disposal Transfer Station	Lincoln	Peoria Disposal Co.	Area Disposal	Α	R5.11
Banner-Western Trans. & Recycling	Rockdale	Waste Management of Illinois Inc. ⁵	Waste Management of Illinois Inc. 5	Α	R2.33
Best Lawns Trans. Stn.	Streamwood	Best Lawns Inc.	Best Lawns Inc.	Α	R2.34
Bethalto Waste Transfer Facility	Bethalto	Village of Bethalto, Public Works	Village of Bethalto, Public Works	Α	R6.13
BFI - Evanston Trans. Stn.	Evanston	BFI Waste Systems of North America ²	BFI Waste Systems of North America	² A	R2.35
BFI - Melrose Park Trans. Stn.	Melrose Park	BFI Waste Systems of North America ²	·	² N	R2.36
BFI - Northbrook Trans. Stn.	Northbrook	BFI Waste Systems of North America ²	•	² A	R2.37
BFI Wst. Stms. of North America	Chicago	BFI Waste Systems of North America ²	•		R2.38
Bloomington Bulk Transfer Station	Bloomington	City of Bloomington, Public Services	City of Bloomington, Public Services	N	R4.17
Calumet Transfer Station	Chicago	Liberty Waste Services of Illinois LLC ¹	Liberty Waste Services of Illinois LLC ¹	N	R2.39
CDT Transfer Mat'l. Recovery Facility	•	CDT Transfer Mat'l. Recovery Facility	CDT Transfer Mat'l. Recovery Facility	A	R2.40
Chicago Disposal Transfer Station	Chicago	Chicago Disposal Inc.	Chicago Disposal Inc.	A	R2.41
	•	Waste Management of Illinois Inc. ⁵			
CID Mat'l. Recovery & Recycling	Chicago	-	CID Mat'l. Recovery and Recycling	A	R2.42
Citiwaste Transfer Station	Joliet	Citiwaste Inc. 1	Citiwaste Inc. 1	Α	R2.43
City Transfer Systems	Chicago	Allied Waste Transportation ¹	National Waste Serv. Inc. ¹	A	R2.44
D & D Disposal Service TS	Chicago	Allied Waste Transportation ¹	National Waste Serv. Inc./Loop Trans.		R2.45
D & L Disposal Trans. Stn.	Greenville	D & L Disposal LLC	D & L Disposal LLC	Α	R6.14
DuKane Transfer Facility	West Chicago	Brazos Nationwide Properties LP	BFI Waste Systems of North America ²	NI.	R2.46
I	J	·		_	
DuPage Yard Waste Trans. Stn.	West Chicago	Bill Brown Enterprises	Bill Brown Enterprises	Α	R2.47
E.C. Rizzi & Assoc.	West Chicago Bolingbrook	Bill Brown Enterprises Joan Tameling	Bill Brown Enterprises E.C. Rizzi & Assoc. Inc.	A N	R2.47 R2.48
E.C. Rizzi & Assoc. Frank F. Kucera Co. Trans. Stn.	West Chicago Bolingbrook Cicero	Bill Brown Enterprises Joan Tameling Frank F. Kucera Co.	Bill Brown Enterprises E.C. Rizzi & Assoc. Inc. Frank F. Kucera Co.	A N A	R2.47 R2.48 R2.49
E.C. Rizzi & Assoc. Frank F. Kucera Co. Trans. Stn. Granite City Landscape Transfer	West Chicago Bolingbrook Cicero Granite City	Bill Brown Enterprises Joan Tameling Frank F. Kucera Co. Granite City, City of	Bill Brown Enterprises E.C. Rizzi & Assoc. Inc. Frank F. Kucera Co. Granite City Street Department	A N A N	R2.47 R2.48 R2.49 R6.15
E.C. Rizzi & Assoc. Frank F. Kucera Co. Trans. Stn. Granite City Landscape Transfer Great Lakes Disposal Trans. Stn.	West Chicago Bolingbrook Cicero Granite City Blue Island	Bill Brown Enterprises Joan Tameling Frank F. Kucera Co. Granite City, City of Great Lakes Disposal Inc.	Bill Brown Enterprises E.C. Rizzi & Assoc. Inc. Frank F. Kucera Co. Granite City Street Department Great Lakes Disposal Inc.	A N A	R2.47 R2.48 R2.49 R6.15 R2.50
E.C. Rizzi & Assoc. Frank F. Kucera Co. Trans. Stn. Granite City Landscape Transfer Great Lakes Disposal Trans. Stn. Groen Waste Trans. Stn.	West Chicago Bolingbrook Cicero Granite City Blue Island Blue Island	Bill Brown Enterprises Joan Tameling Frank F. Kucera Co. Granite City, City of Great Lakes Disposal Inc. Illinois Development Corp.	Bill Brown Enterprises E.C. Rizzi & Assoc. Inc. Frank F. Kucera Co. Granite City Street Department Great Lakes Disposal Inc. Allied Waste Industries Inc. 1	A N A N A	R2.47 R2.48 R2.49 R6.15 R2.50
E.C. Rizzi & Assoc. Frank F. Kucera Co. Trans. Stn. Granite City Landscape Transfer Great Lakes Disposal Trans. Stn. Groen Waste Trans. Stn. Groot Industries/Chicago TS	West Chicago Bolingbrook Cicero Granite City Blue Island Blue Island Chicago	Bill Brown Enterprises Joan Tameling Frank F. Kucera Co. Granite City, City of Great Lakes Disposal Inc. Illinois Development Corp. Groot Industries Inc.	Bill Brown Enterprises E.C. Rizzi & Assoc. Inc. Frank F. Kucera Co. Granite City Street Department Great Lakes Disposal Inc. Allied Waste Industries Inc. Groot Industries Inc.	A N A N A A	R2.47 R2.48 R2.49 R6.15 R2.50 R2.51 R2.52
E.C. Rizzi & Assoc. Frank F. Kucera Co. Trans. Stn. Granite City Landscape Transfer Great Lakes Disposal Trans. Stn. Groen Waste Trans. Stn. Groot Industries/Chicago TS Groot Industries/McCook TS	West Chicago Bolingbrook Cicero Granite City Blue Island Blue Island Chicago McCook	Bill Brown Enterprises Joan Tameling Frank F. Kucera Co. Granite City, City of Great Lakes Disposal Inc. Illinois Development Corp. Groot Industries Inc. Groot Industries Inc.	Bill Brown Enterprises E.C. Rizzi & Assoc. Inc. Frank F. Kucera Co. Granite City Street Department Great Lakes Disposal Inc. Allied Waste Industries Inc. Groot Industries Inc.	A N A A A A	R2.47 R2.48 R2.49 R6.15 R2.50 R2.51 R2.52 R2.53
E.C. Rizzi & Assoc. Frank F. Kucera Co. Trans. Stn. Granite City Landscape Transfer Great Lakes Disposal Trans. Stn. Groen Waste Trans. Stn. Groot Industries/Chicago TS Groot Industries/McCook TS Herrin Solid Waste Trans. Stn.	West Chicago Bolingbrook Cicero Granite City Blue Island Blue Island Chicago McCook Herrin	Bill Brown Enterprises Joan Tameling Frank F. Kucera Co. Granite City, City of Great Lakes Disposal Inc. Illinois Development Corp. Groot Industries Inc. Groot Industries Inc. City of Herrin	Bill Brown Enterprises E.C. Rizzi & Assoc. Inc. Frank F. Kucera Co. Granite City Street Department Great Lakes Disposal Inc. Allied Waste Industries Inc. Groot Industries Inc. Groot Industries Inc. Southern Illinois Trans. Stns. Inc.	A N A N A A A A	R2.47 R2.48 R2.49 R6.15 R2.50 R2.51 R2.52 R2.53 R7.10
E.C. Rizzi & Assoc. Frank F. Kucera Co. Trans. Stn. Granite City Landscape Transfer Great Lakes Disposal Trans. Stn. Groen Waste Trans. Stn. Groot Industries/Chicago TS Groot Industries/McCook TS Herrin Solid Waste Trans. Stn. Homewood Scavenger Service TS	West Chicago Bolingbrook Cicero Granite City Blue Island Blue Island Chicago McCook Herrin East Hazel Crest	Bill Brown Enterprises Joan Tameling Frank F. Kucera Co. Granite City, City of Great Lakes Disposal Inc. Illinois Development Corp. Groot Industries Inc. Groot Industries Inc. City of Herrin Homewood Scavenger Service Inc.	Bill Brown Enterprises E.C. Rizzi & Assoc. Inc. Frank F. Kucera Co. Granite City Street Department Great Lakes Disposal Inc. Allied Waste Industries Inc. Groot Industries Inc. Groot Industries Inc. Southern Illinois Trans. Stns. Inc. Homewood Scavenger Service Inc.	A N A N A A A A A A	R2.47 R2.48 R2.49 R6.15 R2.50 R2.51 R2.52 R2.53 R7.10 R2.54
E.C. Rizzi & Assoc. Frank F. Kucera Co. Trans. Stn. Granite City Landscape Transfer Great Lakes Disposal Trans. Stn. Groen Waste Trans. Stn. Groot Industries/Chicago TS Groot Industries/McCook TS Herrin Solid Waste Trans. Stn. Homewood Scavenger Service TS Kewanee Solid Waste Trans. Stn.	West Chicago Bolingbrook Cicero Granite City Blue Island Blue Island Chicago McCook Herrin East Hazel Crest Kewanee	Bill Brown Enterprises Joan Tameling Frank F. Kucera Co. Granite City, City of Great Lakes Disposal Inc. Illinois Development Corp. Groot Industries Inc. Groot Industries Inc. City of Herrin Homewood Scavenger Service Inc. City of Kewanee	Bill Brown Enterprises E.C. Rizzi & Assoc. Inc. Frank F. Kucera Co. Granite City Street Department Great Lakes Disposal Inc. Allied Waste Industries Inc. Groot Industries Inc. Groot Industries Inc. Southern Illinois Trans. Stns. Inc. Homewood Scavenger Service Inc. City of Kewanee	A N A A A A A A A	R2.47 R2.48 R2.49 R6.15 R2.50 R2.51 R2.52 R2.53 R7.10 R2.54 R3.18
E.C. Rizzi & Assoc. Frank F. Kucera Co. Trans. Stn. Granite City Landscape Transfer Great Lakes Disposal Trans. Stn. Groen Waste Trans. Stn. Groot Industries/Chicago TS Groot Industries/McCook TS Herrin Solid Waste Trans. Stn. Homewood Scavenger Service TS Kewanee Solid Waste Trans. Stn. Lake Forest Transfer Facility	West Chicago Bolingbrook Cicero Granite City Blue Island Blue Island Chicago McCook Herrin East Hazel Crest Kewanee Lake Forest	Bill Brown Enterprises Joan Tameling Frank F. Kucera Co. Granite City, City of Great Lakes Disposal Inc. Illinois Development Corp. Groot Industries Inc. Groot Industries Inc. City of Herrin Homewood Scavenger Service Inc. City of Kewanee City of Lake Forest	Bill Brown Enterprises E.C. Rizzi & Assoc. Inc. Frank F. Kucera Co. Granite City Street Department Great Lakes Disposal Inc. Allied Waste Industries Inc. Groot Industries Inc. Groot Industries Inc. Southern Illinois Trans. Stns. Inc. Homewood Scavenger Service Inc. City of Kewanee DK Recycling Systems Inc.	A N A A A A A A N N N A A A A A A A A A	R2.47 R2.48 R2.49 R6.15 R2.50 R2.51 R2.52 R2.53 R7.10 R2.54 R3.18 R2.55
E.C. Rizzi & Assoc. Frank F. Kucera Co. Trans. Stn. Granite City Landscape Transfer Great Lakes Disposal Trans. Stn. Groen Waste Trans. Stn. Groot Industries/Chicago TS Groot Industries/McCook TS Herrin Solid Waste Trans. Stn. Homewood Scavenger Service TS Kewanee Solid Waste Trans. Stn. Lake Forest Transfer Facility Land & Lakes Transfer Station	West Chicago Bolingbrook Cicero Granite City Blue Island Blue Island Chicago McCook Herrin East Hazel Crest Kewanee Lake Forest Chicago	Bill Brown Enterprises Joan Tameling Frank F. Kucera Co. Granite City, City of Great Lakes Disposal Inc. Illinois Development Corp. Groot Industries Inc. Groot Industries Inc. City of Herrin Homewood Scavenger Service Inc. City of Kewanee City of Lake Forest Land & Lakes Co.	Bill Brown Enterprises E.C. Rizzi & Assoc. Inc. Frank F. Kucera Co. Granite City Street Department Great Lakes Disposal Inc. Allied Waste Industries Inc. Groot Industries Inc. Groot Industries Inc. Southern Illinois Trans. Stns. Inc. Homewood Scavenger Service Inc. City of Kewanee DK Recycling Systems Inc. Land & Lakes Co.	A N A A A A A A N UD	R2.47 R2.48 R2.49 R6.15 R2.50 R2.51 R2.52 R2.53 R7.10 R2.54 R3.18 R2.55 R2.56
E.C. Rizzi & Assoc. Frank F. Kucera Co. Trans. Stn. Granite City Landscape Transfer Great Lakes Disposal Trans. Stn. Groen Waste Trans. Stn. Groot Industries/Chicago TS Groot Industries/McCook TS Herrin Solid Waste Trans. Stn. Homewood Scavenger Service TS Kewanee Solid Waste Trans. Stn. Lake Forest Transfer Facility Land & Lakes Transfer Station Land Restoration Products TS	West Chicago Bolingbrook Cicero Granite City Blue Island Blue Island Chicago McCook Herrin East Hazel Crest Kewanee Lake Forest Chicago Lake Bluff	Bill Brown Enterprises Joan Tameling Frank F. Kucera Co. Granite City, City of Great Lakes Disposal Inc. Illinois Development Corp. Groot Industries Inc. Groot Industries Inc. City of Herrin Homewood Scavenger Service Inc. City of Kewanee City of Lake Forest Land & Lakes Co. MBL Development	Bill Brown Enterprises E.C. Rizzi & Assoc. Inc. Frank F. Kucera Co. Granite City Street Department Great Lakes Disposal Inc. Allied Waste Industries Inc. Groot Industries Inc. Groot Industries Inc. Southern Illinois Trans. Stns. Inc. Homewood Scavenger Service Inc. City of Kewanee DK Recycling Systems Inc. Land & Lakes Co. DK Recycling Systems Inc.	A N A A A A A A U D A	R2.47 R2.48 R2.49 R6.15 R2.50 R2.51 R2.52 R2.53 R7.10 R2.54 R3.18 R2.55 R2.56 R2.57
E.C. Rizzi & Assoc. Frank F. Kucera Co. Trans. Stn. Granite City Landscape Transfer Great Lakes Disposal Trans. Stn. Groen Waste Trans. Stn. Groot Industries/Chicago TS Groot Industries/McCook TS Herrin Solid Waste Trans. Stn. Homewood Scavenger Service TS Kewanee Solid Waste Trans. Stn. Lake Forest Transfer Facility Land & Lakes Transfer Station Land Restoration Products TS Liberty Waste/McCook Trans. Stn.	West Chicago Bolingbrook Cicero Granite City Blue Island Blue Island Chicago McCook Herrin East Hazel Crest Kewanee Lake Forest Chicago Lake Bluff McCook	Bill Brown Enterprises Joan Tameling Frank F. Kucera Co. Granite City, City of Great Lakes Disposal Inc. Illinois Development Corp. Groot Industries Inc. Groot Industries Inc. City of Herrin Homewood Scavenger Service Inc. City of Kewanee City of Lake Forest Land & Lakes Co. MBL Development Allied Waste Transportation ¹	Bill Brown Enterprises E.C. Rizzi & Assoc. Inc. Frank F. Kucera Co. Granite City Street Department Great Lakes Disposal Inc. Allied Waste Industries Inc. Groot Industries Inc. Groot Industries Inc. Southern Illinois Trans. Stns. Inc. Homewood Scavenger Service Inc. City of Kewanee DK Recycling Systems Inc. Land & Lakes Co. DK Recycling Systems Inc. Liberty Waste Transfer	A N A A A A A A N UD A N	R2.47 R2.48 R2.49 R6.15 R2.50 R2.51 R2.52 R2.53 R7.10 R2.54 R3.18 R2.55 R2.56 R2.57
E.C. Rizzi & Assoc. Frank F. Kucera Co. Trans. Stn. Granite City Landscape Transfer Great Lakes Disposal Trans. Stn. Groen Waste Trans. Stn. Groot Industries/Chicago TS Groot Industries/McCook TS Herrin Solid Waste Trans. Stn. Homewood Scavenger Service TS Kewanee Solid Waste Trans. Stn. Lake Forest Transfer Facility Land & Lakes Transfer Station Land Restoration Products TS Liberty Waste/McCook Trans. Stn. Marion Transfer Station	West Chicago Bolingbrook Cicero Granite City Blue Island Blue Island Chicago McCook Herrin East Hazel Crest Kewanee Lake Forest Chicago Lake Bluff McCook Marion	Bill Brown Enterprises Joan Tameling Frank F. Kucera Co. Granite City, City of Great Lakes Disposal Inc. Illinois Development Corp. Groot Industries Inc. Groot Industries Inc. City of Herrin Homewood Scavenger Service Inc. City of Kewanee City of Lake Forest Land & Lakes Co. MBL Development Allied Waste Transportation ¹ City of Marion	Bill Brown Enterprises E.C. Rizzi & Assoc. Inc. Frank F. Kucera Co. Granite City Street Department Great Lakes Disposal Inc. Allied Waste Industries Inc. Groot Industries Inc. Groot Industries Inc. Southern Illinois Trans. Stns. Inc. Homewood Scavenger Service Inc. City of Kewanee DK Recycling Systems Inc. Land & Lakes Co. DK Recycling Systems Inc. Liberty Waste Transfer Continental Waste Ind. of Illinois Inc. 3	A N A A A A A A N UD A N A	R2.47 R2.48 R2.49 R6.15 R2.50 R2.51 R2.52 R2.53 R7.10 R2.54 R3.18 R2.55 R2.56 R2.57 R2.58 R7.11
E.C. Rizzi & Assoc. Frank F. Kucera Co. Trans. Stn. Granite City Landscape Transfer Great Lakes Disposal Trans. Stn. Groen Waste Trans. Stn. Groot Industries/Chicago TS Groot Industries/McCook TS Herrin Solid Waste Trans. Stn. Homewood Scavenger Service TS Kewanee Solid Waste Trans. Stn. Lake Forest Transfer Facility Land & Lakes Transfer Station Land Restoration Products TS Liberty Waste/McCook Trans. Stn. Marion Transfer Station MDI Environmental Systems TS	West Chicago Bolingbrook Cicero Granite City Blue Island Blue Island Chicago McCook Herrin East Hazel Crest Kewanee Lake Forest Chicago Lake Bluff McCook Marion Lanark	Bill Brown Enterprises Joan Tameling Frank F. Kucera Co. Granite City, City of Great Lakes Disposal Inc. Illinois Development Corp. Groot Industries Inc. Groot Industries Inc. City of Herrin Homewood Scavenger Service Inc. City of Kewanee City of Lake Forest Land & Lakes Co. MBL Development Allied Waste Transportation ¹ City of Marion Moring Disposal Inc.	Bill Brown Enterprises E.C. Rizzi & Assoc. Inc. Frank F. Kucera Co. Granite City Street Department Great Lakes Disposal Inc. Allied Waste Industries Inc. Groot Industries Inc. Groot Industries Inc. Southern Illinois Trans. Stns. Inc. Homewood Scavenger Service Inc. City of Kewanee DK Recycling Systems Inc. Land & Lakes Co. DK Recycling Systems Inc. Liberty Waste Transfer Continental Waste Ind. of Illinois Inc. MDI Environmental Systems	A N A A A A A A N UD A N A A	R2.47 R2.48 R2.49 R6.15 R2.50 R2.51 R2.52 R2.53 R7.10 R2.54 R3.18 R2.55 R2.56 R2.57 R2.58 R7.11
E.C. Rizzi & Assoc. Frank F. Kucera Co. Trans. Stn. Granite City Landscape Transfer Great Lakes Disposal Trans. Stn. Groen Waste Trans. Stn. Groot Industries/Chicago TS Groot Industries/McCook TS Herrin Solid Waste Trans. Stn. Homewood Scavenger Service TS Kewanee Solid Waste Trans. Stn. Lake Forest Transfer Facility Land & Lakes Transfer Station Land Restoration Products TS Liberty Waste/McCook Trans. Stn. Marion Transfer Station	West Chicago Bolingbrook Cicero Granite City Blue Island Blue Island Chicago McCook Herrin East Hazel Crest Kewanee Lake Forest Chicago Lake Bluff McCook Marion Lanark	Bill Brown Enterprises Joan Tameling Frank F. Kucera Co. Granite City, City of Great Lakes Disposal Inc. Illinois Development Corp. Groot Industries Inc. Groot Industries Inc. City of Herrin Homewood Scavenger Service Inc. City of Kewanee City of Lake Forest Land & Lakes Co. MBL Development Allied Waste Transportation ¹ City of Marion	Bill Brown Enterprises E.C. Rizzi & Assoc. Inc. Frank F. Kucera Co. Granite City Street Department Great Lakes Disposal Inc. Allied Waste Industries Inc. Groot Industries Inc. Groot Industries Inc. Southern Illinois Trans. Stns. Inc. Homewood Scavenger Service Inc. City of Kewanee DK Recycling Systems Inc. Land & Lakes Co. DK Recycling Systems Inc. Liberty Waste Transfer Continental Waste Ind. of Illinois Inc. MDI Environmental Systems Waste Management of Illinois Inc. 5	A N A A A A A A N UD A N A	R2.47 R2.48 R2.49 R6.15 R2.50 R2.51 R2.52 R2.53 R7.10 R2.54 R3.18 R2.55 R2.56 R2.57 R2.58 R7.11
E.C. Rizzi & Assoc. Frank F. Kucera Co. Trans. Stn. Granite City Landscape Transfer Great Lakes Disposal Trans. Stn. Groen Waste Trans. Stn. Groot Industries/Chicago TS Groot Industries/McCook TS Herrin Solid Waste Trans. Stn. Homewood Scavenger Service TS Kewanee Solid Waste Trans. Stn. Lake Forest Transfer Facility Land & Lakes Transfer Station Land Restoration Products TS Liberty Waste/McCook Trans. Stn. Marion Transfer Station MDI Environmental Systems TS Medill Mat'l. Recov. & Recyc. Facility Mendota Solid Waste Trans. Stn.	West Chicago Bolingbrook Cicero Granite City Blue Island Blue Island Chicago McCook Herrin East Hazel Crest Kewanee Lake Forest Chicago Lake Bluff McCook Marion Lanark Chicago Mendota	Bill Brown Enterprises Joan Tameling Frank F. Kucera Co. Granite City, City of Great Lakes Disposal Inc. Illinois Development Corp. Groot Industries Inc. Groot Industries Inc. City of Herrin Homewood Scavenger Service Inc. City of Kewanee City of Lake Forest Land & Lakes Co. MBL Development Allied Waste Transportation ¹ City of Marion Moring Disposal Inc. Chicago Department of Environment City of Mendota	Bill Brown Enterprises E.C. Rizzi & Assoc. Inc. Frank F. Kucera Co. Granite City Street Department Great Lakes Disposal Inc. Allied Waste Industries Inc. Groot Industries Inc. Groot Industries Inc. Southern Illinois Trans. Stns. Inc. Homewood Scavenger Service Inc. City of Kewanee DK Recycling Systems Inc. Land & Lakes Co. DK Recycling Systems Inc. Liberty Waste Transfer Continental Waste Ind. of Illinois Inc. MDI Environmental Systems Waste Management of Illinois Inc. End. Associated inc. Waste Management of Illinois Inc. Material Waste Management of Illinois Inc.	A N A A A A A A N UD A N A A	R2.47 R2.48 R2.49 R6.15 R2.50 R2.51 R2.52 R2.53 R7.10 R2.54 R3.18 R2.55 R2.56 R2.57 R2.58 R7.11 R1.16 R2.59 R1.17
E.C. Rizzi & Assoc. Frank F. Kucera Co. Trans. Stn. Granite City Landscape Transfer Great Lakes Disposal Trans. Stn. Groot Industries/Chicago TS Groot Industries/McCook TS Herrin Solid Waste Trans. Stn. Homewood Scavenger Service TS Kewanee Solid Waste Trans. Stn. Lake Forest Transfer Facility Land & Lakes Transfer Station Land Restoration Products TS Liberty Waste/McCook Trans. Stn. Marion Transfer Station MDI Environmental Systems TS Medill Mat'l. Recov. & Recyc. Facility Mendota Solid Waste Trans. Stn. Monmouth Municipal Trans. Stn.	West Chicago Bolingbrook Cicero Granite City Blue Island Blue Island Chicago McCook Herrin East Hazel Crest Kewanee Lake Forest Chicago Lake Bluff McCook Marion Lanark Chicago	Bill Brown Enterprises Joan Tameling Frank F. Kucera Co. Granite City, City of Great Lakes Disposal Inc. Illinois Development Corp. Groot Industries Inc. Groot Industries Inc. City of Herrin Homewood Scavenger Service Inc. City of Kewanee City of Lake Forest Land & Lakes Co. MBL Development Allied Waste Transportation ¹ City of Marion Moring Disposal Inc. Chicago Department of Environment City of Mendota City of Monmouth	Bill Brown Enterprises E.C. Rizzi & Assoc. Inc. Frank F. Kucera Co. Granite City Street Department Great Lakes Disposal Inc. Allied Waste Industries Inc. Groot Industries Inc. Groot Industries Inc. Southern Illinois Trans. Stns. Inc. Homewood Scavenger Service Inc. City of Kewanee DK Recycling Systems Inc. Land & Lakes Co. DK Recycling Systems Inc. Liberty Waste Transfer Continental Waste Ind. of Illinois Inc. MDI Environmental Systems Waste Management of Illinois Inc. Vaste Management of Illinois Inc. City of Monmouth	A N A A A A A N UD A N A A A A A A A A A A A A A A A A A	R2.47 R2.48 R2.49 R6.15 R2.50 R2.51 R2.52 R2.53 R7.10 R2.54 R3.18 R2.55 R2.56 R2.57 R2.58 R7.11 R1.16 R2.59 R1.17 R3.19
E.C. Rizzi & Assoc. Frank F. Kucera Co. Trans. Stn. Granite City Landscape Transfer Great Lakes Disposal Trans. Stn. Groen Waste Trans. Stn. Groot Industries/Chicago TS Groot Industries/McCook TS Herrin Solid Waste Trans. Stn. Homewood Scavenger Service TS Kewanee Solid Waste Trans. Stn. Lake Forest Transfer Facility Land & Lakes Transfer Station Land Restoration Products TS Liberty Waste/McCook Trans. Stn. Marion Transfer Station MDI Environmental Systems TS Medill Mat'l. Recov. & Recyc. Facility Mendota Solid Waste Trans. Stn. Montgomery Trucking	West Chicago Bolingbrook Cicero Granite City Blue Island Blue Island Chicago McCook Herrin East Hazel Crest Kewanee Lake Forest Chicago Lake Bluff McCook Marion Lanark Chicago Mendota Monmouth Elizabeth	Bill Brown Enterprises Joan Tameling Frank F. Kucera Co. Granite City, City of Great Lakes Disposal Inc. Illinois Development Corp. Groot Industries Inc. Groot Industries Inc. City of Herrin Homewood Scavenger Service Inc. City of Kewanee City of Lake Forest Land & Lakes Co. MBL Development Allied Waste Transportation ¹ City of Marion Moring Disposal Inc. Chicago Department of Environment City of Mendota City of Monmouth Montgomery Trucking	Bill Brown Enterprises E.C. Rizzi & Assoc. Inc. Frank F. Kucera Co. Granite City Street Department Great Lakes Disposal Inc. Allied Waste Industries Inc. Groot Industries Inc. Groot Industries Inc. Groot Industries Inc. Southern Illinois Trans. Stns. Inc. Homewood Scavenger Service Inc. City of Kewanee DK Recycling Systems Inc. Land & Lakes Co. DK Recycling Systems Inc. Liberty Waste Transfer Continental Waste Ind. of Illinois Inc. MDI Environmental Systems Waste Management of Illinois Inc. City of Monmouth Montgomery Trucking	A N A A A A A N UD A N A A A A N	R2.47 R2.48 R2.49 R6.15 R2.50 R2.51 R2.52 R2.53 R7.10 R2.54 R3.18 R2.55 R2.56 R2.57 R2.58 R7.11 R1.16 R2.59 R1.17 R3.19 R1.18
E.C. Rizzi & Assoc. Frank F. Kucera Co. Trans. Stn. Granite City Landscape Transfer Great Lakes Disposal Trans. Stn. Groen Waste Trans. Stn. Groot Industries/Chicago TS Groot Industries/McCook TS Herrin Solid Waste Trans. Stn. Homewood Scavenger Service TS Kewanee Solid Waste Trans. Stn. Lake Forest Transfer Facility Land & Lakes Transfer Station Land Restoration Products TS Liberty Waste/McCook Trans. Stn. Marion Transfer Station MDI Environmental Systems TS Medill Mat'l. Recov. & Recyc. Facility Mendota Solid Waste Trans. Stn. Monmouth Municipal Trans. Stn. Montgomery Trucking Monticello Transfer Station	West Chicago Bolingbrook Cicero Granite City Blue Island Blue Island Chicago McCook Herrin East Hazel Crest Kewanee Lake Forest Chicago Lake Bluff McCook Marion Lanark Chicago Mendota Monmouth Elizabeth Monticello	Bill Brown Enterprises Joan Tameling Frank F. Kucera Co. Granite City, City of Great Lakes Disposal Inc. Illinois Development Corp. Groot Industries Inc. Groot Industries Inc. City of Herrin Homewood Scavenger Service Inc. City of Kewanee City of Lake Forest Land & Lakes Co. MBL Development Allied Waste Transportation ¹ City of Marion Moring Disposal Inc. Chicago Department of Environment City of Mendota City of Monmouth Montgomery Trucking City of Monticello	Bill Brown Enterprises E.C. Rizzi & Assoc. Inc. Frank F. Kucera Co. Granite City Street Department Great Lakes Disposal Inc. Allied Waste Industries Inc. Groot Industries Inc. Groot Industries Inc. Southern Illinois Trans. Stns. Inc. Homewood Scavenger Service Inc. City of Kewanee DK Recycling Systems Inc. Land & Lakes Co. DK Recycling Systems Inc. Liberty Waste Transfer Continental Waste Ind. of Illinois Inc. MDI Environmental Systems Waste Management of Illinois Inc. City of Monmouth Montgomery Trucking City of Monticello	A N A A A A A N UD A N A A A A A A A A A A A A A A A A A	R2.47 R2.48 R2.49 R6.15 R2.50 R2.51 R2.52 R2.53 R7.10 R2.54 R3.18 R2.55 R2.56 R2.57 R2.58 R7.11 R1.16 R2.59 R1.17 R3.19 R1.18 R4.18
E.C. Rizzi & Assoc. Frank F. Kucera Co. Trans. Stn. Granite City Landscape Transfer Great Lakes Disposal Trans. Stn. Groen Waste Trans. Stn. Groot Industries/Chicago TS Groot Industries/McCook TS Herrin Solid Waste Trans. Stn. Homewood Scavenger Service TS Kewanee Solid Waste Trans. Stn. Lake Forest Transfer Facility Land & Lakes Transfer Station Land Restoration Products TS Liberty Waste/McCook Trans. Stn. Marion Transfer Station MDI Environmental Systems TS Medill Mat'l. Recov. & Recyc. Facility Mendota Solid Waste Trans. Stn. Montgomery Trucking	West Chicago Bolingbrook Cicero Granite City Blue Island Blue Island Chicago McCook Herrin East Hazel Crest Kewanee Lake Forest Chicago Lake Bluff McCook Marion Lanark Chicago Mendota Monmouth Elizabeth	Bill Brown Enterprises Joan Tameling Frank F. Kucera Co. Granite City, City of Great Lakes Disposal Inc. Illinois Development Corp. Groot Industries Inc. Groot Industries Inc. City of Herrin Homewood Scavenger Service Inc. City of Kewanee City of Lake Forest Land & Lakes Co. MBL Development Allied Waste Transportation ¹ City of Marion Moring Disposal Inc. Chicago Department of Environment City of Mendota City of Monmouth Montgomery Trucking	Bill Brown Enterprises E.C. Rizzi & Assoc. Inc. Frank F. Kucera Co. Granite City Street Department Great Lakes Disposal Inc. Allied Waste Industries Inc. Groot Industries Inc. Groot Industries Inc. Groot Industries Inc. Southern Illinois Trans. Stns. Inc. Homewood Scavenger Service Inc. City of Kewanee DK Recycling Systems Inc. Land & Lakes Co. DK Recycling Systems Inc. Liberty Waste Transfer Continental Waste Ind. of Illinois Inc. MDI Environmental Systems Waste Management of Illinois Inc. City of Monmouth Montgomery Trucking	A N A A A A A N UD A N A A A A N	R2.47 R2.48 R2.49 R6.15 R2.50 R2.51 R2.52 R2.53 R7.10 R2.54 R3.18 R2.55 R2.56 R2.57 R2.58 R7.11 R1.16 R2.59 R1.17 R3.19 R1.18

P	Appendix E	: Solid Waste Transfer	Station Owners and C)pera	ators
	Municipality	Owner	Operator	Status	Page
Nameoki Township Transfer Station	Granite City	Nameoki Township	Loren Madison	Α	R6.16
National Recovery Transfer Station	Chicago	National Waste Services Inc. 1	National Waste Services Inc. 1	Α	R2.61
National/Speelman Transfer Station	Chicago	National Waste Services Inc. 1	National Waste Services Inc. 1	Α	R2.62
Northwest Mat'l. Recov. & Recyc.	Chicago	Chicago Department of Environment	Waste Management of Illinois Inc. ⁵	Α	R2.63
Paris Transfer Station	Paris	City of Paris	Ingrum Waste Disposal	Α	R4.19
Princeton Solid Waste Trans. Stn.	Princeton	City of Princeton	City of Princeton	Α	R1.19
Randolph County Trans.Stn.	Sparta	Continental Waste Ind. of Illinois Inc. 3	Republic Industries Inc.	Α	R6.17
Ravenswood Disposal Service TS	Chicago	Ravenswood Disposal Service Inc.	Ravenswood Disposal Service Inc.	Α	R2.64
Riverdale Recycling	Riverdale	Tri-State Disposal	Tri-State Disposal	N	R2.65
Rolling Meadows Trans. Stn.	Rolling Meadows	City of Rolling Meadows	BFI Wst. Stms. of North America Inc. 2	² N	R2.66
Savanna Solid Waste Trans. Stn.	Savanna	City of Savanna	City of Savanna	Α	R1.20
Shelbyville Disposal Service TS	Shelbyville	Shelbyville Disposal Service Inc.	Shelbyville Disposal Service Inc.	Α	R4.20
Shred-All Recycling Systems TS	Chicago	Allied Waste Transportation ¹	National Waste Services Inc. 1	Α	R2.67
Speedway Disposal & Recycling	Elburn	New Horizons Ltd.	Speedway Disposal & Recycling	Α	R2.68
Star Disposal Service TS	Park Forest	Homewood Scavenger Service Inc.	Homewood Scavenger Service Inc.	Α	R2.69
Suburban Transfer Station	Crestwood	Illinois Recycling Services	Illinois Recycling Services	Α	R2.70
TCD Services Transfer Station	Wilmington	Waste Management of Illinois Inc. ⁵	Waste Management of Illinois Inc. ⁵	С	R2.71
United Disposal of Bradley TS	Bradley	United Disposal of Bradley Inc.	United Disposal of Bradley Inc.	Α	R2.72
USA Waste Services/Chicago TS	Chicago	Allied Waste Transportation ¹	National Waste Services Inc. 1	Α	R2.73
Waste Management/Pana TS	Pana	Waste Management of Illinois Inc. ⁵	Waste Management of Illinois Inc. ⁵	Α	R5.12
Waste Management/Rockford TS	Roscoe	Waste Management of Wis. Inc. 5	Waste Management of Wis. Inc. ⁵	Α	R1.21
Waste Management/Springfield TS	Springfield	Waste Management of Illinois Inc. ⁵	Waste Management of Illinois Inc. ⁵	Α	R5.13
Waste MgtMetro/Chicago TS	Chicago	Waste Management of Illinois Inc. 5	Waste Management of Illinois Inc. 5	Α	R2.74
Waste MgtMetro/Stickney TS	Stickney	Waste Management of Illinois Inc. 5	Waste Management of Illinois Inc. 5	Α	R2.75
Waste MgtNorthwest/Wheeling TS	Wheeling	Waste Management of Illinois Inc. 5	Waste Management of Illinois Inc. 5	Α	R2.76
Waste MgtSo. Suburbs/Rec. Am.	Alsip	Waste Management of Illinois Inc. ⁵	Waste Management of Illinois Inc. 5	Α	R2.77
Waste Transfer & Mat'l. Recovery	Champaign	University of Illinois	University of Illinois	Α	R4.21
West Cook Transfer Station	Forest View	Foster Wheeler Midwest	Midwest Transfer Services Inc.	N	R2.78
Wheeling Township Transfer Stn.	Glenview	Solid Wst. Agency of Northern Cook Co.	. Groot Recycling & Waste Services Ind	c. A	R2.79
Whiteside County Landfill #2 TS	Morrison	Whiteside County	Waste Management of Illinois Inc. ⁵	С	R1.22
Wigand Recycl. & Trans. Facility	Chillecothe	Wigand Disposal Co. 4	Wigand Disposal Co. 4	N	R3.20
Wood River Central Proc. Facility	Wood River	City of Wood River	Norton Construction Co.	UD	R6.18

¹ A subsidiary of Allied Waste Industries Inc. ⁴ A subsidiary of Peoria Disposal Co.

Status Codes: A = ActiveC = Closed UD = Under Development N = New

 $^{^2}$ A subsidiary of Browning-Ferris Industries Inc. 3 A subsidiary of Republic Industries Inc. 5 A subsidiary of USA Waste Services Inc./Waste Management Inc. Midwest

Solid Waste Transfer Station Owners and Operators

Alphabetic by County

A !'	Г. О. II I I I I I I I I I I I I I I I I		0
Appendix	F: Solid Waste I	ransfer Station Owners and	Operators
County Municipality	Facility Identification No.	Owner	Operator
Bond Greenville	D & L Disposal Transfer Station 0050055049	D & L Disposal LLC 815 Willard St. Greenville, III. 62246 618-664-3185	D & L Disposal LLC 815 Willard St. Greenville, III. 62246 618-664-3185
Bureau Princeton	Princeton Solid Waste Transfer Station 0110850012	City of Princeton 2 S. Main St. Princeton, ■ 61356 815-875-2631	City of Princeton 2 S. Main St. Princeton, III. 61356 815-875-1682
Carroll Lanark	MDI Environmental Systems Transfer Station 0150100001	Moring Disposal Inc. 306 E. Main Forreston, IL 61030 815-938-3602	MDI Environmental Systems P. O. Box 158 Forreston, III. 61030 815-493-6331
Carroll Savanna	Savanna Solid Waste Transfer Station 0150250005	City of Savanna 101 Main St. Savanna, IL 61074 815-273-2251	City of Savanna 101 Main St. Savanna, III. 61074 815-273-2251
Champaign Champaign	Waste Transfer & Material Recovery Facility 0190105219 (opened 6-20-96)	University of Illinois Physical Plant Service Bldg. 1501 S. Oak St. Champaign, Ill. 61820 217-333-2500	University of Illinois Waste Transfer & Material Recovery Fac. 10 E. St. Mary's Road Champaign, Ill. 61820 217-333-2780
Christian Pana	Waste Management/Pana Transfer Station 0218100002	Waste Management of Illinois Inc. 890 E. 1500 N. Road Taylorville, Ill. 62568 217-824-3942	Waste Management of Illinois Inc. 890 E. 1500 N. Road Taylorville, Ill. 62658 217-824-3942
Cook Chicago	34th Street Material Recovery & Recycling Facility 0316300004 (opened 11-9-95)	Chicago Department of Environment 30 N. LaSalle St., 25th Floor Chicago, Ill. 60602 312-744-5711	Waste Management of Illinois Inc. 3757 W. 34th St. Chicago, Ill. 60623 773-843-3345
Cook Hoffman Estates	American Wood Recycling Transfer Station 0314490002 (opened 3-13-96)	American Wood Recycling Inc. 1100 Brandt Drive Elgin, Ill. 60210 847-426-6354	American Wood Recycling Inc. 16077 Depot Place Prairie View , III. 60069 847-426-6354
Cook Mt. Prospect	Arc Disposal Co. Transfer Station 0318040001	Republic Services Inc. 110 S.E. 6th St. Ft. Lauderdale, Fla. 33301 954-769-7232	Arc Disposal Co. Inc. 2101 S. Busse Road Mt. Prospect, III. 60056 847-981-0091
Cook Streamwood	Best Lawns Transfer Station 0313065042 (opened 8-21-95)	Best Lawns Inc. 1435 Yorkshire Drive Streamwood, III. 60137 630-213-7900	Best Lawns Inc. 1435 Yorkshire Drive Streamwood, III. 60107 630-213-7900
Cook Evanston	BFI - Evanston Transfer Station 0310810003	BFI Waste Systems of North America Inc. 1712 Church St. Evanston, III. 60201 847-328-5100	BFI Waste Systems of North America Inc. 1710 Lyons Evanston, III. 60201 847-328-5100
Cook Melrose Park	BFI - Melrose Park Transfer Station (New) 0311865053 (opened 2-26-98)	BFI Waste Systems of North America Inc. 4700 W. Lake St. Melrose Park, III. 60160 708-345-7735	BFI Waste Systems of North America Inc. 4700 W. Lake St. Melrose Park, III. 60160 708-345-7735
Cook Northbrook	BFI - Northbrook Transfer Station 0312073004	BFI Waste Systems of North America Inc. 2750 Shermer Road Northbrook, Ill. 60062 847-272-4145	BFI Waste Systems of North America Inc. 2750 Shermer Road Northbrook, III. 60062 847-272-4145

	Appendix F	: Solid Waste Transfer Stat	ion Owners and Operators
County Municipality	Facility Identification No.	Owner	Operator
Cook Chicago	BFI Waste Systems of North America 0316280008	BFI Waste Systems of North America Inc. 1220 W. Carroll Ave. Chicago, Ill. 60607 312-829-5741	BFI Waste Systems of North America Inc. 1220 W. Carroll Ave. Chicago, Ill. 60607 312-829-5741
Cook Chicago	Calumet Transfer Station (New) 0316005603 (opened 4-27-98)	Liberty Waste Services of Illinois LLC 625 Liberty Ave., Suite 3100 Pittsburgh, Penn. 15222 312-284-5201	Liberty Waste Services of Illinois LLC 625 Liberty Ave., Suite 3100 Pittsburgh, Penn. 15222 312-284-5201
Cook Chicago	Chicago Disposal Transfer Station 0316465002	Chicago Disposal Inc. 11834 S. Ewing Ave. Chicago, Ill. 60607 773-978-7800	Chicago Disposal Inc. 11834 So. Ewing Ave. Chicago, III. 60607 773-978-7800
Cook Chicago	CID Material Recovery & Recycling Facility 0310395011 (opened 11-22-95)	Waste Management of Illinois Inc. 3001 Butterfield Road Oak Brook, Ill. 60148 630-572-8800	CID Material Recovery and Recyc. Facility 13707 S. Jeffrey Ave. Chicago, Ill. 60633 773-646-0200
Cook Chicago	City Transfer Systems 0316310003	Allied Waste Transportation 2608 S. Damen Ave. Chicago, III. 60608 773-579-3600	National Waste Services Inc. 2608 S. Damen Ave. Chicago, Ill. 60608 773-579-3600
Cook Chicago	D & D Disposal Service Transfer Station 0316310014	Allied Waste Transporation 2608 S. Damen Ave. Chicago, III. 60608 773-579-3600	National Waste Serv. Inc./Loop Transfer 2401 S. Laflin St. Chicago, Ill. 60608 312-942-0042
Cook Cicero	Frank F. Kucera Co. Transfer Station 0310510004	Frank F. Kucera Co. 1800 S. Laramie Cicero, III. 60804 708-652-0025	Frank F. Kucera Co. 1800 S. Laramie Cicero, III. 60804 708-652-0025
Cook Blue Island	Great Lakes Disposal Transfer Station 0310240023	Great Lakes Disposal Inc. 13546 S. Western Ave. Blue Island, Ill. 60406 708-388-9999	Great Lakes Disposal Inc. 13546 S. Western Ave. Blue Island, Ill. 60406 708-388-9999
Cook Blue Island	Groen Waste Transfer Station 0310240006	Illinois Development Corp. 137 E. 154th St. South Holland, Ill. 60473 708-385-7232	Allied Waste Industries Inc. 3100 W. Wireton Road Blue Island, Ill. 60406 708-385-8252
Cook Chicago	Groot Industries/Chicago Transfer Station 0316760001	Groot Industries Inc. 1759 Elmhurst Road Elk Grove Village, Ill. 60007 847-734-6406	Groot Industries Inc. 1759 N. Elmhurst Road Elk Grove Village, Ill. 60007 847-734-6406
Cook McCook	Groot Industries/McCook Transfer Station 0311740016	Groot Industries Inc. 1759 Elmhurst Road Elk Grove Village, Ill. 60007 847-734-6406	Groot Industries Inc. 8475 W. 53rd St. McCook, Ill. 60525 708-485-0900
Cook East Hazel Crest	Homewood Scavenger Service Transfer Station 0310750002	Homewood Scavenger Service Inc. 17415 S. Ashland Ave. East Hazel Crest, Ill. 60429 630-798-1004	Homewood Scavenger Service Inc. 17415 S. Ashland Ave. East Hazel Crest, III. 60429 630-798-1004
Cook Chicago	Land & Lakes Transfer Station (under development) 0316000008	Land & Lakes Co. 123 N. Northwest Highway P.O. Box 778 Park Ridge, Ill. 60068 847-825-5000	Land & Lakes Co. 123 N. Northwest Highway P.O. Box 778 Park Ridge, III. 60068 847-825-5000
Cook McCook	Liberty Waste/McCook Transfer Station (new) 0311745027 (opened 8-1-97)	Allied Waste Transportation 2608 S. Damen Ave. Chicago, Ill. 60608 773-579-3600	Liberty Waste Transfer 5100 S. Lawndale Ave. McCook, Ill. 60525 708-728-0331

Appendix	F: Solid Waste T	ransfer Station Owners and	Operators
County Municipality	Facility Identification No.	Owner	Operator
Cook Chicago	Medill Material Recovery & Recycling Facility 0316075074 (opened 10-27-95)	Chicago Department of Environment 30 N. LaSalle St., 25th Floor Chicago, Ill. 60602 312-744-5711	Waste Management of Illinois Inc. 3033 Butterfield Road Oak Brook, Ill. 60521 630-572-8800
Cook Park Ridge	Mr. K's Garden & Material Center Transfer Station 0312460019 (opened 5-17-96)	Mr. K's Garden & Material Center 1440 W. Higgins Road Park Ridge, III. 60068 847-692-2118	Mr. K's Garden & Material Center 1440 W. Higgins Road Park Ridge, III. 60068 847-692-2118
Cook Chicago	National Recovery Transfer Station 0316280012	National Waste Services Inc. 2608 S. Damen Ave. Chicago, Ill. 60608 773-579-3600	National Waste Services Inc. 2608 S. Damen Ave. Chicago, III. 60608 773-579-3600
Cook Chicago	National/Speelman Transfer Station 0316270025 (opened 4-13-95)	National Waste Services Inc. 2608 S. Damen Ave. Chicago, Ill. 60650 773-579-3600	National Waste Services Inc. 2608 S. Damen Ave. Chicago, III. 60608 773-579-3600
Cook Chicago	Northwest Material Recovery & Recycling Facility 0316265018 (opened 12-1-95)	Chicago Department of Environment 30 N. LaSalle St., 25th Floor Chicago, III. 60602 312-744-5711	Waste Management of Illinois Inc. 3033 Butterfield Road Oak Brook, Ill. 60521 630-572-8800
Cook Chicago	Ravenswood Disposal Service Transfer Station 0316270011	Ravenswood Disposal Service Inc. 200 N. Talman Ave. Chicago, Ill. 60612 773-776-7706	Ravenswood Disposal Service Inc. 200 N. Talman Ave. Chicago, III. 60612 773-776-7706
Cook Riverdale	Riverdale Recycling (New) 0312580014 (opened 12-19-97)	Tri-State Disposal 13701 S. Kostner Crestwood, III. 60445 708-388-9910	Tri-State Disposal 13701 S. Kostner Crestwood, Ill. 60445 708-388-9910
Cook Rolling Meadows	Rolling Meadows Transfer Station 0312730009 (New 3-1-99)	City of Rolling Meadows 3900 Berdnick St. Rolling Meadows, III. 60008 847-963-0500	BFI Waste Systems of North America Inc. 3851 Berdnick St. Rolling Meadows, Ill. 60008 847-776-7529
Cook Chicago	Shred-All Recycling Systems Transfer Station 0316610042	Allied Waste Transportation 2608 S. Damen Ave. Chicago, Ill. 60608 773-579-3600	National Waste Services Inc. 2608 S. Damen Ave. Chicago, III. 60608 773-579-3600
Cook Park Forest	Star Disposal Service Transfer Station 0314740001	Homewood Scavenger Service Inc. 17415 S. Ashland Ave. East Hazel Crest, III. 60429 708-798-1004	Homewood Scavenger Service Inc. 17415 S. Ashland Ave. East Hazel Crest, Ill. 60429 708-798-1004
Cook Crestwood	Suburban Transfer Station 0310600001	Illinois Recycling Services 13740 S. Kostner Crestwood, Ill. 60445 708-389-6312	Illinois Recycling Services 4330 W. 137th Place Crestwood, Ill. 60445 708-389-6375
Cook Chicago	USA Waste Services/Chicago Transfer Station 0316680003	Allied Waste Transportation 2608 S. Damen Ave. Chicago, III. 60608 773-579-3600	National Waste Services Inc. 16 W. 64th St. Chicago, III. 60621 773-994-6031
Cook Chicago	Waste Mgt Metro/Chicago Transfer Station 0316000052	Waste Management of Illinois Inc. 3003 Butterfield Road Oak Brook, Ill. 60521 630-572-8800	Waste Management of Illinois Inc. 1500 N. Hooker St. Chicago, Ill. 60651 312-994-6031

Appendix F: Solid Waste Transfer Station Owners and Operators

Facility County Municipality Identification No. Owner Operator Cook Waste Mgt.-Waste Management of Illinois Inc. Waste Management of Illinois Inc. Metro/Stickney Transfer 3003 Butterfield Road Stickney 3815 S. Laramie Ave. Stickney, III. 60650 Oak Brook, III. 60521 Station 0313000001 708-656-5350 630-572-8800 Cook Waste Mgt.-Waste Management of Illinois Inc. Waste Management of Illinois Inc. Wheeling Northwest/Wheeling 350 Sumac Road, P.O. Box 396 3003 Butterfield Road **Transfer Station** Oak Brook, III. 60521 Wheeling, III. 60090 0313240004 630-572-8800 847-520-7200 Cook Waste Mgt.-South Waste Management of Illinois Inc. Waste Management of Illinois Inc. Suburbs/Recycle 720 E. Butterfield Road 11549 S. Austin Alsip America Lombard, III. 60148 Alsip, III. 60482 0313360003 630-572-8800 708-422-2225 Cook **West Cook Transfer Foster Wheeler Midwest** Midwest Transfer Services Inc. Station (new) Perryville Corporate Park Box 49 Forest View 0310930005 Clinton, N.Jer. 08809 Mokena, III. 60448 (opened summer 1997) 708-458-0521 708-396-0100 Wheeling Township Solid Waste Agency of Northern Cook Co. Groot Recycling & Waste Services Inc. Cook Glenview **Transfer Station** 1616 E. Golf Road 1759 Elmhurst Road Elk Grove Village, III. 60007 Des Plaines, III. 60016 0310630059 847-296-9200 773-242-1977 BFI Waste Systems of North America Inc. **DuPage DuKane Transfer Facility Brazos Nationwide Properties LP** West Chicago 0430905819 2911 Turtle Creek Blvd., Suite 1240 325 East Fullerton Ave. Carol Stream, III. 60186 Dallas, Tex. 75219 (New 3-10-99) 214-522-7296 630-761-2820 DuPage **DuPage Yard Waste** Bill Brown Enterprises **Bill Brown Enterprises** West Chicago **Transfer Station** 2 N. 035 Indian Knoll Road 1195 W. Washington St. 0430905794 West Chicago, III. 60185 West Chicago, III. 60185 (opened 4-17-96) 630-876-8900 630-876-8900 Edgar **Paris Transfer Station** City of Paris **Ingrum Waste Disposal** 0458080003 501 Grandview Ave. Paris City Building Paris, III. 61944 Paris, III. 61944 217-465-7601 217-465-3335 **Kewanee Solid Waste** Henry City of Kewanee City of Kewanee Kewanee **Transfer Station** 200 W. Third St. 200 W. Third St. 0730650023 Kewanee, III. 61443 Kewanee, III. 61443 309-852-2611 309-852-2611 Continental Waste Industries of III. Inc. Mt. Vernon Transfer Jefferson Republic Industries Inc. Mt. Vernon Station 110 S.E. 6th St., 28th Floor 1540 Landfill Road 0818100011 Ft. Lauderdale, Fla. 33301 DeSoto, III. 62954 954-769-7200 618-867-2356 JoDaviess Montgomery Trucking Montgomery Trucking **Montgomery Trucking** Elizabeth 0850155009 929 Fulton St. 929 Fulton St. Galena, III. 61036 Galena, III. 61036 (new 7-24-97) 815-777-0672 815-777-0672 Kane Speedway Disposal & New Horizons Ltd. Speedway Disposal & Recycling Recycling P.O. Box 461 **Flburn** Box 461 Geneva, III. 60134 Geneva, III. 60134 0898030004 630-232-4377 630-232-7070 **Apollo Disposal Service** Kankakee **Apollo Disposal Service Apollo Disposal Service Transfer Station (new)** 120 E. Industrial Dr., P.O. Box 701 120 E. Industrial Dr., P.O. Box 701 Momence 0910650003 Momence, III. 60954 Momence, III. 60954 (opened July 1997) 815-472-3332 815-472-3332

прропал	i . Colla vvacio i	iansier Station Owners and	σροιαισίο
County Municipality	Facility Identification No.	Owner	Operator
Kankakee Bradley	United Disposal of Bradley Transfer Station 0910200013 (opened 1-19-95)	United Disposal of Bradley Inc. 1000 E. Liberty Bradley, Ill. 60915 815-933-0081	United Disposal of Bradley Inc. 1000 E. Liberty Bradley, III. 60915 815-933-0081
Lake Lake Forest	Lake Forest Transfer Facility (new) 0970805082 (opened 1-28-98)	City of Lake Forest 220 E. Deer Path Lake Forest, III. 60045 847-615-4218	DK Recycling Systems Inc. 21 N. Skokie Highway Lake Bluff, III. 60044 847-234-5499
Lake Lake Bluff	Land Restoration Products Transfer Station 0970750013 (opened 8-15-95)	MBL Development 1031 Ashley Road Lake Forest, III. 60045 847-634-9561	DK Recycling Systems Inc. 21 N. Skokie Highway, Suite 106 Lake Bluff, III. 60044 847-234-5499
LaSalle Mendota	Mendota Solid Waste Transfer Station 0990550013	City of Mendota 607 Eighth Avenue Mendota, IL 61342 815-539-7459	Waste Management of Illinois Inc. 3033 Butterfield Road Oak Brook, Ill. 60521 630-572-8800
Logan Lincoln	Area Disposal Transfer Station 1078160001	Peoria Disposal Co. 4700 N. Sterling Ave. Peoria, Ill. 62656 309-688-0760	Area Disposal Co. 3 Country Club Lincoln, III. 62656 217-735-5881
Madison Bethalto	Bethalto Waste Transfer Facility 1190150006	Village of Bethalto, Public Works 213 N. Prairie Bethalto, Ill. 62010 618-377-8013	Village of Bethalto, Public Works 213 N. Prairie Bethalto, Ill. 62010 618-377-8013
Madison Granite City	Granite City Landscape Transfer (New) 1190405136 (opened 2-18-97)	Granite City, City of 2000 Edison Granite City, III. 62040 618-452-6214	Granite City Street Department 2301 Adams St. Granite City, III. 62040 618-452-6222
Madison Granite City	Nameoki Township Transfer Station 1198130023	Nameoki Township 4250 Highway 162 Granite City, III. 62040 618-931-1230	Loren Madison 4250 Highway 162 Granite City, III. 62040 618-931-1230
Madison Wood River	Wood River Central Processing Facility 1191155069 (under development)	City of Wood River 111 N. Wood River Ave. Wood River, Ill. 62095 618-251-3100	Norton Construction Co. dba Norton Environmental 6200 Rockside Wood Blvd. Independence, OH 44131 216-447-0070
McLean Bloomington	American Disposal Services of Bloomington Transfer Stn. 1138040002	American Disposal Services of IIII. Inc. 3837 W. 137th St. Alsip, III. 60803 708-824-3060	American Disposal Services of IIII. Inc. Rural Route #3, Box 145 Bloomington, III. 61704 309-828-4214
McLean Bloomington	Bloomington Bulk Transfer Station (new) 1130200073 (opened 1-13-97)	City of Bloomington, Public Services 109 E. Olive St., P.O. Box 3157 Bloomington, Ill. 61701 309-823-4220	City of Bloomington, Public Services 109 E. Olive St., P.O. Box 3157 Bloomington, Ill. 61701 309-823-4220
Peoria Chillecothe	Wigand Recycling & Transfer Facility (new) 1430205031 (opened 3-13-98)	Wigand Disposal Co. 4700 N. Sterling Ave. Peoria, Ill. 61612-9071 309-688-0760	Wigand Disposal Co. 4700 N. Sterling Ave. Peoria, III. 61612-9071 309-688-0760
Piatt Monticello	Monticello Transfer Station 1478040003	City of Monticello 210 N. Hamilton, P.O. Box 437 Monticello, Ill. 61856 217-762-2583	City of Monticello 210 N. Hamilton, P.O. Box 437 Monticello, Ill. 61856 217-762-2583

Appendix F: Solid Waste Transfer Station Owners and Operators

County **Facility** Municipality Identification No. Owner Operator Randolph **Randolph County** Continental Waste Industries of III. Inc. Republic Industries Inc. Sparta **Transfer Station** Rural Route 1, P.O. Box 750 110 SE 6th St., 28th Floor 1570600020 DeSoto, III. 62924 Ft. Lauderdale, Fla. 33301 618-867-2356 954-713-5200 Waste Management of Illinois Inc. Sangamon Waste Management/ Waste Management of Illinois Inc. Springfield Springfield Transfer 3000 E. Ash St. 3000 E. Ash St. Springfield, Ill. 62703 Springfield, Ill. 62703 Station 1671200127 217-523-5497 217-523-5497 Shelby Shelbyville Disposal Shelbyville Disposal Service Inc. Shelbyville Disposal Service Inc. **Service Transfer Station** West Route 16, P.O. Box 143 West Route 16, P.O. Box 143 Shelbyville 1738170003 Shelbyville, III. 62565 Shelbyville, III. 62565 217-774-5625 217-774-5625 Warren **Monmouth Municipal** City of Monmouth City of Monmouth Monmouth **Transfer Station** 112 N. Main St. 112 N. Main St. Monmouth, III. 61462 Monmouth, III. 61462 1878080001 309-734-2141 309-734-2141 Whiteside **Whiteside County** Waste Management of Illinois Inc. Whiteside County Morrison Landfill #2 Transfer 18819 Lincoln Road 18525 Lincoln Road Morrison, L 61270 Morrison, III. 61270 1958140003 815-772-7308 815-772-7308 (closed Aug. 1996) Will **Banner-Western Transfer** Waste Management of Illinois Inc. Waste Management of Illinois Inc. 3003 Butterfield Road 2100 Moen Ave. Rockdale & Recycling Center 1970850012 Oak Brook, III. 60521 Rockdale, III. 60434 630-572-8800 815-725-4200 Will **CDT Transfer Material CDT Transfer Material Recovery Facility CDT Transfer Material Recovery Facility** 2851 Mound Road Recovery Facility 2851 Mound Road Joliet Joliet, III. 60436 Joliet, III. 60436 1970450096 815-741-0736 815-741-0736 (opened 4-30-96) Will Citiwaste Transfer Citiwaste Inc. Citiwaste Inc. Joliet Station 808 S. Joliet St. 808 S. Joliet St. 1978093002 Joliet, III. 60434 Joliet, III. 60434 815-723-3200 815-723-3200 E.C. Rizzi & Assoc. (new) Will E.C. Rizzi & Assoc. Inc. Joan Tameling Bolingbrook 1974155082 7500 S. Madison St. 31 W 310 Schoger Drive Willowbrook, Ill. 60521 Naperville, III. 60564 (opened 9-19-97) 630-323-7171 630-898-3333 Will Waste Management of Illinois Inc. Waste Management of Illinois Inc. TCD Services Transfer Wilmington 3003 Butterfield Road 3033 Butterfield Road Station 1971100003 Oak Brook, Ill. 60521 Oak Brook, III. 60521 630-572-8800 630-562-8800 (closed 1998) Williamson **Herrin Solid Waste** Southern Illinois Transfer Stations Inc. City of Herrin **Transfer Station** 300 N. Park Ave. 716 Skyline Dr. Herrin 1990400014 Herrin, III. 62948 Marion, III. 62959 (inactive Dec. 1998) 618-942-6166 618-997-9561 Williamson **Marion Transfer Station** City of Marion Continental Waste Industries of III. Inc. 1998560011 1540 Landfill Road 100 Tower Square Plaza Marion Marion, III. 62959 DeSoto, III. 62954 618-997-2592 618-867-2356 Winnebago Waste Management of Wisconsin Inc. Waste Management of Wisconsin Inc. Waste Management/ West 124 North, 8925 Boundary Road Roscoe **Rockford Transfer** 13125 N. 2nd St. Station Menomonee Falls, Wis. 53051 Roscoe, III. 61073 2010400008 414-251-4000 815-389-6180

Solid Waste Transfer Stations Ranked by Wastes Received

1998

Appendix G: Solid Waste Tr	ansfer Stat	ions Ran	ked by	Waste	s Re	ceived: 1998	
			_	Tons			
	Municipality	County	Tons	Per Day	Rank	Remarks	Page
Waste MgtMetro/Stickney Trans. Stn.	Stickney	Cook	452,582	1,780	1		R2.75
Groot Industries/Chicago Trans. Stn.	Chicago	Cook	352,824	1,153	2		R2.52
Waste MgtMetro/Chicago Trans. Stn.	Chicago	Cook	338,472	1,382	3		R2.74
Shred-All Recycling Systems Trans. Stn.	Chicago	Cook	338,000	1,340	4		R2.67
34th Street Material Recov. & Recyc. Facility	Chicago	Cook	334,431	1,340	5		R2.29
D & D Disposal Service Trans. Stn.	Chicago	Cook	313,200	1,205	6		R2.45
Waste MgtNorthwest/Wheeling TS	Wheeling	Cook	275,000	1,074	7		R2.76
National Recovery Trans. Stn.	Chicago	Cook	273,840	978	8		R2.61
Arc Disposal Co. Trans. Stn.	Mt. Prospect	Cook	266,250	986	9		R2.32
Wheeling Township Trans. Stn.	Glenview	Cook	266,079	1,023	10		R2.79
BFI - Melrose Park Trans. Stn.	Melrose Park	Cook	250,000	1,750	11	New, Feb. 1998	R2.36
Medill Material Recov. & Recyc. Facility	Chicago	Cook	243,000	972	12		R2.59
CID Material Recov. & Recyc. Facility	Chicago	Cook	240,483	932	13		R2.42
BFI Wst. Stms. of North America	Chicago	Cook	215,500	828	14		R2.38
Liberty Waste/McCook Transfer Station	McCook	Cook	197,000	850	15	New 8-1-97	R2.58
USA Waste Serv./Chicago Trans. Stn.	Chicago	Cook	195,750	753	16		R2.73
BFI - Evanston Trans. Stn.	Evanston	Cook	195,000	650	17		R2.35
BFI - Northbrook Trans. Stn.	Northbrook	Cook	191,000	350	18		R2.37
Waste MgtS. Suburbs/Recycle America	Alsip	Cook	131,893	507	19		R2.77
American Disp. Serv. of Bloomington TS	Bloomington	McLean	124,373	478	20		R4.16
Chicago Disposal Trans. Stn.	Chicago	Cook	119,600	460	21		R2.41
West Cook Trans. Stn.	Forest View	Cook	113,760	406	22	New Summer 1997	R2.78
National/Speelman Trans. Stn.	Chicago	Cook	105,363	403	23		R2.62
Homewood Scavenger Service TS	East Hazel Crest	Cook	103,480	380	24		R2.54
Star Disposal Service Trans. Stn.	Park Forest	Cook	94,120	362	25		R2.69
Speedway Disposal & Recycling	Elburn	Kane	91,000	350	26		R2.68
Frank F. Kucera Co. Trans. Stn.	Cicero	Cook	75,000	300	27		R2.49
Banner-Western Trans. & Recyc. Center	Rockdale	Will	72,800	280	28		R2.33
City Transfer Systems	Chicago	Cook	70,000	250	29		R2.44
Waste Management/Rockford TS	Roscoe	Winnebago	59,565	229	30		R1.21
D & L Disposal Trans. Stn.	Greenville	Bond	52,800	200	31		R6.14
Randolph County Trans. Stn.	Sparta	Randolph	41,046	139	32		R6.17
Herrin Solid Waste Trans. Stn.	Herrin	Williamson	40,823	145	33		R7.10
Citiwaste Trans. Stn.	Joliet	VVill	34,580	133	34		R2.43
DuPage Yard Waste Trans. Stn.	West Chicago	DuPage	25,000	150	35		R2.47
MDI Environmental Stms. Trans. Stn.	Lanark	Carroll	24,000	90	36		R1.16
Calumet Trans. Stn.	Chicago	Cook	22,106	180	37	Opened April 1998	R2.39
American Wood Recycling Trans. Stn.	Hoffman Estates	Cook	21,000	84	38		R2.30
Marion Trans. Stn.	Marion	Williamson	20,360	69	39		R7.11
Apollo Disposal Service Trans. Stn.	Momence	Kankakee	18,400	70	40	Opened July 1997	R2.31
Mt. Vernon Trans. Stn.	Mt. Vernon	Jefferson	17,450	59	41		R7.12
Princeton Solid Waste Trans. Stn.	Princeton	Bureau	12,600	45	42		R1.19
Paris Trans. Stn.	Paris	Edgar	12,500	46	43		R4.19
Waste Trans. & Mat'l. Recovery Facility	Champaign	Champaign	9,300	37	44		R4.21
Kewanee Solid Waste Trans. Stn.	Kewanee	Henry	7,600	31	45		R3.18
Waste Management/Pana Trans. Stn.	Pana	Christian	6,684	25	46		R5.12
Shelbyville Disposal Service TS	Shelbyville	Shelby	4,605	15	47		R4.20
Land Restoration Products Trans. Stn.	Lake Bluff	Lake	3,500	100	48		R2.57
Monmouth Municipal Trans. Stn.	Monmouth	Warren	2,200	8	49		R3.19

				Tons			
	Municipality	County	Tons	Per Day	Rank	Remarks	Pa
Wigand Recycling & Transfer Facility	Chillecothe	Peoria	1,378	4	50		R
Monticello Trans. Stn.	Monticello	Piatt	1,320	N/A	51		R4
Savanna Solid Waste Trans. Stn.	Savanna	Carroll	1,125	9	52		R′
Best Lawns Trans. Stn.	Streamwood	Cook	658	N/A	53		R2
Area Disposal Trans. Stn.	Lincoln	Logan	0	0	54	Inactive, 1998	R:
Bethalto Waste Transfer Facility	Bethalto	Madison	N/A	N/A	N/A		R6
Bloomington Bulk Transfer Station	Bloomington	McLean	N/A	N/A	N/A	New,1-13-97	R4
CDT Transfer Material Recovery Facility	Joliet	Will	N/A	N/A	N/A		R2
E.C. Rizzi & Assoc.	Bolingbrook	Will	N/A	N/A	N/A	New, 9-19-97	R2
Granite City Landscape Transfer	Granite City	Madison	N/A	N/A	N/A	New, 2-18-97	R
Great Lakes Disposal Trans. Stn.	Blue Island	Cook	N/A	N/A	N/A		R2
Groen Waste Trans. Stn.	Blue Island	Cook	N/A	N/A	N/A		R2
Groot Industries/McCook Trans. Stn.	McCook	Cook	N/A	N/A	N/A		R2
Lake Forest Transfer Facility	Lake Forest	Lake	N/A	N/A	N/A	New, 1-28-98	R2
Mendota Solid Waste Transfer Station	Mendota	LaSalle	N/A	N/A	N/A		R′
Montgomery Trucking	Elizabeth	JoDaviess	N/A	N/A	N/A	New, 7-24-97	R′
Mr. K's Garden & Mat'l. Center TS	Park Ridge	Cook	N/A	N/A	N/A		R2
Nameoki Township Transfer Station	Granite City	Madison	N/A	N/A	N/A		Re
Northwest Mat'l. Recov. & Recyc. Facility	Chicago	Cook	N/A	N/A	N/A		R2
Ravenswood Disposal Service TS	Chicago	Cook	N/A	N/A	N/A		R2
Riverdale Recycling	Riverdale	Cook	N/A	N/A	N/A	New, 12-19-97	R2
Rolling Meadows Trans. Stn.	Rolling Meadows	Cook	N/A	N/A	N/A	New, 3-1-99	R2
Suburban Transfer Station	Crestwood	Cook	N/A	N/A	N/A		R2
TCD Services Trans. Stn.	Wilmington	Will	N/A	N/A	N/A	Closed, 1998	R2
United Disposal of Bradley Trans. Stn.	Bradley	Kankakee	N/A	N/A	N/A		R2
Waste Management/Springfield TS	Springfield	Sangamon	N/A	N/A	N/A		R
Totals			6,480,400	25,390			
Average			, ,	, -			

Landscape Waste Compost Facility Owners and Operators Alphabetic by Facility

Appendix H: Landscap	e Waste	Compost Facility Owne	ers and Operators		
	Municipality	Owner	Operator	Status	Page
BFI Modern Landfill	Belleville	BFI Wst. Stms. of North America Inc.	BFI Wst. Stms. of North America Inc.	Α	R6.19
Brickyard Disposal & Recycling	Danville	Brickyard Disposal & Recycling Inc.	City of Danville	Α	R4.22
CDT Landfill Corp.	Joliet	CDT Landfill Corp.	CDT Landfill Corp.	Α	R2.80
Centralia Landscape & Waste Recyc.	Centralia	City of Centralia, Public Works	City of Centralia, Public Works	Α	R6.20
Chicago Botanic Garden	Glencoe	Cook County Forest Preserve Dist.	Chicago Botanic Garden	Α	R2.81
CID RDF #4 Compost Facility	Chicago	Waste Management of Illinois Inc.	Waste Management of Illinois Inc.	N	R2.82
Coles County Landfill	Charleston	Allied Waste Industries Inc.	Allied Waste Industries Inc.	Α	R4.23
Crystal Lake Composting	Crystal Lake	City of Crystal Lake, Engineering Dept	. City of Crystal Lake, Engineering Dept	. А	R2.83
D & L Landfill	Greenville	D & L Landfill Inc.	D & L Landfill Inc.	IA	R6.21
DeKalb County Landfill	DeKalb	Waste Management of Illinois Inc.	Waste Management of Illinois Inc.	Α	R1.23
Dirksen Parkway Compost Facility	Springfield	Secretary of State, Physical Services	Secretary of State, Physical Services	Α	R5.14
Dixon/GROP Landfill #2	Dixon	City of Dixon	Allied Waste Industries of Illinois	Α	R1.24
DK-Lake Bluff	Lake Bluff	Village of Lake Bluff	DK Recycling Systems Inc.	Α	R2.84
Elgin Compost Facility	Elgin	City of Elgin	City of Elgin	Α	R2.85
Environtech	Morris	Environtech Inc.	Environtech Inc.	С	R2.86
Freeport Municipal Landfill #4	Freeport	City of Freeport	City of Freeport	Α	R1.25
Green Organics Inc.	Bristol	Scotts/Hydroponex	O.M. Scott & Sons Co.	Α	R2.87
Hazel Crest Composting	Hazel Crest	Village of Hazel Crest	Village of Hazel Crest	Α	R2.88
James Park Leaf Compost	Evanston	City of Evanston	City of Evanston	Α	R2.89
Knox County Landfill Compost Site	Wataga	Knox County Landfill Dept.	Knox County Landfill Dept.	Α	R3.21
Lake Bluff Municipal #2 Compost Fac.	Lake Bluff	Village of Lake Bluff	DK Recycling Systems Inc.	Α	R2.90
Lake Forest Recycling Center	Lake Forest	City of Lake Forest	DK Recycling Systems Inc.	Α	R2.91
Land & Lakes #2 Landfill	Chicago	MCM Land Co.	Land & Lakes Co.	Α	R2.92
Land & Lakes/Wheeling	Deerfield	Land & Lakes Co.	Land & Lakes Co.	Α	R2.93
Land & Lakes/Willow Ranch	Romeoville	Land & Lakes/Willow Ranch	NBD Trust Co. of Illinois	Α	R2.94
Landscape Recycling Center	Urbana	City of Urbana, Public Works	Landscape Recycling Center	Α	R4.24
LDK Compost	Lake Bluff	MBL Development	LDK Composting Inc.	Α	R2.95
Macon County Composting Facility	Decatur	Edward Larry Garver Jr.	Romer Brothers	Α	R4.25
Macon County Landfill	Decatur	Macon County Landfill Corp.	Macon County Landfill Corp.	Α	R4.26
Meadowview Yard Waste Conversion	Grayslake	Waste Management of Illinois Inc.	Waste Management of Illinois Inc.	С	R2.96
Milam RDF	Madison	Waste Management of Illinois Inc.	Waste Management of Illinois Inc.	Α	R6.22
Monmouth Municipal	Monmouth	City of Monmouth	City of Monmouth	Α	R3.22
Mt. Carmel Compost Facility	Mt. Carmel	City of Mt. Carmel	City of Mt. Carmel	IA	R7.13
Nashville Municipal	Nashville	City of Nashville	City of Nashville	Α	R6.23
New Earth	Carterville	New Earth	New Earth	Α	R7.14
Pekin Composting Facility	Pekin	J. D. Mahoney (Pekin Recyc. Center)	City of Pekin	Α	R3.23
Peoria City/Co. LF #1 Compost Site	Brimfield	City & County of Peoria	Waste Management of Illinois Inc.	Α	R3.24
Peru Municipal Landfill #2	Peru	City of Peru	City of Peru	Α	R1.26
Quad Cities Landfill	Milan	BFI Wst. Stms. of North America Inc.	BFI Wst. Stms. of North America Inc.	С	R3.25
Quincy Compost Facility	Quincy	Quincy Compost Facility	Quincy Compost Facility	Α	R5.15
Red Bud Composting Facility	Red Bud	City of Red Bud, City Superintendent	City of Red Bud, City Superintendent	IA	R6.24
Rockford Composting Facility	Cherry Valley	City of Rockford, Public Works	Alliance Waste Systems	Α	R1.27
Roxana Landfill Authority	Roxana	Roxana Landfill Authority Inc.	Roxana Landfill Authority Inc.	Α	R6.25
Salem Municipal Landfill #2	Salem	City of Salem, Public Works	City of Salem, Public Works	Α	R6.26
Sangamon One	Springfield	City of Springfield	City of Springfield	Α	R5.16
South Chain of Rocks RDF-Phase 2	Madison	Waste Management of Illinois Inc.	Waste Management of Illinois Inc.	Α	R6.27
South Meridian Composting	Rockford	North Rockford Investment	Meridian Compost Corporation	Α	R1.28
Starlight Drive-in Compost Facility	Kankakee	City of Kankakee	City of Kankakee	N	R2.97
States Land Improve. LSW Processing	Ottawa	States Land Improvement Corp.	States Land Improvement Corp.	Α	R1.29

	Append	dix H: Lan	dscape Waste Com	post Facility Owners and	l Oper	ators
		Municipality	Owner	Operator	Status	Page
	Thelen Sand & Gravel	Antioch	Thelen Sand & Gravel	Thelen Sand & Gravel	Α	R2.98
Uppe	r Rock Island County Landfill	East Moline	Upper Rock Island County Landfil	I Upper Rock Island County Landfill	Α	R3.26
Willov	w Ranch Composting Facility	Romeoville	Land & Lakes Co.	Willow Ranch Composting Facility	Α	R2.99
	Winnetka Municipal	Winnetka	Village of Winnetka	DK Recycling Systems Inc.	Α	R2.100
Status:	A = Active $C =$	Closed	IA = Inactive	N = New (Opened in 1998)		
	N/A = Did not report; pe	rmit has not exp	ired			

Landscape Waste Compost Facility Owners and Operators Alphabetic by County

County Facility Municipality Identification No. Owner Operator **Quincy Compost Facility Quincy Compost** Adams **Quincy Compost Facility** 730 Maine St., Suite 215 200 E. Lock & Dam Road Quincy **Facility** 0010650038 Quincy, III. 62301 Quincy, III. 62301 217-228-4557 217-228-4557 D & L Landfill D & L Landfill Inc. D & L Landfill Inc. Rond Greenville 0050050007 Rural Route 3. Box 58 Rural Route 3. Box 58 Greenville, III, 62246 Greenville, III. 62246 (inactive 1996-98) 618-663-2587 618-664-2587 Champaign Landscape Recycling City of Urbana, Public Works **Landscape Recycling Center** Urbana Center 706 S. Glover 1210 E. University 0191050019 Urbana, III. 61801 Urbana, III. 61801 (Permit Renewal 217-384-2393 217-384-2393 Expected) **Coles County Landfill** Allied Waste Industries Inc. Allied Waste Industries Inc. Coles Charleston 0298050007 West Route 316, Box 137 West Route 316, Box 137 Charleston, III. 61920 Charleston, III. 61920 217-345-7414 217-345-7414 Cook **CID RDF #4 Compost** Waste Management of Illinois Inc.* Waste Management of Illinois Inc.* Chicago **Facility** P.O. Box 1309 P.O. Box 1309 0310390001 Calumet City, III. 60409 Calumet City, III. 60409 (New, open 7-21-98) 773-646-3099 773-646-3099 Cook **James Park Leaf** City of Evanston City of Evanston Evanston Compost 2100 Ridge Ave. 2100 Ridge Ave. 0310810013 Evanston, III. 60201 Evanston, III, 60201 847-866-2940 847-866-2940 **Cook County Forest Preserve Dist.** Cook **Chicago Botanic** Chicago Botanic Garden Glencoe Garden 536 N. Harlem Ave. Box 400 0310990003 River Forest, III. 60305 Glencoe, III. 60022 773-261-8400 847-835-5500 **Hazel Crest Village of Hazel Crest Village of Hazel Crest** Cook Hazel Crest 3000 W. 170th Place 3000 W. 170th Place Composting 0311170002 Hazel Crest, III. 60429 Hazel Crest, III. 60429 708-335-9600 708-335-9600 Cook Winnetka Municipal Village of Winnetka **DK Recycling Systems Inc.** Winnetka 0313330001 510 Green Bay Road 11 N. Skokie Highway Winnetka, III, 60093 Lake Bluff, III. 60044 847-501-6000 x126 847-234-5499 Cook Land & Lakes #2 MCM Land Co. Land & Lakes Co. Chicago Landfill 123 N. Northwest Highway Box 778 0316000005 Park Ridge, III. 60068 Park Ridge, III. 60068 847-825-5000 847-825-5000 DeKalb **DeKalb County** Waste Management of Illinois Inc.* Waste Management of Illinois Inc.* DeKalb **Landfill Compost** 3033 Butterfield Road 3033 Butterfield Road Oak Brook, III. 60521 Oak Brook, III. 60521 Facility 0378020001 630-572-8800 630-572-8800

County Facility Municipality Identification No. Owner Operator **Grundy Environtech Environtech Inc.* Environtech Inc.*** Morris 0638140002 1800 N. Ashlev Road 1800 N. Ashlev Road (Closed in 1997) Morris, III. 60450 Morris, III, 60450 815-942-1800 815-942-1800 Kane Elgin Compost Facility City of Elgin City of Elgin Elgin 0894380047 150 Dexter Court 150 Dexter Court (City LSW's only) Elain, III, 60120 Elain, III, 60120 847-931-5955 847-931-5955 Kankakee Starlight Drive-in City of Kankakee City of Kankakee Kankakee Compost Facility 401 West Oak St. 401 West Oak St. 0918045001 Kankakee, III. 60901 Kankakee, III. 60901 (new, open 3-18-98) 815-933-8472 815-933-8472 Kendall Green Organics Inc. Scotts/Hydroponex O.M. Scott & Sons Co. Bristol 0938010005 23580 Bluff Road 14310 Scottslawn Road (Formerly Scotts Channahon, III. 60410 Maryville, Ohio 43041 Composting) 800-521-7473 **Knox Knox County Landfill Knox County Landfill Dept. Knox County Landfill Dept.** Wataga Compost Site 519 McClure St. 519 McClure St. 0950600001 Galesburg, III. 61401 Galesburg, III. 61401 309-341-0901 309-341-0901 Lake Meadowview Yard Waste Management of Illinois Inc. Waste Management of Illinois Inc. Grayslake Waste Conversion 3003 Butterfield Road 3003 Butterfield Road 0970250008 Oak Brook, III, 60521 Oak Brook, III. 60521 (closed, 3-20-98) 847-223-5352 630-572-8800 Lake Lake Bluff Municipal #2 Village of Lake Bluff **DK Recycling Systems Inc.** Lake Bluff Compost Facility 40 E. Center Ave. 11 N. Skokie Highway 0970750002 Lake Bluff, III. 60044 Lake Bluff, III. 60044 847-866-2940 847-234-5499 Lake DK-Lake Bluff Village of Lake Bluff DK Recycling Systems Inc. Lake Bluff 0970750012 40 E. Center St. 11 N. Skokie Highway Lake Bluff, III. 60044 Lake Bluff, III. 60044 847-866-2940 847-234-5499 **DK Recycling Systems Inc.** Lake Lake Forest Recycling City of Lake Forest 220 E. Deer Path Lake Forest & Compost Center 11 N. Skokie Highway 0970800005 Lake Forest, III. 60845 Lake Bluff, III. 60044 847-234-5499 708-234-3537 Lake LDK Compost **MBL** Development LDK Composting Inc. Lake Bluff 0971250014 200 Industrial Drive 11 N. Skokie Highway Lake Bluff, III. 60044 (AKA DK Lenzini) Lincolnshire, III, 60069 847-234-5499 Lake Land & Land & Lakes Co. Land & Lakes Co. Deerfield Lakes/Wheeling Box 778 Box 778 **Compost Facility** Park Ridge, III. 60068 Park Ridge, III. 60068 0978120004 847-825-5000 847-825-5000 LaSalle States Land States Land Improvement Corp. States Land Improvement Corp. Ottawa Improvement LSW Box 520

Ottawa, III. 61350-0520

815-434-1808

City of Peru

815-223-2962

706 Putnam St.

Peru, III. 61354

Processing 0990800040

LaSalle Peru Municipal Landfill

Peru #2 Compost Facility

0990850002

Ottawa, III. 61350-0520

815-434-1808

City of Peru 706 Putnam St. Peru, III. 61354 815-223-2962

County Facility Municipality Identification No. Owner Operator Lee Dixon/GROP Landfill City of Dixon Allied Waste Industries of Illinois Dixon #2 Compost Facility 121 W. Second St. 13701 S. Kostner Ave. 1038010002 Dixon, III. 61021 Crestwood, III, 60445 815-288-1485 708-824-3060 **Edward Larry Garver Jr.** Romer Brothers **Macon Macon County** Decatur Composting Facility Rural Route 3. Box 168 Rural Route 1. Box 147 1150150066 Decatur, III. 62526 Decatur, III. 62526 Macon Macon County Landfill Macon County Landfill Corp. Macon County Landfill Corp. Decatur Compost Facility Rural Route 8, Box 115-Hill Road Rural Route 8, Box 115-Hill Road 1158040008 Decatur, III. 62522 Decatur, III. 62522 217-963-2976 217-963-2976 Madison Roxana Landfill Roxana Landfill Authority Inc. Roxana Landfill Authority Inc. Roxana **Authority Compost** 4600 Cahokia Creek Road 4600 Cahokia Creek Road Roxana, III. 62084 Roxana, III. 62084 **Facility** 1190250011 618-656-6912 618-656-6912 Madison South Chain of Rocks Waste Management of Illinois Inc. Waste Management of Illinois Inc. Madison RDF-Phase 2 3399 W. Chain of Rocks Road 3399 W. Chain of Rocks Road 1198010002 Granite City, III. 62040 Granite City, III. 62040 618-797-0405 618-797-0405 City of Centralia, Public Works City of Centralia, Public Works Marion Centralia Landscape & Centralia Waste Recycling 222 S. Poplar St. 222 S. Poplar St. 1218020012 Centralia, III, 62801 Centralia, III, 62801 618-533-7644 618-533-7644 City of Salem, Public Works City of Salem, Public Works Marion Salem Municipal Salem Landfill #2 101 S. Broadway 101 S. Broadway 1218130007 Salem . III. 62881 Salem . III. 62881 618-548-2222 618-548-2222 McHenry Crystal Lake City of Crystal Lake, Engineering Dept. City of Crystal Lake, Engineering Dept. Crystal Lake Composting Box 597 P.O. Box 597 1110150034 Crystal Lake, III. 60014 Crystal Lake, III. 60014 815-459-2020 815-459-2020 McHenry Thelen Sand & Gravel **Thelen Sand & Gravel** Thelen Sand & Gravel Antioch 1114200001 28955 West Route 173-B 28955 Route 173-B Antioch, III, 60002 Antioch, III. 60002 847-395-3313 847-395-3313 Peoria Peoria City/County City of Peoria/County of Peoria/Joint Waste Management of Illinois Inc. Brimfield Landfill #1 Compost Solid Waste Disposal Facility Board 11501 W. Cottonwood Road Brimfield, III. 61517 Site 419 Fulton St. 1438165005 Peoria, III. 61612 309-565-4281 (New operator, 1998) 309-494-8800 Randolph Red Bud Composting City of Red Bud, City Superintendent City of Red Bud, City Superintendent Red Bud Facility 200 E. Market 200 E. Market 1570450002 Red Bud, III. 62278 Red Bud, III. 62278 (inactive) 618-282-3339 or 618-282-2315 618-282-3389 or 618-282-2315 Rock Island Quad Cities Landfill BFI Wst. Stms. of North America Inc. BFI Wst. Stms. of North America Inc. Milan 1610400007 13606 Knoxville Road 13606 Knoxville Road Milan, III. 61264 (closed, in 1997) Milan, III. 61264 309-787-2303 309-787-2303 Rock Island Upper Rock Island **Upper Rock Island County Landfill** Upper Rock Island County Landfill East Moline County Landfill 17201 20th Avenue North 17201 20th Avenue North 1618100014 East Moline, III, 61244 East Moline, III, 61244 309-496-2396 309-496-2396

County Facility Municipality Identification No. Operator Owner Sangamon Dirksen Parkway Secretary of State, Physical Services Secretary of State, Physical Services Springfield Compost Facility Room 189, Howlett Building 2901 S. Dirksen Parkway 1671200110 Springfield, III. 62756 Springfield, III. 62702 (AKA Secretary of State) N/A N/A Sangamon Sangamon One City of Springfield City of Springfield Springfield 1671200134 Rm. 100, Municipal Building Rm. 100, Municipal Building (only brush-chipping) Springfield, III. 62701 Springfield, III. 62701 217-789-2327 217-789-2327 St. Clair BFI Modern Landfill BFI Waste Systems of N. America Inc. BFI Waste Systems of N. America Inc. Belleville Compost Facility 3521 Centreville Ave. 3521 Centreville Ave. Belleville, III. 62223 Belleville, III. 62223 1630100022 618-235-9625 618-235-9625 St. Clair Milam RDF Compost Waste Management of Illinois Inc. Waste Management of Illinois Inc. Madison Facility 601 Madison Road 601 Madison Road 1630450001 East St. Louis, III. 62201 East St. Louis, III. 62201 618-271-6788 x 122 618-271-6788 x 122 Stephenson Freeport Municipal City of Freeport City of Freeport Freeport Landfill #4 230 W. Stephenson St. 230 W. Stephenson St. 1770200015 Freeport, III. 61032 Freeport, III. 61032 815-235-8204 815-235-8204 **Tazewell Pekin Composting** J. D. Mahoney (Pekin Recycling Center) City of Pekin Pekin Facility 14379 Illinois Route 29 400 Margaret St. 1790600019 Pekin, III. 61554 Pekin, III. 61554 309-347-7166 N/A **Vermilion Brickyard Disposal &** Brickyard Disposal & Recycling Inc. City of Danville 601 E. Brickyard Road, Box 985 17 W. Main Danville Recycling 1838040029 Danville, III. 61834-3242 Danville, III. 61832 217-442-8139 N/A Wabash Mt. Carmel Compost City of Mt. Carmel City of Mt. Carmel 219 Market St. Mt. Carmel Facility 219 Market St 1850200017 Mt. Carmel, III. 62863 Mt. Carmel, III. 62863 (Inactive) 618-262-4822 618-262-4822 Warren Monmouth Municipal **City of Monmouth** City of Monmouth Monmouth 1878080001 112 N. Main St. 112 N. Main St. Monmouth, III, 61462 Monmouth, III, 61462 309-734-2141 309-734-2141 Washington Nashville Municipal City of Nashville City of Nashville Nashville Compost Facility 190 N. East Court St. 190 N. East Court St. 1890300009 Nashville, III. 62263 Nashville, III. 62263 618-327-8918 618-327-8918 Will Willow Ranch Land & Lakes Co. Willow Ranch Composting Facility Romeoville Composting Facility 123 N. Northwest Highway 1371 N. Joliet Road 1970100001 Park Ridge, III. 60068 Romeoville, III. 60441 847-825-5000 630-739-0398 Will Land & Lakes/Willow Land & Lakes/Willow Ranch NBD Trust Co. of Illinois Romeoville Ranch 123 N. Northwest Highway 1 S. Northwest Highway 1978030003 Park Ridge, III. 60068 Park Ridge, III. 60068 847-825-5000 N/A Will CDT Landfill Corp. **CDT Landfill Corp.** CDT Landfill Corp. 2851 Mound Road 2851 Mound Road Joliet Compost Facility Joliet, III. 60436 1978170005 Joliet, III. 60436 815-741-0736 815-741-0736

County Facility

Municipality Identification No.

Williamson New Earth Carterville 1998520006 **New Earth** Route 3, Box 6A Carterville, III. 62918

Owner

618-985-5007

Winnebago South Meridian Rockford Composting

Cherry Valley Facility

2010300109

Winnebago Rockford Composting

2010301128

(new owner, 2000)

North Rockford Investment Box 1171

Rockford, III. 61105 815-378-0967

City of Rockford, Public Works 425 E. State St. Rockford, Ill. 61104

815-987-5570

Carterville, III. 62918 618-985-5007 **Meridian Compost Corporation**

Operator

New Earth

Route 3, Box 6A

1800 S. Meridian Road Rockford, III. 61102 815-962-5919

Alliance Waste Systems 4002 S. Main St. Rockford, III. 61102 815-962-1133

Landscape Waste Compost Facilities Ranked by Wastes Received

1998

Appendix J: Landscape Waste	e Compost	Facilities	Ranked by	Wast	es Received:	1998
	Municipality	County	Tons/Year	Rank	Remarks	Page
BFI Modern Landfill	Belleville	St. Clair	34,334	1		R6.19
Thelen Sand & Gravel	Antioch	McHenry	34,244	2		R2.98
Land & Lakes/Wheeling	Deerfield	Lake	32,560	3		R2.93
CDT Landfill Corp.	Joliet	Will	30,458	4		R2.80
Green Organics Inc.	Bristol	Kendall	20,731	5	Formerly Scotts	R2.87
Milam RDF	Madison	St. Clair	20,392	6		R6.22
Rockford Composting Facility	Cherry Valley	Winnebago	15,834	7	New owner in 2000	
DeKalb County Landfill	DeKalb	DeKalb	14,587	8		R1.23
LDK Compost	Lake Bluff	Lake	11,716	9	AKA DK Lenzini	R2.95
Landscape Recycling Center	Urbana	Champaign	9,649	10	Renewal Expected	R4.24
Willow Ranch Composting Facility	Romeoville	Will	9,326	11		R2.99
South Meridian Composting	Rockford	Winnebago	8,800	12		R1.28
Monmouth Municipal	Monmouth	Warren	6,297	13		R3.22
Land & Lakes/Willow Ranch	Romeoville	Will	6,218	14		R2.94
Peoria City/Co. LF #1 Compost Site	Brimfield	Peoria	5,564	15	New operator in '98	
Roxana Landfill Authority	Roxana	Madison	5,306	16		R6.25
Lake Forest Recycling & Compost Center	Lake Forest	Lake	5,245	17		R2.91
Macon County Composting Facility	Decatur	Macon	5,100	18	Only bound objected	R4.25
Sangamon One	Springfield	Sangamon	4,500	19	Only brush-chipped	
CID RDF #4 Compost Facility	Chicago	Cook	3,916	20	New, 7-21-98	R2.82
Macon County Landfill	Decatur Winnetka	Macon Cook	3,814	21 22		R4.26 R2.100
Winnetka Municipal Quincy Compost Facility	Quincy	Adams	3,660 3,230	23		R5.15
Upper Rock Island County Landfill	East Moline	Rock Island	3,230	24		R3.26
Hazel Crest Composting	Hazel Crest	Cook	2,909	25		R2.88
Crystal Lake Composting	Crystal Lake	McHenry	2,759	26		R2.83
Pekin Composting Facility	Pekin	Tazewell	2,745	27		R3.23
Land & Lakes #2 Landfill	Chicago	Cook	2,743	28		R2.92
Elgin Compost Facility	Elgin	Kane	2,738	29	City LSW's only	R2.85
Knox County Landfill Compost Site	Wataga	Knox	2,518	30	,,	R3.21
Freeport Municipal Landfill #4	Freeport	Stephenson	2,387	31		R1.25
Brickyard Disposal & Recycling	Danville	Vermilion	2,346	32		R4.22
DK-Lake Bluff	Lake Bluff	Lake	2,143	33		R2.84
James Park Leaf Compost	Evanston	Cook	1,939	34		R2.89
South Chain of Rocks RDF-Phase 2	Madison	Madison	1,681	35		R6.27
Chicago Botanic Garden	Glencoe	Cook	1,431	36		R2.81
Salem Municipal Landfill #2	Salem	Marion	1,380	37		R6.26
Coles County Landfill	Charleston	Coles	1,222	38		R4.23
Peru Municipal Landfill #2	Peru	LaSalle	945	39		R1.26
Mt. Carmel Compost Facility	Mt. Carmel	Wabash	928	40	Inactive	R7.13
New Earth	Carterville	Williamson	891	41		R7.14
Dixon/GROP Landfill #2	Dixon	Lee	866	42		R1.24
States Land Improve. LSW Processing	Ottawa	LaSalle	778	43		R1.29
Lake Bluff Municipal #2 Compost Fac.	Lake Bluff	Lake	744	44		R2.90
Nashville Municipal	Nashville	Washington	486	45		R6.23

Appendix J: Landscape Wast	e Compost	Facilities	Ranked by	Was	tes Received:	1998
	Municipality	County	Tons/Year	Rank	Remarks	Page
Red Bud Composting Facility	Red Bud	Randolph	155	46	Inactive	R6.24
Centralia Landscape & Waste Recyc.	Centralia	Marion	60	47		R6.20
Starlight Drive-in Compost Facility	Kankakee	Kankakee	22	48	New, 3-18-98	R2.97
Dirksen Parkway Compost Facility	Springfield	Sangamon	11	49	AKA Sec. of State	R5.14
Meadowview Yard Waste Conversion	Grayslake	Lake	0	0	Closed, 3-20-98	R2.96
D & L Landfill	Greenville	Bond	N/A	N/A	Inactive	R6.21
Total			335,354			
N/A Did not report waste accepted, permit h	as not expired.					

Contact List for Solid Waste Planning and Recycling Alphabetic by County

Appendix K	: Contact List For Solid Waste Plannii	ng and Recycling	
	Organization	Contact	Phone
-	Adams County Health Department	Mr. Leonard Schnellbecker	217-222-8440 Ext. 132
	Alexander County Commissioners	Mr. Andy Clarke	618-734-2208
Bond		Ms. Merri Cross	618-664-1442 Ext. 6
Boone		Mr. Kenneth Terrinoni	815-547-4770
	Two Rivers Regional Council of Public Officials	Dr. Sam Baner	217-224-8171 Ext. 313
Bureau		Ms. Kris Donarski	815-875-2077
Calhoun	•	Mr. Lester Sontag	618-576-2589
Carroll	JoDaviess/Carroll County Solid Waste Agency	Mr. Paul Hartman	815-273-2251
	Two Rivers Regional Council of Public Officials	Dr. Sam Baner	217-224-8171 Ext. 313
Champaign	Champaign County Administrator's Office	Ms. Deb Busey	217-384-3776
	Christian County Solid Waste Management Department	Mr. Joe Stepping	217-287-2334
	Coles County Regional Planning and Devel. Commission	Mr. Jeff Lahr	217-348-0521
Clay		Mr. Bill Jay Bruce	618-662-4406
•	Clinton County Health Department	Mr. Mike McMillan	618-594-2723
	Coles County Regional Planning and Devel. Commission	Mr. Jeff Lahr	217-348-0521
	Cook County Department of Environmental Control	Mr. Dionisio Evangelista	312-603-8200
	Chicago Department of Environment	Mr. Brian Loll	312-744-5721
	Solid Waste Agency of Northern Cook County	Mr. Brooke Beal	847-296-9205
	South Suburban Mayors and Managers Association	Ms. Karen Hoffschmidt	708-206-1155
	West Cook County Solid Waste Agency	Mr. Allen Bonini	708-450-0100 Ext. 241
Crawford	Ambraw Valley Solid Waste Management Agency	Mr. Richard Ralston	618-544-7045
Cumberland	Coles County Regional Planning and Devel. Commission	Mr. Jeff Lahr	217-348-0521
DeKalb	DeKalb County Health Department	Mr. Peter Adrian	815-748-2451
DeWitt	DeWitt County State's Attorney's Office	Mr. William Gregory	217-935-8391
Douglas	Douglas County Board	Mr. Merle Greger	217-832-8273
DuPage	DuPage County Solid Waste Department	Ms. Teresa Roberts	630-682-7373
Edgar	Coles County Regional Planning and Devel. Commission	Mr. Jeff Lahr	217-348-0521
Edwards	Edwards County	Ms. Becky Alka	618-445-2818
Effingham	Effingham County Health Department	Ms. Donna Overbeck	217-342-9237
	Fayette County Health Department	Mr. David Hall	618-283-1044
Ford	Ford County Board	Mr. Bob Lindgren	217-386-2442
Franklin	Franklin County	Mr. Keith Ward	618-439-4038
Fulton	Fulton County Health Department	Ms. Rita Wilkinson	309-647-1134 Ext. 246
Gallatin	Egyptian Public & Mental Health Department	Mr. Danny January	618-273-3326
Greene	,	Ms. Sue Ellen Houseman	217-942-3192
Grundy	Grundy County Office of Solid Waste Management	Ms. Lorraine Morris	815-941-3214
Hamilton	Hamilton County Board	Mr. Robert Brockett	618-643-2721
	Hancock County Board	Mr. David Leffler	217-256-4648 or 847-3605
Hardin	Hardin County	Mr. Ronald Armstrong	618-287-2251
Henderson	Henderson County Solid Waste Planning Department	Mr. John Carrier	309-867-2780
Henry	Henry County Orbital Recycling Program	Mr. Steve Magerkurth	309-944-8881
Iroquois	Iroquois County Administrative Center	Mr. Brian Martell	815-683-2905
	Jackson County Health Department	Mr. Bart Hagston	618-684-3143 Ext. 136
Jasper	· · · · · · · · · · · · · · · · · · ·	Mr. Richard Patterson	618-783-2915
	Jefferson County Health Department	Ms. Randi Koester	618-244-7134
Jersey	Jersey County	Mr. Alley Ringhausen	618-498-5571 Ext. 146
	JoDaviess/Carroll County Solid Waste Agency	Mr. Paul Hartman	815-273-2251
Johnson	Johnson County Commissioners	Mr. Max Ray	618-658-9691
Kane	Kane County Environmental Management Dept.	Mr. Gary Mielke	630-208-3841
Kankakee	Kankakee County	Mr. Efraim Gil	815-937-2940
Kendall	•	Mr. Marlin Hartman	815-467-9201
Knox	Knox County Landfill Department	Mr. Larry Larson	309-341-0901
Lake	Solid Waste Agency of Lake County	Mr. Mark Loughmiller	847-336-9340 Ext. 3

	Appendix K: Contact List For	Solid Waste Planr	ning and Recycling
County	Organization	Contact	Phone
LaSalle	LaSalle Co. Dept. of Environmental Services & Land Use	Mr. Michael E. Harsted	815-434-8666
Lawrence	Ambraw Valley Solid Waste Management	Mr. Richard Ralston	618-544-7045
Lee	Lee County	Mr. Walter Willis	815-284-1164
Livingston	Livingston County Zoning Department	Mr. Chuck Schopp	815-844-7741
Logan	Logan County Joint Solid Waste Agency	Mr. Kenneth Schwab	217-732-9636
Macon	Macon County Solid Waste Management Department	Ms. Sherri Ludlum	217-425-4505
Macoupin	Macoupin County	Mr. Richard Lounsbury	217-854-3717
Madison	Madison County Environmental Department	Ms. Denise McClearey	618-692-6200 Ext. 4666
Marion	Marion County Clerk's Office	Mr. Cliff Neudecker	618-548-3868
Marshall	Three County Recycling Program	Ms. Cyndie Phillippe	309-364-3133
Mason	Two Rivers Regional Council of Public Officials	Dr. Sam Baner	217-224-8171 Ext. 313
Massac	Massac County Commissioners	Mr. Dale Obermark	618-524-5213
McDonough	Western Illinois Regional Council	Mr. Chad Braatz	309-837-3941
McHenry	McHenry County Department of Planning and Development	Ms. Leonore Buckley	815-334-4560
McLean	Ecology Action Center	Ms. Michelle Covi	309-454-3169
Menard	Menard County Health Department	Mr. Dean Heyen	217-632-3196
Mercer	Western Illinois Regional Council	Mr. Chad Braatz	309-837-3941
Monroe	Monroe-Randolph Bi-County Health Department	Mr. John Wagner	618-939-3871
Montgomery	Montgomery Co. Economic Development Department	Mr. Don Gregg	217-532-9577
Morgan	Morgan County Commissioners	Mr. Virgil Smith	217-245-4619
Moultrie	Coles County Regional Planning and Devel. Commission	Mr. Jeff Lahr	217-348-0521
Ogle	Ogle County Solid Waste Management Department	Mr. Steve Rypkema	815-732-4020
Peoria	Peoria County	Mr. John Dougherty	309-672-6932
Perry	Perry County Health Department	Mr. Kevin Baity	618-357-5371 Ext. 124
Piatt	Piatt County Board	Mr. Robert H. Scheffer	217-762-7009
Pike	Two Rivers Regional Council of Public Officials	Dr. Sam Baner	217-224-8171 Ext. 313
Pope	Pope County Commissioners	Ms. Kelly King	618-683-8101
Pulaski	Pulaski County Commissioners	Mr. Jerry P. Thurston	618-748-9360
Putnam	Three County Recycling Program	Ms.Cyndie Phillippe	309-364-3133
Randolph	Monroe-Randolph Bi-County Health Department	Mr. Mike Springston	618-443-4127
Richland	Ambraw Valley Solid Waste Management	Mr. Richard Ralston	618-544-7045
Rock Island	Rock Island County Waste Management Agency	Ms. Gena McCullough	309-788-8925
Saline	Egyptian Public & Mental Health Department	Mr. Danny January	618-273-3326
Sangamon	Sangamon County Department of Public Health	Ms. Susan Bond	217-535-3100
Schuyler	Two Rivers Regional Council of Public Officials	Dr. Sam Baner	217-224-8171 Ext. 313
Scott	Two Rivers Regional Council of Public Officials	Dr. Sam Baner	217-224-8171 Ext. 313
Shelby	Coles County Regional Planning and Devel.Commission	Mr. Jeff Lahr	217-348-0521
St. Clair	St. Clair County Health Department	Ms. Barb Hohlt	618-233-7769
Stark	Three County Recycling Program	Ms. Cyndie Phillippe	309-364-3133
Stephenson	Stephenson County Highway Department	Mr. Chris Isbell	815-235-7497
Tazewell	Tazewell County Health Department	Mr. Ray Corey	309-925-5511
Union	Union County Commissioners	Mr. Lee Roy Rendleman	618-833-5711
Vermilion	Vermilion County Health Department	Ms. Lynn Wolgamot	217-431-2662 Ext. 249
Wabash	Wabash County Health Department	Mr. Mike Henry	618-263-3873
Warren	Western Illinois Regional Council	Mr. Chad Braatz	309-837-3941
Washington	Washington County Board	Mr. Larry Unberfehrt	618-493-7346
Wayne	Wayne County Health Dept.	Mr. Clark Griffith	618-842-4571
White	Egyptian Public & Mental Health Department	Mr. Danny January	618-273-3326
Whiteside	Whiteside County Public Works Department	Mr. Ed Powers	815-772-7651
Will	Will County Land Use Dept., Waste Services Division	Mr. Larry Newton	815-727-8834
Williamson	Williamson County Commissioners	Mr. Rex Piper	618-993-1301 Ext. 135
Winnebago	Winnebago County Administration Building	Mr. Steve Chapman	815-987-2590 or 987-3068
Woodford	Association for Developmentally Disabled in Woodford Co.	Mr. Robert Harbin, Jr.	309-467-3015

Adoption Dates
And Updates for
Solid Waste
Management Plans
Alphabetic by County

Appendix L:	: Adoption Dates and Updates for Soli	d Waste I	Managem	ent Plans	
		Origi	nal Plan	Update	
County	Organization	Adopted	Readopted	Completed	Due Date
Adams	Adams County Health Department	1-13-93	8-10-93		8-10-98
Alexander	•	4-20-94	9-20-94		9-20-99
Bond	,	2-7-95	1-2-96		1-2-01
Boone	,	2-23-95			2-23-00
Brown	O	2-14-95	9-11-95		9-11-00
Bureau	Bureau County	6-13-95			6-13-00
Calhoun	•	6-6-96			6-6-01
Carroll	JoDaviess/Carroll CountySolid Waste Agency	2-16-95			2-16-00
Cass	Two Rivers Regional Council of Public Officials	2-27-95	9-11-95		9-11-00
Champaign	Champaign County Administrator's Office	2-19-91		11-19-96	11-19-01
Christian	,	7-12-94	10-11-94		10-11-99
Clark	, ,	7-12-96			7-12-01
Clay	•	7-9-96	4.5.00		7-9-01
Clinton	Clinton County Health Department	3-20-95	1-15-96		1-15-01
Coles	Coles County Regional Planning & Devel. Commission	7-9-96			7-9-01
Cook	, I	5-7-95		40.4.07	5-7-01
	Chicago Department of Environment	3-25-92		12-1-97	12-1-02
	Solid Waste Agency of Northern Cook County	4-10-91			NA
	South Suburban Mayors and Managers Association	5-2-91	0.47.00		NA
Crowford	West Cook County Solid Waste Agency	6-18-92	9-17-92		NA
Crawford	Ambraw Valley Solid Waste Management Agency	1-13-95	10-13-95		10-13-00
Cumberland	Coles County Regional Planning & Devel. Commission	7-9-96			7-9-01
DeKalb DeWitt	DeKalb County Health Department	4-15-95	9-14-95		4-15-00
	DeWitt County State's Attorney's Office	1-12-95 1-17-95	9-14-95		9-14-00 9-20-00
Douglas	Douglas County Board		9-20-95	11 12 06	11-12-01
DuPage Edgar	DuPage County Solid Waste Department Coles County Regional Planning & Devel. Commission	2-26-91 7-17-96		11-12-96	7-17-01
Edwards	Edwards County	6-3-96			6-3-01
Effingham	Effingham County Health Department	12-19-94			12-19-99
Fayette	Fayette County Health Department	12-13-34			12-13-99
Ford	·	1-17-95	9-12-95		9-12-00
Franklin	Franklin County	8-20-96	3 12 33		8-20-01
Fulton	·	7-9-96			7-9-01
Gallatin	· · · · · · · · · · · · · · · · · · ·	7-13-95			7-13-00
Greene		6-12-96			6-12-01
Grundy	•	11-10-92	6-15-93	6-9-98	6-9-03
Hamilton		an adopted			
	Hancock County Board	7-17-91			7-17-96
Hardin	·	4-20-94	9-6-94		9-6-99
	Henderson County Solid Waste Planning Department	9-13-94			9-13-99
Henry		10-13-92		10-13-97	10-13-02
Iroquois	Iroquois County Administrative Center	12-10-91		4-8-97	4-8-02
Jackson	·	8-14-96			8-14-01
Jasper		12-14-94			12-14-99
Jefferson	· · · · · · · · · · · · · · · · · · ·	8-12-96			8-12-01
Jersey	·	6-11-96			6-11-01
JoDaviess	· · · · · · · · · · · · · · · · · · ·	2-14-95			2-14-00
Johnson	•	4-20-94	9-9-94		9-9-99
Kane	•	11-10-92		3-10-98	3-10-03
Kankakee	•	10-12-93	8-13-95		8-13-00
Kendall	•	5-16-95			5-16-00
Knox	Knox County Landfill Department	6-19-96			6-19-01
Lake	Solid Waste Agency of Lake County	9-12-89	9-1-91	9-13-94	9-13-99

App	pendix L: Adoption Dates and Update	s for Solid	Waste M	lanageme	ent Plans
County	Organization	<u>Origi</u> Adopted	nal Plan Readopted	<u>Update</u> Completed	d Plan Due Date
LaSalle	LaSalle County Dept. of Env. Services & Land Use	11-7-91		11-7-96	11-7-01
Lawrence	Ambraw Valley Solid Waste Management	1-11-95	10-11-95		10-11-00
Lee	Lee County	8-18-93	9-18-93	10-20-98	10-20-03
Livingston	Livingston County Zoning Department	11-8-94			11-8-99
Logan	Logan County Joint Solid Waste Agency	1-17-95	9-19-95		9-19-00
Macon	Macon County Solid Waste Management Department	2-13-91		4-11-96	4-11-01
Macoupin	Macoupin County	6-10-96			6-10-01
Madison	Madison County Environmental Department	6-20-90	4-29-91	4-29-96	4-29-01
Marion	Marion County Clerk's Office	12-13-94			12-13-99
Marshall	Three County Recycling Program	6-8-95			6-8-00
Mason	Two Rivers Regional Council of Public Officials	2-14-95	10-10-95		10-10-00
Massac	Massac County Commissioners	4-20-94	9-6-94		9-6-99
McDonough	Western Illinois Regional Council	2-14-95			2-14-00
McHenry	McHenry County Department of Planning and Development	nent 8-20-91		11-21-97	11-21-02
McLean	Ecology Action Center	10-15-91	10-20-92	12-16-97	12-16-02
Menard	Menard County Health Department	2-28-95			2-28-00
Mercer	Western Illinois Regional Council	2-15-95			2-15-00
Monroe	Monroe-Randolph Bi-County Health Department	6-20-90	4-29-91	4-29-96	4-29-01
Montgomery	Montgomery Co. Economic Development Department	6-11-96			6-11-01
Morgan	Morgan County Commissioners	2-14-95	9-25-95		9-25-00
Moultrie	Coles County Regional Planning & Devel. Commission	7-9-96			7-9-01
Ogle	Ogle County Solid Waste Management Department	11-17-92	6-15-93	6-16-98	6-16-03
Peoria	Peoria County	5-13-91		4-9-96	4-9-01
Perry	Perry County Health Department	8-27-96			8-27-01
Piatt	Piatt County Board	1-17-95	9-19-95		9-19-00
Pike	Two Rivers Regional Council of Public Officials	2-17-95	9-26-95		9-26-00
Pope	Pope County Commissioners	4-20-94	9-6-94		9-6-99
Pulaski	Pulaski County Commissioners	4-20-94	9-6-94		9-6-99
Putnam	Three County Recycling Program	6-12-95			6-12-00
Randolph	Monroe-Randolph Bi-County Health Department	2-27-95	1-16-96		1-16-01
Richland	Ambraw Valley Solid Waste Management	1-10-95	10-10-95		10-10-00
Rock Island	Rock Island County Waste Management Agency	2-20-91		1-23-96	1-23-01
Saline	371	7-20-95			7-20-00
Sangamon	, ,	2-5-91	7-9-91	8-13-96	8-13-01
Schuyler	Two Rivers Regional Council of Public Officials	2-13-95	9-11-95		9-11-00
Scott	<u> </u>	2-6-95	9-18-95		9-18-00
Shelby		7-10-96			7-10-01
	Three County Recycling Program	6-13-95			6-13-00
	St. Clair County Health Department	6-20-90	4-29-91	4-29-96	4-29-01
Stephenson		11-9-94			11-9-99
Tazewell	Tazewell County Health Department	3-27-91	8-28-91	8-28-96	8-28-01
Union	•	4-20-94	9-7-94		9-7-99
	Vermilion County Health Department	11-15-94			11-15-99
Wabash	'	6-3-96			6-3-01
Warren	Ç	3-6-95			3-6-00
Washington	Washington County Board	3-14-95	3-5-96		3-5-01
Wayne	Wayne County Health Dept	6-13-96			6-13-01
White	Egyptian Public & Mental Health Department	7-19-95			7-19-00
Whiteside	Whiteside County Public Works Department	9-18-91		11-19-96	11-19-01
Will	Will County Land Use Dept., Waste Services Division	1-17-91		1-17-96	1-17-01
Williamson	Williamson County Commissioners	8-29-96			8-29-01
Winnebago	Winnebago County Administration Building	2-28-91		2-22-96	2-22-01
Woodford	Association for Developmentally Disabled in Woodford Co.	7-12-94	11-14-95		11-14-00

Municipal Waste Generation and Recycling Alphabetic by County

Appendix M:	Municipal	Waste Ger	eration a	nd Recv	cling			
Appendix IVI.	Mariicipai	vvasic oci			Cillig	Week	a Danielad	
County	County Seat	Pop. 7-1-98	Latest Data	Generated Tons	PCD	Latest Data	<u>e Recycled</u> Tons	Percent
Adams	Quincy	67,851	1990	69,573	6	1997	18,274	26
Alexander	Cairo	10,585	1994	10,585	5.8	1994	463	4
Bond	Greenville	17,070	1990	6,577	2.4	1998	1,289	20
Boone	Belvidere	37,922	1991	23,248	4.2	1992	5,207	22
Brown ¹	Mt. Sterling	6,345	1994	2,965	2.7	1994	90	3
Bureau	Princeton	35,606	1997	22,228	3.4	1998	4,587	21
Calhoun	Hardin	4,960	1997	2,879	3.4	1996	36	1
Carroll ¹		,						•
	Mount Carroll	16,941	1996	10,231	3.3	1998	2,194	21
Cass	Virginia	13,223	1993	7,245	3	1993	117	2
Champaign	Urbana	168,473	1995	194,569	6.3	1995	43,948	23
Christian	Taylorville	34,608	1998	30,360	4.8	1998	9,399	24
Clark	Marshall	17,572	1994	19,121	6.5	1992	1,544	8
Clay	Louisville	14,450	1994	12,778	4.7	1994	2,989	23
Clinton	Carlyle	34,777	1998	17,215	2.7	1998	3,000	18
Coles	Charleston	51,312	1994	68,300	7.2	1992	5,010	7
Cook (subtotal)	Chicago	5,080,339		6,323,991			1,745,370	
(Chicago) ^{1&2}		2,692,071	1996	3,720,819	8.2	1996	1,060,206	29
(SSMMA)		537,215	1997	281,809	1.9	1997	59,313	21
(SWANCC)		714,053	1998	1,038,607	8	1998	289,273	28
(WCCSWA) 1		517,000	1995	603,856	6.4	1998	161,178	27
Cook	Chicago	620,000	1997	678,900	6	1998	175,400	26
Crawford	Robinson	19,464	1998	16,340	4.6	1998	2,895	18
Cumberland	Toledo	11,172	1994	12,860	6.4	1992	1,035	8
DeKalb	Sycamore	84,169	1998	88,882	5.8	1998	43,894	49
DeWitt	Clinton	16,781	1992	10,148	3.4	1992	742	7
Douglas	Tuscola	19,782	1996	12,964	3.6	1996	880	7
DuPage	Wheaton	870,378	1996	926,895	5.8	1996	238,214	26
Edgar	Paris	19,905	1994	22,339	6.2	1992	1,091	5
Edwards	Albion	6,950	1998	5,819	4.6	1998	1,260	21
Effingham	Effingham	33,280	1995	17,288	3	1995	4,925	29
Fayette	Vandalia	21,604	1994	19,657	5.1	1994	4,158	21
Ford	Paxton	14,049	1997	7,948	3.1	1997	468	6
Franklin ¹	Benton	40,679	1998	35,739	4.8	1998	4,063	11
Fulton	Lewistown	38,405	1992	36,607	5.3	1992	1,358	4
Gallatin	Shawneetown	6,909	1998	3,783	3	1998	3	1
Greene	Carrollton	15,639	1996	11,572	4.1	1996	634	6
Grundy ¹						1997	13,462	
Hamilton	Morris McLeansboro	36,253	1997 N/A	42,570	6.5			32
		8,621	N/A 1988	N/A	N/A	N/A	N/A	N/A
Hancock	Carthage	21,146		15,602	4	1988	280	2
Hardin 1&2	Elizabethtown	5,189	1994	5,487	5.8	1994	226	4
Henderson 182	Oquawka	8,637	1998	7,911	5	1998	2,009	25
Henry ^{1&2}	Cambridge	51,453	1996	33,000	3.5	1998	2,522	8
Iroquois	Watseka	30,787	1996	28,599	5	1997	3,669	13
Jackson ^{1&2}	Murphysboro	61,154	1998	60,642	5.4	1998	10,029	17
Jasper	Newton	10,609	1997	3,485	1.8	1998	164	5
Jefferson	Mt. Vernon	38,966	1995	41,465	5.8	1995	3,380	8
Jersey	Jerseyville	19,355	1996	19,355	5	1996	1,009	5
JoDaviess ¹	Galena	21,678	1998	12,697	3.2	1998	1,425	11
Johnson	Vienna	13,074	1994	13,153	5.8	1994	484	4
Kane ^{1&2}	Geneva	380,801	1998	582,960	6.9	1998	243,582	42
Kankakee	Kankakee	102,107	1998	126,715	6.8	1998	34,377	24
Kendall ¹								
Kendali 1&2	Yorkville	49,856	1997	49,284	5.7	1997	10,842	22
Knox ^{1&2}	Galesburg	55,559	1998	50,225	5	1998	9,632	19
Lake	Waukegan	605,116	1998	824,940	7.5	1998	336,834	41
LaSalle	Ottawa	110,000	1998	121,654	6.1	1998	30,207	25
Lawrence	Lawrenceville	15,622	1998	13,114	4.6	1998	1,698	13

		Apper	IUIX IVI. I	Municipal	vvaste	General		Recyc
				ste Generated			te Recycled	
County	County Seat	Pop. 7-1-98	Latest Da		PCD	Latest Data	Tons	Percen
Lee	Dixon	35,777	1996	32,491	5	1996	8,029	25
Livingston	Pontiac	40,316	1992	45,616	6.4	1997	6,800	15
Logan 1&2	Lincoln	31,317	1998	22,998	4	1998	4,140	18
Macon	Decatur	114,265	1991	123,790	5.7	1998	46,578	38
Macoupin	Carlinville	49,214	1993	18,307	2.1	1993	1,338	7
Madison ¹	Edwardsville	258,641	1998	290,967	6.2	1998	79,289	30
Marion	Salem	42,035	1996	41,561	4.5	1996	5,282	15
Marshall ¹	Lacon	12,858	1996	9,337	4	1998	986	11
Mason ¹	Havana	16,885	1994	9,193	3	1994	242	3
Massac	Metropolis	15,420	1994	15,428	5.8	1994	642	4
McDonough ¹	Macomb	34,086	1998	11,316	2.5	1998	2,783	25
McHenry ¹	Woodstock	236,952	1996	245,485	5.8	1996	60,226	25
McLean	Bloomington	140,797	1998	204,070	7.9	1998	73,371	36
Menard	Petersburg	12,345	1992	6,485	3.2	1992	103	2
Mercer 1	Aledo	17.444	1998	4,137	1.3	1998	380	9
Monroe	Waterloo	25,931	1998	14,670	3.1	1998	1,365	10
Montgomery	Hillsboro	30,992	1997	17,436	3.1	1998	2,977	17
Morgan	Jacksonville	36,056	1998	28,295	4.3	1998	6,547	23
Moultrie	Sullivan	14,433	1994	16,526	6.4	1992	1,351	8
Ogle	Oregon	50,511	1998	38,717	4.2	1998	7,651	20
Peoria ²	Peoria	182,827	1998	315,530	9.4	1998	157,105	50
Perry	Pinckneyville	21,368	1995	16,430	4.2	1995	1,847	11
Piatt	Monticello	16,498	1992	8,595	3	1992	397	5
Pike ¹	Pittsfield	17,287	1994	9,709	3.1	1994	293	3
Pope	Golconda	4,681	1994	6,826	5.8	1994	191	4
Pulaski	Mound City	7,209	1994	7,492	5.8	1994	328	4
Putnam ¹	Hennepin	5,854	1996	4,070	3.9	1998	400	11
Randolph	Chester	34,082	1998	26,236	4.2	1998	940	4
Richland	Olney	16,843	1994	14,111	4.6	1998	1,793	13
Rock Island ¹	Rock Island	148,277	1996	239,392	8.8	1998	73,653	31
Saline	Harrisburg	26,551	1998	14,536	3	1998	2,441	17
Sangamon 1	Springfield	191,597	1998	116,047	3.3	1998	55,193	32
Schuyler ¹	Rushville	7,625	1994	4,217	3.1	1994	112	3
Scott ¹								_
Scott	Winchester Shelbyville	5,591 22,593	1994 1994	3,192 25,557	3.1 6.2	1993 1992	85 2.150	3 9
St. Clair	Belleville	262,852	1994	25,557 143,431	3	1992	2,159 86,612	58
St. Clair Stark ¹	Toulon						164	
		6,344	1996	3,502	3	1998		5
Stephenson ¹	Freeport	48,052	1997	29,104	3.3	1997	1,083	4
Tazewell	Pekin	128,521	1995	148,936	6.4	1998	35,931	24
Union Vermilion	Jonesboro	18,037	1994	18,182 87,705	5.8 5.6	1994	766 14 385	4
vermillon Wabash	Danville Mt. Carroll	85,097 12,731	1997 1995	87,795 14,518	6.1	1998 1995	14,385 2,955	16 20
Warren 1								
	Monmouth	18,777	1998	37,495	10.9	1998	21,408	57 1
Washington	Nashville Fairfield	15,325 17,241	1990 1998	6,944 12,271	2.5 3.9	1990 1998	60 1,020	1 8
Wayne White	Carmi	16,522	1998	9,950	3.9	1998	1,020	2
Whiteside ² Will	Morrison	60,186	1998	54,077	4.9 5.2	1998	13,357	25 16
Williamson	Joliet Marion	459,189 61,163	1998 1995	435,438 47,595	5.2 4.4	1998 1995	70,665 4,965	16 9
Winnebago	Rockford	270,300	1995	314,700	6.4	1995	68,900	22
Woodford	Eureka	34,776	1998	38,841	6.1	1998	996	3
Totals	Luiekd	11,917,454	1990	13,515,108	6.6		3,785,395	28°

¹ Has residential recycling ordinance (28). ² Has commercial recycling ordinance (9). ³ Statewide weighted average.

REPORT DOCUMENTATION PAGE	1. REPORT NO. IEPA/BOL/99-015	2.	3. Recipient's Accession No.
4. Title and Subtitle Nonhazardous Solid Waste	5. Report Date November 1999		
	6.		
7. Author(s)	8. Performing Organization Rept. No.		
Ellen Gambach, Solid Waste Ma			
9. Performing Organization Name and Add	10. Project/Task/Work Unit No. IEPA/BOL/99-015		
Illinois Environmental Protectio Bureau of Land	11. Contract (C) or Grant (G) No.		
1021 North Grand Ave. East, B Springfield, Illinois 62794-927	(C)		
			(G)
12. Sponsoring Organization name and Add Illinois Environmental Protectio	13. Type of Report & Period Covered Annual: 1998		
Bureau of Land 1021 North Grand Ave. East, B			14.
Springfield, Illinois 62794-927	6		

15. Supplementary Notes

16. Abstract (Limit 200 words)

This 12th annual report on municipal solid waste disposal and remaining landfill capacity is arranged by Illinois EPA administrative regions. Featured are specification pages describing the chief characteristics of 68 municipal solid waste landfills; their status (active, inactive, closed, under development); locations and hours of operation; tipping fees; quantities of wastes received in 1996, 1997 and 1998; remaining capacities on Jan. 1, 1998, and Jan. 1, 1999; solid waste management fees paid in 1998; names, addresses and phone numbers of landfill owners and operators. Quantities reported by landfills are given in gate cubic yards; as a convenience to the reader, those volumes are divided by 3.3 to provide rough equivalents in tons. The report also includes scaled-down specifications for 79 municipal solid waste transfer stations and 53 compost facilities.

During 1998, 58 landfills reported receiving 44.8 million gate cubic yards of waste. This volume was 4.4 million gate cubic yards more than the total received during 1997, a 10 percent increase. As of Jan. 1, 1999, 56 landfills reported remaining capacities totaling 749.3 million gate cubic yards, or 126.3 million gate cubic yards more than on Jan. 1, 1998, an increase of 20 percent. Dividing wastes disposed during 1998 by capacity remaining on Jan. 1, 1999, suggests a landfill life expectancy in Illinois of 17 years, at current (1998) disposal rates, barring capacity adjustments, until capacity is depleted.

- 17. Document Analysis a. Descriptors municipal solid waste solid waste landfills solid waste transfer stations landscape waste compost facilities
 - b. Identifiers/Open-Ended Terms

Illinois

c. COSATI Field/Group

18. Availability Statement Available from Illinois EPA or from NTIS	19. Security Class (This Report) Unclassified	21. No. of Pages 330	
Available from fillinois EFA of from N115	20. Security Class (This Page) Unclassified	22. Price Free	

Thomas V. Skinner, Direct or

1021 North Grand Avenue East Springfield, Illinois 62794-9276

The Solid Waste Section, Bureau of Land is updating our mailing list for the
Nonhazardous Solid Waste Management & Landfill Capacity in Illinois annual report.
If you wish to receive future publications, please complete the information below. Fold
and tape the mailer, and affix postage to the outside, or E-mail EPA4283@epa.state.il.us.
Fold Here
Please Print or Type
Name:
Title:
Company:
Address:
City, State, ZIP:
Phone: Fax:
E-mail:

Printed by Authority of the State of Illinois Oct-99 29788 1,250